	Belmont County	ROAD PETITION , Ohio	
roposed Vac Public Ro	improvement hereinafter described, respectfully ation of A Portion of bad on the line hereinafter described, and make a	ers of said County residing in the residing in the vicinity represent that the public convenience and welfare requ Elk Street in Pultney Twp Sec 27-2-2 Cab B Sld 104 application to you institute and order proper proceeding	ire the
The	such road, the same not being a road on the S following is the general route and termini of said eginning at	tate Highway System.	
Beginnin	-	going 88ft in a North Eastern direction to the northeast of the width of 40ft.	corner
Date	d this 1st day of	March A. D. 2019	
	PETITIONERS' NAMES	TAXING DISTRICT OF COUNTY IN WHICH PETITIONER OWN REAL ESTATE	
1	Dennis J Bettrondo	57299 New Cut Rd Shadyside OH 43947	
2	Susan Wallace	57118 High Ridge Rd Bellaire OH 43906	
~	Lynn Marling	4523 Noble St	
3	Lynn Maring		
3	Jack Sechrest	Bellaire OH 43906 57256 Spring Hill Rd	
4	Jack Sechrest	Bellaire OH 4390657256 Spring Hill RdBellaire OH 4390651 E 34th St	
4	Jack Sechrest Carolyn Gaughan	Bellaire OH 43906 57256 Spring Hill Rd Bellaire OH 43906	
4 5 6	Jack Sechrest Carolyn Gaughan Heather Gaughan	Bellaire OH 43906 57256 Spring Hill Rd Bellaire OH 43906 51 E 34th St Shadyside OH 43947	
4	Jack Sechrest Carolyn Gaughan Heather Gaughan Jack Sechrest Sr.	Bellaire OH 4390657256 Spring Hill RdBellaire OH 4390651 E 34th StShadyside OH 4394758201 E 34th StShadyside, OH 43947253 Wagner AveBellarie OH 43906	
4 5 6	Jack Sechrest Carolyn Gaughan Heather Gaughan	Bellaire OH 4390657256 Spring Hill RdBellaire OH 4390651 E 34th StShadyside OH 4394758201 E 34th StShadyside, OH 43947253 Wagner AveBellarie OH 43906125 2nd AveBellaire OH 43906	
4 5 6 7	Jack Sechrest Carolyn Gaughan Heather Gaughan Jack Sechrest Sr.	Bellaire OH 4390657256 Spring Hill RdBellaire OH 4390651 E 34th StShadyside OH 4394758201 E 34th StShadyside, OH 43947253 Wagner AveBellarie OH 43906125 2nd Ave	
4 5 6 7 8	Jack Sechrest Carolyn Gaughan Heather Gaughan Jack Sechrest Sr. Keith Liberatore	Bellaire OH 4390657256 Spring Hill RdBellaire OH 4390651 E 34th StShadyside OH 4394758201 E 34th StShadyside, OH 43947253 Wagner AveBellarie OH 43906125 2nd AveBellaire OH 439063302 Central AveShadysideOH 4394765339 Redwood Lane	
4 5 6 7 8 9	Jack Sechrest Carolyn Gaughan Heather Gaughan Jack Sechrest Sr. Keith Liberatore Douglas A Palmer	Bellaire OH 4390657256 Spring Hill RdBellaire OH 4390651 E 34th StShadyside OH 4394758201 E 34th StShadyside, OH 43947253 Wagner AveBellarie OH 43906125 2nd AveBellaire OH 439063302 Central AveShadysideOH 4394765339 Redwood LaneBellarie OH 4390662660 Chestnut RD	
4 5 6 7 8 9 10	Jack Sechrest Carolyn Gaughan Heather Gaughan Jack Sechrest Sr. Keith Liberatore Douglas A Palmer James C Cachran Jr.	Bellaire OH 4390657256 Spring Hill RdBellaire OH 4390651 E 34th StShadyside OH 4394758201 E 34th StShadyside, OH 43947253 Wagner AveBellarie OH 43906125 2nd AveBellaire OH 439063302 Central AveShadysideOH 4394765339 Redwood LaneBellarie OH 43906	
4 5 6 7 8 9 10 11	Jack Sechrest Carolyn Gaughan Heather Gaughan Jack Sechrest Sr. Keith Liberatore Douglas A Palmer James C Cachran Jr.	Bellaire OH 4390657256 Spring Hill RdBellaire OH 4390651 E 34th StShadyside OH 4394758201 E 34th StShadyside, OH 43947253 Wagner AveBellarie OH 43906125 2nd AveBellaire OH 439063302 Central AveShadysideOH 4394765339 Redwood LaneBellarie OH 4390662660 Chestnut RD	

	15	
	16	
	17	
	18	
	19	
	20	
<u>+</u>		

RES	NC	DTICE THEREOF C	ON PUBLIC RO	DAD PETITION	
		RD	. Imp 1174	_	
	E MATER OF THE a Portion of Elk S	Street	O	ffice of County Com	nmissioners
	ec 27-2-2 CAB B S Public Road	SLD 104		Belmont County	ı, Ohio
Petition for by	John Long	gwell			
	and others				
The Board of C	commissioner of		BELMONT		County, Ohio met
in	Regular	session on the	3rd	day of	Apr-19
at the office of		Commissioners	with	the following mem	•
					Meyer hemann
					Dutton
Mr.	Morrow	1 1 1 1 1 1 1 1 1	C 1 C 11 '	Resolution:	
improvement has A portion o	s been presented to of Elk St in Pultney ESOLVED, That th	ne 3rd	ers of the County Commissioner re a Public Road as day of	residing in the vi equested said Boa described thereir Apr-19	ard to Vacate
improvement has A portion of R at 12:00Pm nd go over the line RI at 9:30am and be it further RESOLVI or both such view	Petition signed by a s been presented to of Elk St in Pultney ESOLVED, That th o' clock be fixed ESOLVED , That th o'clock be fixed ESOLVED , That th o'clock be fixed	tleast twelve free holde o this Board of County 7 Twp 27-2-2 ne 3rd as the date when we w improvement; and be i ne 17th as the date for a final of this Board be and ablication once a week	ers of the County Commissioner re a Public Road as day of ill view the propo t further day of hearing thereof, She is here for two week cor	residing in the vi equested said Boa described therein <u>Apr-19</u> osed improvement <u>Apr-19</u> which hearing wi by directed to give usecutive weeks in	ard to <u>Vacate</u> h; thereof, be it t, on which we will meet Il be at the office of the E e notice of the time and h the Times
improvement has A portion of R at 12:00Pm nd go over the line RI at 9:30am and be it further RESOLVI or both such view Leader also state br	Petition signed by a s been presented to of Elk St in Pultney EESOLVED, That th o' clock be fixed e of said proposed ESOLVED , That th o'clock be fixed ED, That the Clerk y and hearing by pu a newsp iefly the character	tleast twelve free holde o this Board of County 7 Twp 27-2-2 ne <u>3rd</u> as the date when we w improvement; and be i ne <u>17th</u> as the date for a final of this Board be and ablication once a week paper publish and havi of said proposed impro	ers of the County Commissioner re a Public Road as day of ill view the propo t further day of hearing thereof, <u>She</u> is here for two week com ng general circul ovement.	residing in the vi equested said Boa described therein <u>Apr-19</u> osed improvement <u>Apr-19</u> which hearing wi by directed to give secutive weeks in ation in the Coun	ard to Vacate h; thereof, be it t, on which we will meet ll be at the office of the E e notice of the time and h the Times hty, which said notice sha
improvement has A portion of R at 12:00Pm nd go over the line Rl at 9:30am and be it further RESOLVI for both such view Leader also state br	Petition signed by a s been presented to of Elk St in Pultney ESOLVED, That the o' clock defixed e of said proposed ESOLVED, That the o'clock defixed ED, That the Clerk and hearing by pu a newsp iefly the character	tleast twelve free holde o this Board of County 7 Twp 27-2-2 ne <u>3rd</u> as the date when we w improvement; and be i ne <u>17th</u> as the date for a final of this Board be and ablication once a week paper publish and havi of said proposed impro	ers of the County Commissioner re a Public Road as day of ill view the propo t further day of hearing thereof, She is here for two week com ng general circul ovement.	residing in the vi equested said Boa described therein <u>Apr-19</u> osed improvement <u>Apr-19</u> which hearing wi by directed to give secutive weeks in ation in the Coun	ard to <u>Vacate</u> n; thereof, be it t, on which we will meet Il be at the office of the E e notice of the time and
improvement has A portion of R at 12:00Pm nd go over the line Rl at 9:30am and be it further RESOLVI for both such view Leader also state br Mr. Eche	Petition signed by a s been presented to of Elk St in Pultney ESOLVED, That the o' clock be fixed e of said proposed ESOLVED, That the o'clock be fixed ED, That the Clerk and hearing by pu a newsp iefly the character	tleast twelve free holde o this Board of County 7 Twp 27-2-2 ne <u>3rd</u> as the date when we w improvement; and be i ne <u>17th</u> as the date for a final of this Board be and ublication once a week paper publish and havi of said proposed impro-	ers of the County Commissioner re a Public Road as day of ill view the propo t further day of hearing thereof, She is here for two week com ng general circul ovement. e roll being called YET	residing in the vi equested said Boa described therein <u>Apr-19</u> osed improvement <u>Apr-19</u> which hearing wi by directed to give secutive weeks in ation in the Coun	ard to <u>Vacate</u> h; thereof, be it t, on which we will meet ll be at the office of the E e notice of the time and h the <u>Times</u> hty, which said notice sho bon the vote result as follo

ſ

Adopted the

20th

day of

.....

Jayne Long

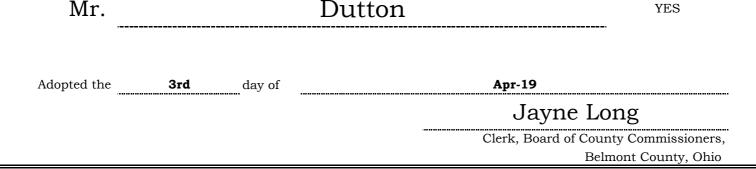
Mar-19

Clerk, Board of County Commissioners,

Belmont County, Ohio

		F	RD. Imp 1174		
					•
Vaca	IN THE MATER			Office of County Commissi	ioners
		2 CAB B SLD 104	-	Belmont County, Ohi	0
	Public Ro				-
	-		-		
	-		- J		
he Board	l of County Commi	ssioners of Belmont (County, Ohio, met ir	n Regualr	session
nt the	3rd day of	April	at the office of	Commissioner	S
				Mr. Meyer	
				Mr. Echemann	
				Mr. Dutton	
	Mr.	Meyer	moved t	he adoption of the following Res	olution:
	WHEREAS, on the	e 3rd day of	April	the time heretofore fi	xed for view of the
		Board of Country Co	ommissoner having j	urisdiction in said matter, went	upon the line of sa
	-	•		d termini thereof, and after full	-
-		-	taining thereof; ther		0
	ation of an the fact	to dara contaitiono por	0 ,		
			5 /		
		-	_	nt of sufficient public importanc	e to instruct the C
neer to n	RESOLVED, That nake an accurate su	we do find and consi urvey and plat of the	der said improvemen same, and furnish a	nt of sufficient public importanc n accurate and detail describtio	
neer to n	RESOLVED, That nake an accurate su	we do find and consi	der said improvemen same, and furnish a	nt of sufficient public importanc n accurate and detail describtio	
neer to m impro	RESOLVED, That nake an accurate su vement describing	we do find and consi urvey and plat of the the center line and r	der said improvemen same, and furnish a ight of way liners the	nt of sufficient public importanc n accurate and detail describtio ereof.	on of the proposed
neer to m impro	RESOLVED, That nake an accurate survement describing id County Engineer	we do find and consi urvey and plat of the the center line and r r shall also furnish an	der said improvemen same, and furnish a ight of way liners the n accurate and detai	nt of sufficient public importanc n accurate and detail describtio ereof. led description of each tract of l	on of the proposed and which he beliv
neer to m impro	RESOLVED, That nake an accurate survement describing id County Engineer	we do find and consi urvey and plat of the the center line and r r shall also furnish an	der said improvemen same, and furnish a ight of way liners the n accurate and detai	nt of sufficient public importanc n accurate and detail describtio ereof.	on of the proposed and which he beliv
neer to m impro	RESOLVED, That nake an accurate survement describing id County Engineer nessary to be taken i	we do find and consi urvey and plat of the the center line and r r shall also furnish an n the event the propose	der said improvemen same, and furnish a ight of way liners the n accurate and detai ed improvemnet be m	nt of sufficient public importanc n accurate and detail describtio ereof. led description of each tract of l	on of the proposed and which he beliv ch owner
neer to m impro will be	RESOLVED, That nake an accurate survement describing id County Engineer nessary to be taken i Said County Engir	we do find and consi urvey and plat of the the center line and r r shall also furnish an n the event the proposi- neer shall also, at the	der said improvemen same, and furnish a ight of way liners the n accurate and detai ed improvemnet be m	nt of sufficient public importanc n accurate and detail describtio ereof. led description of each tract of l ade, togather with the name of eac	on of the proposed and which he beliv th owner ini of each right of
neer to m impro will be nd at all	RESOLVED, That hake an accurate so wement describing id County Engineer nessary to be taken i Said County Engir angles between suc	we do find and consi urvey and plat of the the center line and r r shall also furnish an n the event the proposi- neer shall also, at the ch termini, and at su	der said improvemen same, and furnish a ight of way liners the n accurate and detai ed improvemnet be m time of making suct fficient other points	nt of sufficient public importance n accurate and detail describtion ereof. led description of each tract of 1 ade, togather with the name of each h survey, set stakes at the term	on of the proposed and which he beliv ch owner ini of each right of the bounds of the
neer to m impro will be nd at all proposed	RESOLVED, That nake an accurate survement describing id County Engineer nessary to be taken i Said County Engir angles between suc d improvement may	we do find and consi- urvey and plat of the the center line and r r shall also furnish an n the event the propose neer shall also, at the ch termini, and at sur y be dis cernible to pr	der said improvemen same, and furnish a ight of way liners the n accurate and detai ed improvemnet be m time of making such fficient other points roperty owners and o	nt of sufficient public importance n accurate and detail describtion ereof. led description of each tract of l ade, togather with the name of each h survey, set stakes at the term on the right of way lines so that other interested person; and be	on of the proposed and which he beliv th owner ini of each right of the bounds of the it further.
neer to m impro will be nd at all proposed	RESOLVED, That hake an accurate so wement describing id County Engineer nessary to be taken i Said County Engir angles between suc d improvement may	we do find and consi urvey and plat of the the center line and r r shall also furnish an n the event the proposi- neer shall also, at the ch termini, and at sur y be dis cernible to pro- e said County Engine	der said improvemen same, and furnish a ight of way liners the n accurate and detai ed improvemnet be m time of making suct fficient other points roperty owners and over be and he is here	nt of sufficient public importance n accurate and detail describtion ereof. led description of each tract of l ade, togather with the name of each h survey, set stakes at the term on the right of way lines so that other interested person; and be by directed to make a report in	on of the proposed and which he beliv th owner ini of each right of the bounds of the it further. writing to this Boar
neer to m impro will be nd at all proposed on or b	RESOLVED, That hake an accurate survement describing id County Engineer nessary to be taken i Said County Engir angles between sure d improvement may ESOLVED, That the before the <u>17th</u>	we do find and consi urvey and plat of the the center line and r r shall also furnish ar n the event the propose neer shall also, at the ch termini, and at sur y be dis cernible to pr e said County Engine day of	der said improvemen same, and furnish a ight of way liners the n accurate and detai ed improvemnet be m time of making suc fficient other points roperty owners and o er be and he is here April	nt of sufficient public importance n accurate and detail describtion ereof. led description of each tract of l ade, togather with the name of each h survey, set stakes at the term on the right of way lines so that other interested person; and be by directed to make a report in , the date fixed for the final hea	on of the proposed and which he beliv th owner ini of each right of the bounds of the it further. writing to this Boar ring, setting forth
neer to m impro will be nd at all proposed on or b is opinion	RESOLVED, That nake an accurate survement describing id County Engineer nessary to be taken i Said County Engir angles between suc d improvement may ESOLVED, That the pefore the <u>17th</u> n either for or again	we do find and consi urvey and plat of the the center line and r r shall also furnish an n the event the propose neer shall also, at the ch termini, and at sur y be dis cernible to pr e said County Engine day of nst said proposal imp	der said improvemen same, and furnish a ight of way liners the n accurate and detai ed improvemnet be m time of making such fficient other points roperty owners and over the be and he is here April provement, and the v	nt of sufficient public importance n accurate and detail describtion ereof. led description of each tract of 1 ade, togather with the name of each h survey, set stakes at the term on the right of way lines so that other interested person; and be by directed to make a report in , the date fixed for the final hea width to which said improvemen	on of the proposed and which he beliv th owner ini of each right of the bounds of the it further. writing to this Boar ring, setting forth t shall be opened,
meer to m impro will be and at all proposed on or b is opinion ich shall	RESOLVED, That hake an accurate so wement describing id County Engineer nessary to be taken i Said County Engir angles between suc d improvement may ESOLVED, That the before the <u>17th</u> h either for or again not be less than th	we do find and consi urvey and plat of the the center line and r r shall also furnish ar n the event the propose heer shall also, at the ch termini, and at sur y be dis cernible to pr e said County Engine day of nst said proposal imp irty feet; said report	der said improvemen same, and furnish a ight of way liners the n accurate and detai ed improvemnet be m time of making suct fficient other points roperty owners and o er be and he is here <u>April</u> provement, and the w shall be acompanied	nt of sufficient public importance n accurate and detail describtion ereof. led description of each tract of l ade, togather with the name of each h survey, set stakes at the term on the right of way lines so that other interested person; and be by directed to make a report in ,the date fixed for the final hea width to which said improvemen by said plat and detailed and a	on of the proposed and which he beliv th owner ini of each right of the bounds of the it further. writing to this Boan ring, setting forth t shall be opened,
neer to m impro will be nd at all proposed on or b is opinion ich shall	RESOLVED, That hake an accurate so wement describing id County Engineer nessary to be taken i Said County Engir angles between suc d improvement may ESOLVED, That the before the <u>17th</u> h either for or again not be less than th	we do find and consi urvey and plat of the the center line and r r shall also furnish an n the event the propose neer shall also, at the ch termini, and at sur y be dis cernible to pr e said County Engine day of nst said proposal imp	der said improvemen same, and furnish a ight of way liners the n accurate and detai ed improvemnet be m time of making suct fficient other points roperty owners and o er be and he is here <u>April</u> provement, and the w shall be acompanied	nt of sufficient public importance n accurate and detail describtion ereof. led description of each tract of l ade, togather with the name of each h survey, set stakes at the term on the right of way lines so that other interested person; and be by directed to make a report in ,the date fixed for the final hea width to which said improvemen by said plat and detailed and a	on of the proposed and which he beliv th owner ini of each right of the bounds of the it further. writing to this Boar ring, setting forth t shall be opened,
neer to m impro will be nd at all proposed on or b is opinion ich shall	RESOLVED, That hake an accurate so wement describing id County Engineer nessary to be taken i Said County Engir angles between suc d improvement may ESOLVED, That the before the <u>17th</u> h either for or again not be less than th	we do find and consi urvey and plat of the the center line and r r shall also furnish ar n the event the propose heer shall also, at the ch termini, and at sur y be dis cernible to pr e said County Engine day of nst said proposal imp irty feet; said report	der said improvemen same, and furnish a ight of way liners the n accurate and detai ed improvemnet be m time of making suct fficient other points roperty owners and o er be and he is here <u>April</u> provement, and the w shall be acompanied	nt of sufficient public importance n accurate and detail describtion ereof. led description of each tract of l ade, togather with the name of each h survey, set stakes at the term on the right of way lines so that other interested person; and be by directed to make a report in ,the date fixed for the final hea width to which said improvemen by said plat and detailed and a	on of the proposed and which he beliv th owner ini of each right of the bounds of the it further. writing to this Boar ring, setting forth t shall be opened,
neer to m impro will be nd at all proposed on or b is opinion ich shall	RESOLVED, That hake an accurate so wement describing id County Engineer nessary to be taken i Said County Engir angles between suc d improvement may ESOLVED, That the before the <u>17th</u> h either for or again not be less than th	we do find and consi urvey and plat of the the center line and r r shall also furnish ar n the event the propose heer shall also, at the ch termini, and at sur y be dis cernible to pr e said County Engine day of nst said proposal imp irty feet; said report	der said improvemen same, and furnish a ight of way liners the n accurate and detai ed improvemnet be m time of making suct fficient other points roperty owners and o er be and he is here <u>April</u> provement, and the w shall be acompanied	nt of sufficient public importance n accurate and detail describtion ereof. led description of each tract of l ade, togather with the name of each h survey, set stakes at the term on the right of way lines so that other interested person; and be by directed to make a report in ,the date fixed for the final hea width to which said improvemen by said plat and detailed and a	on of the proposed and which he beliv th owner ini of each right of the bounds of the it further. writing to this Boan ring, setting forth t shall be opened,
neer to m impro will be nd at all proposed on or b is opinion ich shall	RESOLVED, That hake an accurate so wement describing id County Engineer nessary to be taken i Said County Engir angles between suc d improvement may ESOLVED, That the before the <u>17th</u> h either for or again not be less than th	we do find and consi urvey and plat of the the center line and r r shall also furnish ar n the event the propose heer shall also, at the ch termini, and at sur y be dis cernible to pr e said County Engine day of nst said proposal imp irty feet; said report	der said improvemen same, and furnish a ight of way liners the n accurate and detai ed improvemnet be m time of making suct fficient other points roperty owners and o er be and he is here <u>April</u> provement, and the w shall be acompanied	nt of sufficient public importance n accurate and detail describtion ereof. led description of each tract of l ade, togather with the name of each h survey, set stakes at the term on the right of way lines so that other interested person; and be by directed to make a report in ,the date fixed for the final hea width to which said improvemen by said plat and detailed and a	on of the proposed and which he beliv th owner ini of each right of the bounds of the it further. writing to this Boan ring, setting forth t shall be opened,
neer to m impro will be nd at all proposed on or b is opinion ich shall	RESOLVED, That hake an accurate so wement describing id County Engineer nessary to be taken i Said County Engir angles between suc d improvement may ESOLVED, That the before the <u>17th</u> h either for or again not be less than th	we do find and consi urvey and plat of the the center line and r r shall also furnish ar n the event the propose heer shall also, at the ch termini, and at sur y be dis cernible to pr e said County Engine day of nst said proposal imp irty feet; said report	der said improvemen same, and furnish a ight of way liners the n accurate and detai ed improvemnet be m time of making suct fficient other points roperty owners and o er be and he is here <u>April</u> provement, and the w shall be acompanied	nt of sufficient public importance n accurate and detail describtion ereof. led description of each tract of l ade, togather with the name of each h survey, set stakes at the term on the right of way lines so that other interested person; and be by directed to make a report in ,the date fixed for the final hea width to which said improvemen by said plat and detailed and a	on of the proposed and which he beliv th owner ini of each right of the bounds of the it further. writing to this Boar ring, setting forth t shall be opened,
neer to m impro will be nd at all proposed on or b is opinion ich shall	RESOLVED, That hake an accurate so wement describing id County Engineer nessary to be taken i Said County Engir angles between suc d improvement may ESOLVED, That the before the <u>17th</u> h either for or again not be less than th	we do find and consi urvey and plat of the the center line and r r shall also furnish ar n the event the propose heer shall also, at the ch termini, and at sur y be dis cernible to pr e said County Engine day of nst said proposal imp irty feet; said report	der said improvemen same, and furnish a ight of way liners the n accurate and detai ed improvemnet be m time of making suct fficient other points roperty owners and o er be and he is here <u>April</u> provement, and the w shall be acompanied	nt of sufficient public importance n accurate and detail describtion ereof. led description of each tract of l ade, togather with the name of each h survey, set stakes at the term on the right of way lines so that other interested person; and be by directed to make a report in ,the date fixed for the final hea width to which said improvemen by said plat and detailed and a	on of the proposed and which he beliv th owner ini of each right of the bounds of the it further. writing to this Boar ring, setting forth t shall be opened,
neer to m impro will be nd at all proposed on or b is opinion ich shall	RESOLVED, That hake an accurate so wement describing id County Engineer nessary to be taken i Said County Engir angles between suc d improvement may ESOLVED, That the before the <u>17th</u> h either for or again not be less than th	we do find and consi urvey and plat of the the center line and r r shall also furnish ar n the event the propose heer shall also, at the ch termini, and at sur y be dis cernible to pr e said County Engine day of nst said proposal imp irty feet; said report	der said improvemen same, and furnish a ight of way liners the n accurate and detai ed improvemnet be m time of making suct fficient other points roperty owners and o er be and he is here <u>April</u> provement, and the w shall be acompanied	nt of sufficient public importance n accurate and detail describtion ereof. led description of each tract of l ade, togather with the name of each h survey, set stakes at the term on the right of way lines so that other interested person; and be by directed to make a report in ,the date fixed for the final hea width to which said improvemen by said plat and detailed and a	on of the proposed and which he beliv th owner ini of each right of the bounds of the it further. writing to this Boar ring, setting forth t shall be opened,
neer to m impro will be nd at all proposed on or b is opinion ich shall	RESOLVED, That hake an accurate survement describing id County Engineer nessary to be taken i Said County Engin angles between suc d improvement may ESOLVED, That the refore the <u>17th</u> n either for or again not be less than the ed with the County	we do find and consi urvey and plat of the the center line and r r shall also furnish an n the event the propose heer shall also, at the ch termini, and at sur y be dis cernible to pr e said County Engine day of nst said proposal imp irty feet; said report Commissioners, and	der said improvemen same, and furnish a ight of way liners the in accurate and detai ed improvemnet be m time of making suct fficient other points roperty owners and o er be and he is here <u>April</u> provement, and the v shall be acompanied this cause is contin	nt of sufficient public importance n accurate and detail describtion ereof. led description of each tract of l ade, togather with the name of each h survey, set stakes at the term on the right of way lines so that other interested person; and be by directed to make a report in ,the date fixed for the final hea width to which said improvemen by said plat and detailed and a	and which he beliv and which he beliv h owner ini of each right of the bounds of the it further. writing to this Boar ring, setting forth t shall be opened, ccurate description
neer to m impro will be nd at all proposed on or b is opinion ich shall and file	RESOLVED, That hake an accurate survement describing id County Engineer nessary to be taken i Said County Engin angles between suc d improvement may CSOLVED, That the before the <u>17th</u> in either for or again not be less than the ed with the County Echemann	we do find and consi urvey and plat of the the center line and r r shall also furnish an n the event the propose heer shall also, at the ch termini, and at sur y be dis cernible to pr e said County Engine day of nst said proposal imp irty feet; said report Commissioners, and	der said improvemen same, and furnish a ight of way liners the n accurate and detai ed improvemnet be m time of making such fficient other points roperty owners and of the be and he is here <u>April</u> provement, and the v shall be acompanied this cause is continued	nt of sufficient public importance n accurate and detail describtion ereof. led description of each tract of l ade, togather with the name of each h survey, set stakes at the term on the right of way lines so that other interested person; and be by directed to make a report in ,the date fixed for the final heak width to which said improvemen by said plat and detailed and a ued untill said date	and which he beliv and which he beliv h owner ini of each right of the bounds of the it further. writing to this Boar ring, setting forth t shall be opened, ccurate description
neer to m impro will be nd at all proposed on or b is opinion ich shall and file	RESOLVED, That hake an accurate survement describing id County Engineer nessary to be taken i Said County Engin angles between suc d improvement may ESOLVED, That the refore the <u>17th</u> n either for or again not be less than the ed with the County	we do find and consi urvey and plat of the the center line and r r shall also furnish an n the event the propose heer shall also, at the ch termini, and at sur y be dis cernible to pr e said County Engine day of nst said proposal imp irty feet; said report Commissioners, and	der said improvemen same, and furnish a ight of way liners the in accurate and detai ed improvemnet be m time of making suct fficient other points roperty owners and o er be and he is here <u>April</u> provement, and the v shall be acompanied this cause is contin	nt of sufficient public importance n accurate and detail describtion ereof. led description of each tract of l ade, togather with the name of each h survey, set stakes at the term on the right of way lines so that other interested person; and be by directed to make a report in ,the date fixed for the final heak width to which said improvemen by said plat and detailed and a ued untill said date	and which he beliv and which he beliv chowner ini of each right of the bounds of the it further. writing to this Boar ring, setting forth t shall be opened, ccurate description
neer to m impro will be nd at all proposed on or b is opinion ich shall and file	RESOLVED, That hake an accurate survement describing id County Engineer nessary to be taken i Said County Engin angles between suc d improvement may CSOLVED, That the before the <u>17th</u> in either for or again not be less than the ed with the County Echemann	we do find and consi urvey and plat of the the center line and r r shall also furnish an n the event the propose heer shall also, at the ch termini, and at sur- y be dis cernible to pre- e said County Engine day of	der said improvemen same, and furnish a ight of way liners the n accurate and detai ed improvemnet be m time of making such fficient other points roperty owners and of the be and he is here <u>April</u> provement, and the v shall be acompanied this cause is continued	nt of sufficient public importance n accurate and detail describtion ereof. led description of each tract of I ade, togather with the name of each h survey, set stakes at the term on the right of way lines so that other interested person; and be by directed to make a report in ,the date fixed for the final heak width to which said improvemen by said plat and detailed and a ued untill said date	and which he beliv and which he beliv chowner ini of each right of the bounds of the it further. writing to this Boar ring, setting forth t shall be opened, ccurate description

Г



REPORT OF COUNTY EN	GINEER	
ORDER TO COUNTY ENG	INEER	
RD. Imp 1174	_	
IN THE MATER OF THE Vacation of a Portion of Elk Street	County Engineer	's Office
Pultney Twp Sec 27-2-2 CAB B SLD 104 Public Road	Belmont Count	y, Ohio
To the Board of County Commissioner of Belmont County,	Ohio:	
The undersigned in tobedience to your order dated17thday ofApr-19to makeproposed to be improved, and respectfully submits the following	3rd April 2019 te an accurate survey and p g report:	proceeded on the lat of the Public Road
In the opinion of the undersigned the proposed improver	nent should Yes	be granted.
accurate survey and plat, and an accurate and detailed ounty Engineer believes will be necessary to be taken in the event to name of each owner, accompany this report and are made a part An accurate and detailed description of the proposed imp of way lines follows:	the proposed improvement l hereof.	be made, togather with the
"See Attached Pl	at"	
ne undersigned recommends the following changes in the proposed in the event the proposed improvement be granted, to-wit:	improvement which in his	udgement should be mad

Terry D. Lively, P.S., P.E.

County Engineer of Belmont County

RESOLUTIO			IMPROVEMENT	
	ORDERIN	IG RECORD, ETC	2.	
		RD. Imp 1174		
IN THE MATER OF Vacation of a Portion o			Office of County Commissione	ers
Pultney Twp Sec 27-2-2 C Public Road	AB B SLD 104		Belmont County, Ohio	
i ubile itolu		$\boldsymbol{\zeta}$		
		-		
		- J		
ne Board of County Commission nt the 17th day of	oners of Belmont Apr-19	County, Ohio, met in at the office of	Regualr Commissioners	session
			Mr. Meyer	
			Mr. Echemann	
			Mr. Dutton	
) <i>(</i>	W "			
Mr. WHEREAS This day	Meyer		adoption of the following Resolut report,survey,plat and detailed an	
			been read in open session, the Bo	
			d improvement for the public conv	-
_			posed improvement by interested	
_			estimony offered, and all the fact a	-
		aining to said matter; t	-	
		aming to bara matter, t		
RESOLVED, That said E	_	-	said improvement will serve the p	oublic
	Board of County C	-		oublic
onvenience and welfare; and b	Board of County C be it further	Commissioners do find		
onvenience and welfare; and b RESOLVED. That said in	Board of County C e it further nprovement as se	Commissioners do find	said improvement will serve the p	
onvenience and welfare; and b RESOLVED. That said in accurate description as filed by	Board of County C e it further nprovement as se y the	Commissioners do find et forth and defined in s	said improvement will serve the p said report,survey, plat and detail	ed and
onvenience and welfare; and b RESOLVED. That said in accurate description as filed by	Board of County C e it further nprovement as se y the	Commissioners do find et forth and defined in s	said improvement will serve the p said report,survey, plat and detail	
convenience and welfare; and b RESOLVED. That said in accurate description as filed by	Board of County C e it further nprovement as se y the	Commissioners do find et forth and defined in s	said improvement will serve the p said report,survey, plat and detail	ed and
onvenience and welfare; and b RESOLVED. That said in accurate description as filed by County Engineer be and the sam	Board of County C e it further nprovement as se y the	Commissioners do find et forth and defined in s	said improvement will serve the p said report,survey, plat and detail	ed and
onvenience and welfare; and b RESOLVED. That said in accurate description as filed by County Engineer be and the sam	Board of County C e it further nprovement as se y the	Commissioners do find et forth and defined in s	said improvement will serve the p said report,survey, plat and detail	ed and
onvenience and welfare; and b RESOLVED. That said in accurate description as filed by County Engineer be and the sam	Board of County C e it further nprovement as se y the	Commissioners do find et forth and defined in s	said improvement will serve the p said report,survey, plat and detail	ed and
onvenience and welfare; and b RESOLVED. That said in accurate description as filed by County Engineer be and the sam	Board of County C e it further nprovement as se y the	Commissioners do find et forth and defined in s	said improvement will serve the p said report,survey, plat and detail	ed and
onvenience and welfare; and b RESOLVED. That said in accurate description as filed by County Engineer be and the sam	Board of County C e it further nprovement as se y the	Commissioners do find et forth and defined in s	said improvement will serve the p said report,survey, plat and detail	ed and
onvenience and welfare; and b RESOLVED. That said in accurate description as filed by county Engineer be and the sam	Board of County C e it further nprovement as se y the	Commissioners do find et forth and defined in s	said improvement will serve the p said report,survey, plat and detail	ed and
onvenience and welfare; and b RESOLVED. That said in accurate description as filed by County Engineer be and the same	Board of County C e it further nprovement as se y the	Commissioners do find et forth and defined in s	said improvement will serve the p said report,survey, plat and detail	ed and
onvenience and welfare; and b RESOLVED. That said in accurate description as filed by County Engineer be and the sam	Board of County C e it further nprovement as se y the	Commissioners do find et forth and defined in s	said improvement will serve the p said report,survey, plat and detail	ed and
convenience and welfare; and b RESOLVED. That said in accurate description as filed by County Engineer be and the sau and be it further	Board of County C be it further inprovement as set y the me is hereby grar	Commissioners do find et forth and defined in s nted and said road is he	said improvement will serve the p said report, survey, plat and detail ereby ordered <u>Vac</u>	ed and
onvenience and welfare; and b RESOLVED. That said in accurate description as filed by County Engineer be and the sau nd be it further RESOLVED, That the Co	Board of County C e it further nprovement as se y the me is hereby gran	Commissioners do find et forth and defined in s nted and said road is he	said improvement will serve the p said report, survey, plat and details ereby ordered Vac tereby ordered content of the process	ed and ated
onvenience and welfare; and b RESOLVED. That said in accurate description as filed by county Engineer be and the sau nd be it further RESOLVED, That the Co including the survey and plat	Board of County C be it further inprovement as set of the me is hereby gran me is hereby gran bunty Engineer ba t and accurate an	Commissioners do find et forth and defined in s nted and said road is he a and he is hereby direct ad detailed description o	said improvement will serve the p said report, survey, plat and detail ereby ordered <u>Vac</u>	ed and ated
onvenience and welfare; and b RESOLVED. That said in accurate description as filed by ounty Engineer be and the sau nd be it further RESOLVED, That the Co	Board of County C be it further inprovement as set of the me is hereby gran me is hereby gran bunty Engineer ba t and accurate an	Commissioners do find et forth and defined in s nted and said road is he a and he is hereby direct ad detailed description o	said improvement will serve the p said report, survey, plat and details ereby ordered Vac tereby ordered content of the process	ed and ated
onvenience and welfare; and b RESOLVED. That said in accurate description as filed by county Engineer be and the sau nd be it further RESOLVED, That the Co including the survey and plat	Board of County C be it further inprovement as set of the me is hereby gran me is hereby gran bunty Engineer ba t and accurate an	Commissioners do find et forth and defined in s nted and said road is he a and he is hereby direct ad detailed description o	said improvement will serve the p said report, survey, plat and details ereby ordered Vac tereby ordered content of the process	ed and ated
onvenience and welfare; and b RESOLVED. That said in accurate description as filed by county Engineer be and the sau nd be it further RESOLVED, That the Co including the survey and plat	Board of County C be it further inprovement as set of the me is hereby gran me is hereby gran bunty Engineer ba t and accurate an	Commissioners do find et forth and defined in s nted and said road is he a and he is hereby direct ad detailed description o	said improvement will serve the p said report, survey, plat and details ereby ordered Vac tereby ordered content of the process	ed and ated
onvenience and welfare; and b RESOLVED. That said in accurate description as filed by county Engineer be and the sau nd be it further RESOLVED, That the Co including the survey and plat	Board of County C be it further inprovement as set of the me is hereby gran me is hereby gran bunty Engineer ba t and accurate an	Commissioners do find et forth and defined in s nted and said road is he a and he is hereby direct ad detailed description o	said improvement will serve the p said report, survey, plat and details ereby ordered Vac tereby ordered content of the process	ed and ated
onvenience and welfare; and b RESOLVED. That said in accurate description as filed by county Engineer be and the sau nd be it further RESOLVED, That the Co including the survey and plat	Board of County C be it further inprovement as set of the me is hereby gran me is hereby gran bunty Engineer ba t and accurate an	Commissioners do find et forth and defined in s nted and said road is he a and he is hereby direct ad detailed description o	said improvement will serve the p said report, survey, plat and details ereby ordered Vac tereby ordered content of the process	ed and ated
onvenience and welfare; and b RESOLVED. That said in accurate description as filed by county Engineer be and the sau nd be it further RESOLVED, That the Co including the survey and plat	Board of County C be it further inprovement as set of the me is hereby gran me is hereby gran bunty Engineer ba t and accurate an	Commissioners do find et forth and defined in s nted and said road is he a and he is hereby direct ad detailed description o	said improvement will serve the p said report, survey, plat and details ereby ordered Vac tereby ordered content of the process	ed and ated
EXAMPLE A CONTRACT OF CONTRACTO OF CONTRACTO OF CONTRACTO OF CONTRACTO OF CONTRACTO OF CONTRACT OF CON	Board of County C be it further inprovement as set of the me is hereby gran me is hereby gran bunty Engineer ba t and accurate an	Commissioners do find et forth and defined in s nted and said road is he a and he is hereby direct ad detailed description o	said improvement will serve the p said report, survey, plat and details ereby ordered Vac tereby ordered content of the process	ed and ated
onvenience and welfare; and b RESOLVED. That said in accurate description as filed by ounty Engineer be and the said and be it further RESOLVED, That the Co including the survey and plate entered in the proper road reco	Board of County C be it further inprovement as set y the me is hereby gran munty Engineer ba t and accurate an cords of said Cou	Commissioners do find et forth and defined in s nted and said road is he a and he is hereby direc ad detailed description of nty; and be it further	said improvement will serve the p said report, survey, plat and details ereby ordered Vac tereby ordered content of the process	ed and ated eedings, be forthwith
convenience and welfare; and b RESOLVED. That said in accurate description as filed by County Engineer be and the said and be it further RESOLVED, That the Co including the survey and plat entered in the proper road rec	Board of County C be it further inprovement as set y the me is hereby gran munty Engineer ba t and accurate an cords of said Cou	Commissioners do find et forth and defined in s nted and said road is he a and he is hereby direc ad detailed description of nty; and be it further	said improvement will serve the p said report, survey, plat and details ereby ordered Vac tereby ordered control of the process of said proposed improvement to b	ed and ated eedings, be forthwith

YES

Mr.			Dutton	YES
Adopted the	17th	day of		Apr-19
				Clerk, Board of County Commissioners, Belmont County, Ohio

Echemann

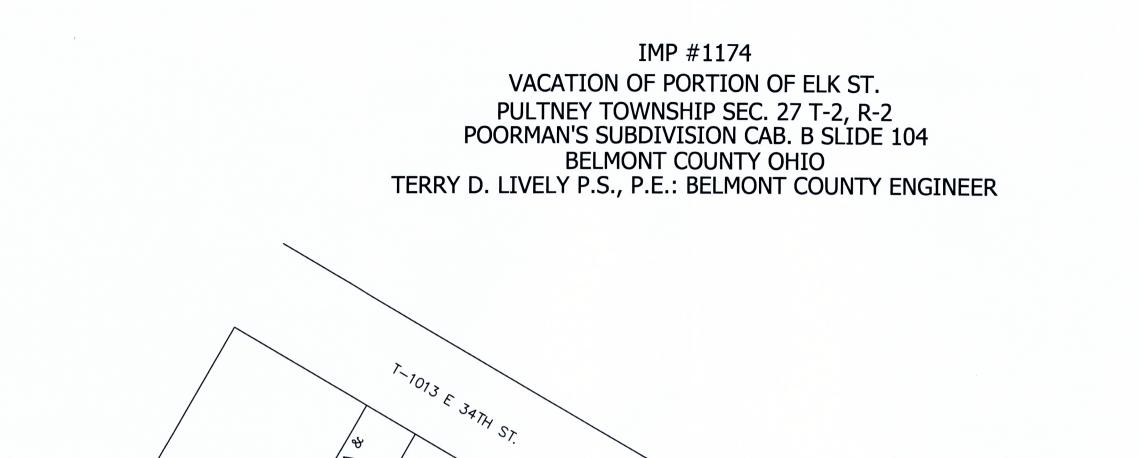
Mr.

16 PG

]		RDER TO C 5563.01 R.C. . Imp 1174	LOSE ROA	D
IN THE MATER OF		Off	ice of County Com	missioners
Vacation of a Portion of Pultney Twp Sec 27-2-2 CA Public Road			Belmont County,	Ohio
-				
The Board of Commissioner	of	BELMONT		County, Ohio met
in Regualr	session on the	1st	day of	May-19
at the office of	Commissioners	with t	he following memb	pers present :
			Mr.M	leyer
			Mr.Du	utton
			MR.Ech	emann
Mr.	Meyer	moved the adopti	on of the followin	ng Resolution:
named improvement, therefore RESOLVED, That it is herefore Vacated		_	-	
and a copy of this resolution h				
Mr. Echemann se	ncond the resolution and the	e roll being called	upon its adoption	n the vote result as follo
Mr	Mey	yer		Yes
Mr	Echen	nann		YES
Mr.	Dut	ton		YES
Adopted the 1st	day of		May-19	

Jayne Long Clerk, Board of County Commissioners,

Belmont County, Ohio



50.00'

1 4 05 1 ×

44.00'

/ Congwell OR.g>>d G.gd C.gd D

44.00'

Ś

ELT

44.00'

1 OR.979Well A DOMN G.94 D

HART AVE.

START


54 cc4 uil 00,9282 uil 00,9282 uil

- END

CORP LINE

 \prec

20,60'





SCALE: 1"=50'

APPROVED BY:

