
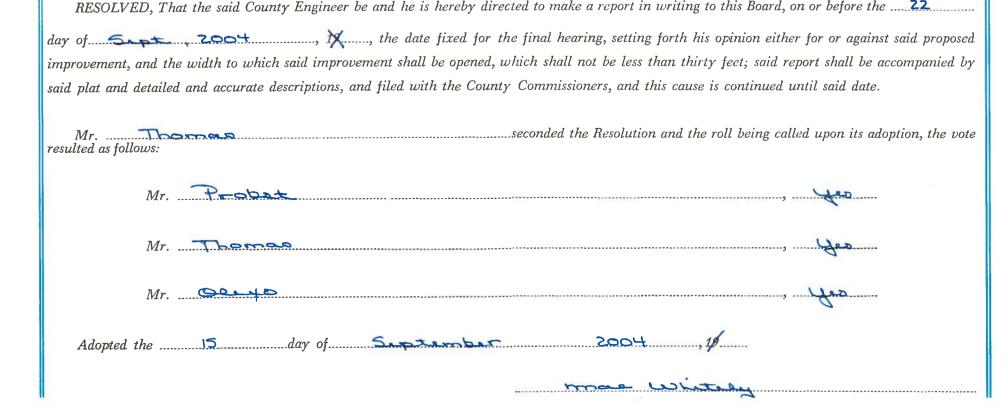
_	Lilienthal/Southeastern Printing, 1-800-837-1904, Re-Order 27101-A @
	PUBLIC ROAD PETITION
	Beamont Country, Ohio, august 24, 2004, 19
	To the Honorable Board of County Commissioners of Belmont County, Ohio:
	The undersigned petitioners, freeholders of said County residing in the vicinity of the proposed improvement hereinafter described, respectfully
	represent that the public convenience and welfare require the sacasions of a 50' R/w (Cuans) & 40' R/w
	A (Uppamed) in Oco
	application to you to institute and order proper proceedings in the premises, for
	such road, the same not being a road on the State Highway System.
	The following is the general route and termini of said road:
	Beginning at
	Being that portion of a 50 ft r/w known as Evans Street, located in between lots 82-90
	and lots 65-73 and also an unnamed 40 ft r/w located in between lots 81 and 82 as depicted on
	the plat of The Oco Coal Company Allotment recorded in Cab B Slide 161 Belmont County
	Recorder's Office.
	Dated this, A. D. 19
	T OF COUNTY IN WHICH OWNS REAL ESTATE
2	Bob Gibeast 69859 Bannouk Rd Do Bok 14 Bib Aulient Bannock, Obio 43972
	TWO IN WELLAND INTIVISION OPIC 4 - 11-

71941 BARYLAK Kd Store Vella FLUSHING 43977 71941 BARYLAK Rd. STEVE VCELKA FLUSHING Dhid 43977 JIMMY VCELKA 44100 LAfferty Rd. Hermon Brown Box 151, BADNUCK 0# 1392 DIANE Brown 48618 CENTER ST MIDUMY JOHN SPAND HENRI KOLDDZIFT FAIR POINT, OHID DARIENE KOLODZIEJ 48666 center St Midway Bill Androsko Stc OHio 93950 Brenda Androski HUE KGABA BOX 67 NANNOCK OH 13440 Alushing new athen Rd. Alushing, Okio 43977 BON 2830 LAFFERTY OHIO hiller & Annen lin Johns Richard Spans

IN THE MATTER OF THE Second of County Commissioners of Belmont County, Ohio, met in the following members present:  Mr. Mr. Mr. Mr. Mr. Mr. Mr. Mr. Mr. Mr
NOTICE THEREOF ON PUBLIC ROAD PETITION         IN THE MATTER OF THE         Office of County Commissioners,         Debuic Road.         Public Road.         etitioned for by
Where EAS, A Petition signed by at least twelve freeholders of the County residing in the vicinity of the proposed improvement has been pre-
etitioned for by
etitioned for by
main       and others.         The Board of County Commissioners of Belmont County, Ohio, met in       session         a the       25         day of       2004, X,, at the office of         ith the following members present:       session         Mr.       The adoption of the following Resolution:         WHEREAS, A Petition signed by at least twelve freeholders of the County residing in the vicinity of the proposed improvement has been provided to this Board of County Commissioners requesting said Board to
The Board of County Commissioners of Belmont County, Ohio, met in
h the25 day of2004., 1X,, at the office of
ith the following members present: Mr
ith the following members present: Mr
Mr Propert Mr moved the adoption of the following Resolution: WHEREAS, A Petition signed by at least twelve freeholders of the County residing in the vicinity of the proposed improvement has been pre nted to this Board of County Commissioners requesting said Board to
Mr
Mr. The moved the adoption of the following Resolution: WHEREAS, A Petition signed by at least twelve freeholders of the County residing in the vicinity of the proposed improvement has been pre- nted to this Board of County Commissioners requesting said Board to $306 \times 306 \times$
WHEREAS, A Petition signed by at least twelve freeholders of the County residing in the vicinity of the proposed improvement has been pre nted to this Board of County Commissioners requesting said Board to $300 \times 50' \times 50$
nted to this Board of County Commissioners requesting said Board to $\infty = 50' R/w$ (Coorders 5t) 4 40' $R/v$
•
a Public Road as described therein; therefore, be it
RESOLVED, That the $15$ day of $5$ product the $1200^{4}$ , at $1:00$ o'clock $PM$ , be fixed as the date when
e will view the proposed improvement, on which date we will meet at
ed go over the line of said proposed improvement; and be it further
RESOLVED, That the 22 day of 52004, 2004, 12, at 10:00 o'clock. A.M., be fixed as the date for
final hearing thereof, which hearing will be at the office of the Board; and be it further
RESOLVED, That the Clerk of this Board be and
publication once a week for two consecutive weeks in the



RESOLUTION — UPON VIEW OF PROPOSED IMPROVEMENT ORDER TO COUNTY ENGINEER  IN THE MATTER OF THE INTERVIENT OF		<u>1085</u>
IN THE MATTER OF THE  Second of County Commissioners of Belmont County, Ohio, met in  The Board of County Commissioners of Belmont County, Ohio, met in  on the  day of	<b>RESOLUTION – UPON VIEW</b>	OF PROPOSED IMPROVEMENT
Constraining thereto; therefore, be it  RESOLVED, That we do find and consider soid improvement of sufficient public importance to instruct the County Engineer to make an ac survey and plat of the same, and furnish an accurate and detailed description of the proposed improvement describing the center line and right o in the event the proposed improvement be made, together with the name of each owner.  Said County Engineer shall also, at the time of making such survey, set stakes at the termini of each right of way line and at all angles be such termini, and at sufficient other points on the right of way lines to that the bounds of the proposed improvement may be discervible to proceed improvement to the proposed improvement to the proposed improvement to the proposed improvement to the state of the proposed improvement description of the proposed improvement description of the proposed improvement description of all the facts and can be such termini, and at sufficient scher points on the right of way lines so that the bounds of the proposed improvement may be discervible to pro-	ORDER TO CO	UNTY ENGINEER
Control of County Commissioners of Belmont County, Ohio, met in Control of County Commissioners of Belmont County, Ohio, met in Counts Spin and County Commissioners of Belmont County, Ohio, met in Counts County Commissioners of Belmont County, Ohio, met in Counts County Commissioners of Belmont County, Ohio, met in Counts County Commissioners of Belmont County, Ohio, met in Counts County Commissioners of Belmont County, Ohio, met in Counts County Commissioners of Belmont County, Ohio, met in Counts County Commissioners of Belmont County, Ohio, met in Counts County Commissioners of Belmont County, Ohio, met in Counts County Commissioners present: Counts County Counts County, Counts County, Counts County, Counts County, Counts County, Counts, Counts, Counts, County, Counts, Counts		
Constant of County Commissioners, So X/W  Constant of County Commissioners of Belmont County, Ohio, met in  The Board of County Commissioners of Belmont County, Ohio, met in  The Board of County Commissioners of Belmont County, Ohio, met in  The Board of County Commissioners of Belmont County, Ohio, met in  The Board of County Commissioners of Belmont County, Ohio, met in  The Board of County Commissioners of Belmont County, Ohio, met in  The Board of County Commissioners of Belmont County, Ohio, met in  The Board of County Commissioners of Belmont County, Ohio, met in  The Board of County Commissioners of Belmont County, Ohio, met in  The Board of County Commissioners of Belmont County, Ohio, met in  The Board of County Commissioners having jurisdiction in soid matter, went upon. The line of said proposed improvement, we, the Board of County Commissioners having jurisdiction in soid matter, went upon. The line of said proposed improvement, we, the Board of County Commissioners having jurisdiction in soid matter, went upon. The line of said proposed improvement, we, the Board of County Commissioners having jurisdiction in soid matter, went upon. The line of said proposed improvement of sufficient public importance to instruct the County Engineer to make an ac survey and plat of the same, and jurish an accurate and detailed description of the proposed improvement describing the center line and right o lines thereof. Said County Engineer shall also furnish an accurate and detailed description of each tract of land which he believes will be necessary to be in the event the proposed improvement be made, together with the name of each owner. Said County Engineer shall also, at the time of making such survey, set stakes at the termini of each right of way line and at all angles be such termini, and at sufficient other points on the right of way lines so that the bounds of the proposed improvement may be discernible to privement theory be discernible to privement theore of the survey ines so that the bounds of the pr		
Control of County Commissioners of Belmont County, Ohio, met in Public Road  The Board of County Commissioners of Belmont County, Ohio, met in The Board of County Commissioners of Belmont County, Ohio, met in The Board of County Commissioners of Belmont County, Ohio, met in The Board of County Commissioners of Belmont County, Ohio, met in The Board of County Commissioners of Belmont County, Ohio, met in The Board of County Commissioners of Belmont County, Ohio, met in The Board of County Commissioners of Belmont County, Ohio, met in The Board of County Commissioners of Belmont County, Ohio, met in The Board of County Commissioners of Belmont County, Ohio, met in The Board of County Commissioners based on the adoption of the following Resolution: WHEREAS, On the Sourd of County Commissioners having jurisdiction in said matter, went upon the line of said proposed improvement, we, the Board of County Commissioners having jurisdiction in said matter, went upon the line of said proposed improvement, we, the Board of County Commissioners having jurisdiction in said matter, went upon the line of said proposed improvement of sufficient public importance to instruct the County Engineer to make an ac survey and plat of the same, and furnish an accurate and detailed description of the proposed improvement describing the center line and right o lines thereof. Said County Engineer shall also furnish an accurate and detailed description of each tract of land which he believes will be necessary to be in the event the proposed improvement be made, together with the name of each owner. Said County Engineer shall also, at the time of making such survey, set stakes at the termini of ench right of way line and at all angles be such termini, and at sufficient other points on the right of way lines so that the boards of the proposed improvement may be discervible to pr		
The Board of County Commissioners of Belmont County, Ohio, met in		Office of County Commissioners,
The Board of County Commissioners of Belmont County, Ohio, met in	ucication of a portion of a 50 R/W	Belmont County, Ohio
on theS day of 2004, M, at the office of construction of a second s	(Eurone St) + 40' R/W (uncared) in Oco	>
on the1S day of 2004, M, at the office of construction of a second secon		
on the1S day of 2004, M, at the office of construction of a second secon		
on theS day of 2004, M, at the office of construction of a second s		
on the15day of2004, X, at the office of		
with the following members present:	The Board of County Commissioners of Belmont County, Ohio, met i	in se
with the following members present:	on the 15 day of	., at the office of
Mr		
Mr	with the following members present:	
Mr. Problems moved the adoption of the following Resolution: WHEREAS, On the Source of County Commissioners having jurisdiction in said matter, went upor the line of said proposed improve and made personal view of the proposed route and termini thereof, and after full investigation and due consideration of all the facts and cond pertaining thereto; therefore, be it RESOLVED, That we do find and consider said improvement of sufficient public importance to instruct the County Engineer to make an ac survey and plat of the same, and furnish an accurate and detailed description of the proposed improvement describing the center line and right of lines thereof. Said County Engineer shall also furnish an accurate and detailed description of each tract of land which he believes will be necessary to be in the event the proposed improvement be made, together with the name of each owner. Said County Engineer shall also, at the time of making such survey, set stakes at the termini of each right of way line and at all angles be such termini, and at sufficient other points on the right of way lines so that the bounds of the proposed improvement may be discernible to pro-		mas. Probat
Mr		
Mr		me. Thomas
WHEREAS, On the		mu Olayo
WHEREAS, On the		
proposed improvement, we, the Board of County Commissioners having jurisdiction in said matter, went upon the line of said proposed improve and made personal view of the proposed route and termini thereof, and after full investigation and due consideration of all the facts and con- pertaining thereto; therefore, be it RESOLVED, That we do find and consider said improvement of sufficient public importance to instruct the County Engineer to make an ac survey and plat of the same, and furnish an accurate and detailed description of the proposed improvement describing the center line and right o lines thereof. Said County Engineer shall also furnish an accurate and detailed description of each tract of land which he believes will be necessary to be in the event the proposed improvement be made, together with the name of each owner. Said County Engineer shall also, at the time of making such survey, set stakes at the termini of each right of way line and at all angles be such termini, and at sufficient other points on the right of way lines so that the bounds of the proposed improvement may be discernible to pro-	Mr. Probat	moved the adoption of the following Resolution:
proposed improvement, we, the Board of County Commissioners having jurisdiction in said matter, went upon the line of said proposed improve and made personal view of the proposed route and termini thereof, and after full investigation and due consideration of all the facts and con- pertaining thereto; therefore, be it RESOLVED, That we do find and consider said improvement of sufficient public importance to instruct the County Engineer to make an ac survey and plat of the same, and furnish an accurate and detailed description of the proposed improvement describing the center line and right o lines thereof. Said County Engineer shall also furnish an accurate and detailed description of each tract of land which he believes will be necessary to be in the event the proposed improvement be made, together with the name of each owner. Said County Engineer shall also, at the time of making such survey, set stakes at the termini of each right of way line and at all angles be such termini, and at sufficient other points on the right of way lines so that the bounds of the proposed improvement may be discernible to pro-	WHEPEAS On the 15 down of 5 + 700+	the time heretotore fired for view of
and made personal view of the proposed route and termini thereof, and after full investigation and due consideration of all the facts and compertaining thereto; therefore, be it RESOLVED, That we do find and consider said improvement of sufficient public importance to instruct the County Engineer to make an accurate and plat of the same, and furnish an accurate and detailed description of the proposed improvement describing the center line and right of lines thereof. Said County Engineer shall also furnish an accurate and detailed description of each tract of land which he believes will be necessary to be in the event the proposed improvement be made, together with the name of each owner. Said County Engineer shall also, at the time of making such survey, set stakes at the termini of each right of way line and at all angles be such termini, and at sufficient other points on the right of way lines so that the bounds of the proposed improvement may be discernible to pro-		
RESOLVED, That we do find and consider said improvement of sufficient public importance to instruct the County Engineer to make an accurate and plat of the same, and furnish an accurate and detailed description of the proposed improvement describing the center line and right of lines thereof. Said County Engineer shall also furnish an accurate and detailed description of each tract of land which he believes will be necessary to be in the event the proposed improvement be made, together with the name of each owner. Said County Engineer shall also, at the time of making such survey, set stakes at the termini of each right of way line and at all angles be such termini, and at sufficient other points on the right of way lines so that the bounds of the proposed improvement may be discernible to pro-		
survey and plat of the same, and furnish an accurate and detailed description of the proposed improvement describing the center line and right of lines thereof. Said County Engineer shall also furnish an accurate and detailed description of each tract of land which he believes will be necessary to be in the event the proposed improvement be made, together with the name of each owner. Said County Engineer shall also, at the time of making such survey, set stakes at the termini of each right of way line and at all angles be such termini, and at sufficient other points on the right of way lines so that the bounds of the proposed improvement may be discernible to pro-	proposed improvement, we, the Board of County Commissioners having ju	
survey and plat of the same, and furnish an accurate and detailed description of the proposed improvement describing the center line and right of lines thereof. Said County Engineer shall also furnish an accurate and detailed description of each tract of land which he believes will be necessary to be in the event the proposed improvement be made, together with the name of each owner. Said County Engineer shall also, at the time of making such survey, set stakes at the termini of each right of way line and at all angles be such termini, and at sufficient other points on the right of way lines so that the bounds of the proposed improvement may be discernible to pro-	proposed improvement, we, the Board of County Commissioners having ju and made personal view of the proposed route and termini thereof, and a	
lines thereof. Said County Engineer shall also furnish an accurate and detailed description of each tract of land which he believes will be necessary to be in the event the proposed improvement be made, together with the name of each owner. Said County Engineer shall also, at the time of making such survey, set stakes at the termini of each right of way line and at all angles be such termini, and at sufficient other points on the right of way lines so that the bounds of the proposed improvement may be discernible to pro-	proposed improvement, we, the Board of County Commissioners having ju and made personal view of the proposed route and termini thereof, and a pertaining thereto; therefore, be it	after full investigation and due consideration of all the facts and cond
Said County Engineer shall also furnish an accurate and detailed description of each tract of land which he believes will be necessary to be in the event the proposed improvement be made, together with the name of each owner. Said County Engineer shall also, at the time of making such survey, set stakes at the termini of each right of way line and at all angles be such termini, and at sufficient other points on the right of way lines so that the bounds of the proposed improvement may be discernible to pro	proposed improvement, we, the Board of County Commissioners having ju and made personal view of the proposed route and termini thereof, and a pertaining thereto; therefore, be it RESOLVED, That we do find and consider said improvement of suff	after full investigation and due consideration of all the facts and cond ficient public importance to instruct the County Engineer to make an acc
in the event the proposed improvement be made, together with the name of each owner. Said County Engineer shall also, at the time of making such survey, set stakes at the termini of each right of way line and at all angles be such termini, and at sufficient other points on the right of way lines so that the bounds of the proposed improvement may be discernible to pro-	proposed improvement, we, the Board of County Commissioners having ju and made personal view of the proposed route and termini thereof, and a pertaining thereto; therefore, be it RESOLVED, That we do find and consider said improvement of sufj survey and plat of the same, and furnish an accurate and detailed descripti	after full investigation and due consideration of all the facts and condu- ficient public importance to instruct the County Engineer to make an acc
Said County Engineer shall also, at the time of making such survey, set stakes at the termini of each right of way line and at all angles be such termini, and at sufficient other points on the right of way lines so that the bounds of the proposed improvement may be discernible to pro	proposed improvement, we, the Board of County Commissioners having ju and made personal view of the proposed route and termini thereof, and a pertaining thereto; therefore, be it RESOLVED, That we do find and consider said improvement of sufj survey and plat of the same, and furnish an accurate and detailed descripti	after full investigation and due consideration of all the facts and condu- ficient public importance to instruct the County Engineer to make an acc
such termini, and at sufficient other points on the right of way lines so that the bounds of the proposed improvement may be discernible to pro	proposed improvement, we, the Board of County Commissioners having ju and made personal view of the proposed route and termini thereof, and a pertaining thereto; therefore, be it RESOLVED, That we do find and consider said improvement of sufj survey and plat of the same, and furnish an accurate and detailed descripti lines thereof.	after full investigation and due consideration of all the facts and condu- ficient public importance to instruct the County Engineer to make an acc ion of the proposed improvement describing the center line and right of
such termini, and at sufficient other points on the right of way lines so that the bounds of the proposed improvement may be discernible to pro	proposed improvement, we, the Board of County Commissioners having ju and made personal view of the proposed route and termini thereof, and a pertaining thereto; therefore, be it RESOLVED, That we do find and consider said improvement of sufj survey and plat of the same, and furnish an accurate and detailed descripti lines thereof. Said County Engineer shall also furnish an accurate and detailed des	after full investigation and due consideration of all the facts and condu- ficient public importance to instruct the County Engineer to make an acc ion of the proposed improvement describing the center line and right of scription of each tract of land which he believes will be necessary to be a
	proposed improvement, we, the Board of County Commissioners having ju and made personal view of the proposed route and termini thereof, and a pertaining thereto; therefore, be it RESOLVED, That we do find and consider said improvement of suff survey and plat of the same, and furnish an accurate and detailed descripti lines thereof. Said County Engineer shall also furnish an accurate and detailed des in the event the proposed improvement be made, together with the name	after full investigation and due consideration of all the facts and condu- ficient public importance to instruct the County Engineer to make an acc ion of the proposed improvement describing the center line and right of scription of each tract of land which he believes will be necessary to be a of each owner.
	proposed improvement, we, the Board of County Commissioners having ju and made personal view of the proposed route and termini thereof, and a pertaining thereto; therefore, be it RESOLVED, That we do find and consider said improvement of suff survey and plat of the same, and furnish an accurate and detailed descripti lines thereof. Said County Engineer shall also furnish an accurate and detailed des in the event the proposed improvement be made, together with the name Said County Engineer shall also, at the time of making such survey,	after full investigation and due consideration of all the facts and cond ficient public importance to instruct the County Engineer to make an acc ion of the proposed improvement describing the center line and right of scription of each tract of land which he believes will be necessary to be of each owner. set stakes at the termini of each right of way line and at all angles bet



369 Imp 1085							
Lilienthal/Southeastern Printing, 1-800-837-1904, Re-Order 27101-D	NGINEER						
IN THE MATTER OF THE	County Engineer's Office,						
Vacation of a portion of a 50' R/w (Evans)	Belmont County, Ohio						
4 40' R/w (unramed) in Oco Public Road	9-21,2004,10						
Public Road							
To the Board of County Commissioners of Belmont County, Ohio:							
The undersigned in obedience to your order dated	y proceeded on the						
day of							
respectfully submits the following report:							
In the opinion of the undersigned the proposed improvement should	bc grantcd.						
The width to which said improvement should be opened is							
An accurate survey and plat, and an accurate and detailed description of each tra							
be necessary to be taken in the event the proposed improvement be made, together with							
a part hereof.							
An accurate and detailed description of the proposed improvement describing there	in the center line and right of way lines follows:						
"Sea attached p	eat "						

The undersigned recommends the following changes in the proposed improvement which in his judgment should be made in the event the proposed




Lilienthal/Southeastern Printing, 1-800-837-1904, Re-Order 27101-E	
	NG PROPOSED IMPROVEMENT G RECORD, ETC.
IN THE MATTER OF THE	Office of County Commissioners,
vacation of a portion of a 50' R/W (Cua	Belmont County, Ohio
440' R/W (unnoved) in Oco	
The Board of County Commissioners of Belmont County, Ohio, m	et in
	at the office of the composition states
with the following members present:	, at the office of
	ma. Thenes
	m. Olarjo
•S	mus Probat
fore, be it RESOLVED, That said Board of County Commissioners do find said RESOLVED and determined to proceed with said improvement on as this Board may deem reasonable and just be paid by the landowner. On failure of such benefited landowners to pay such compensation and of	stimony offered, and all the facts and conditions pertaining to said matter, id improvement will serve the public convenience and welfare; and be it ity upon the condition that the compensation and damages or such part- rs owning lands within the vicinity who will be benifited by the impro- and damages as may be adjudged against them by the mined that said proposed improvement be abandoned. It is further order ving schedule setting forth the names if such benefited landowners, a pe ensation and damages to be paid by the owner, or owners, of each parcel

## and be it further

RESOLVED, That the County Engineer be and he is hereby directed to cause a record of the proceedings, including the survey and plat and accurate and detailed description of said proposed improvement, to be forthwith entered in the proper road records of said County; and be it further RESOLVED, That the County Engineer proceed to acquire the necessary right-of-way in accordance with Sections-163.01 to 163.32 inclusive, of the Revised Code

Mr. Probat. resulted as follows:



ilienthal/Southeastern Printing, 1-800-837-1904, Re-Order 27101-F	Imp 1085
	DN — ORDER TO <u>close</u> ROAD R.C. (Open or Close)
IN THE MATTER OF THE	Office of County Commissioners,
Vacation of a portion of a 50'R	Belmont County, Ohio
4 40' R/W (unnamed) in Oco Public Road	
The Board of County Commissioners of	Bagmont County, Ohio, met
in	Co day of Oetober, 2004
at the office ofthe contributioners	with the following members present:
	mas. Olato
	mr. Probat
	and Thomas
Mr	moved the adoption of the following Resolution:
WHEREAS, At least ten days have elapsed since the fin	nal order of the board in the matter of this improvement, and
WHEREAS, No person, firm or corporation interested, therefore, be it	has effected an appeal from our orders in the matter of the above named improvement,
RESOLVED, That it is hereby ordered that the proceed	ings be recorded as provided by law, and that said road be 1
Jocottocl., as order	r heretofore, made on our journal of the date of
and a copy of this resolution be forwarded to the	Township Trustees.
Mr. Probat	seconded the Resolution and the roll being called upon its adoption the vote

resulted as follows: Mr. oeys, yes Mr. Probat, yes Mr. Thomas ..... Clerk, Board of County Commissioners. Beamont County, Ohio .....



## VACATION OF A PORTION OF THE OCO COA CABINET

SCALE: 1"= 100'

LOT 79	T-1634	LOT 62	LOT 43	CK RD
LOT 78		LOT 61	LOT 42	ANNO
LOT 77	EVANS ST	LOT 60	LOT 41	LAFFERTY-BANNOCK RD
LOT 76	EVA	LOT 59	LOT 40	LAFFE
LOT 75		LOT 58	LOT 39	
LOT 74		LOT 57	LOT 38	

