10	PUBLIC ROAD PETITION * Imp 824 Duce a voir	Ł
	Bernont Co., Ohio, February	., 19 😪
To the Honorable 1	Board of County Commissioners of Belmont County, Ohio:	No Constant
The undersigned	d petitioners, freeholders of said County residing in the vicinity of the proposed improvement hereinafter described, r	espect f u
represent that the p	ublic convenience and welfare require the sacasion of Production	
of	18 Person Rd. a Public Road on the line hereinafter described,	and m
application to you to	o institute and order proper proceedings in the premises, for	۵
such road, the same	not being a road on the State Highway System.	
The following i	s the general route and termini of said road:	
Beginning at		
	Beginning at s for vacation of a part of Reservoir Road T-278 in Richland Twp. Sec. 9, T-7, R-4 which lies Northwesterly about 1680 feet from S. E. Corner of said Section 9. Thence in a Northwesterly direction through lands of Saginaw Mining Company for a distance of 717 feet more or less to end of vacation. Begin for a dedication of T-278 known as Reservoir Road said beginning is Northwesterly about 1640 feet from S. E. Corner of Section 9, T-7, R-4 thence Northwesterly direction for approximately 750 feet. This is according to OHIO REVISED CODE SECTION 55553.31 This new application for vacation and dedication renders null and void	
	the proceedings initiated under road imp. #824.	


=

PETITIONERS' NAMES


....., A. D. 19.....

TAXING DISTRICT OF COUNTY IN WHICH PETITIONER OWNS REAL ESTATE

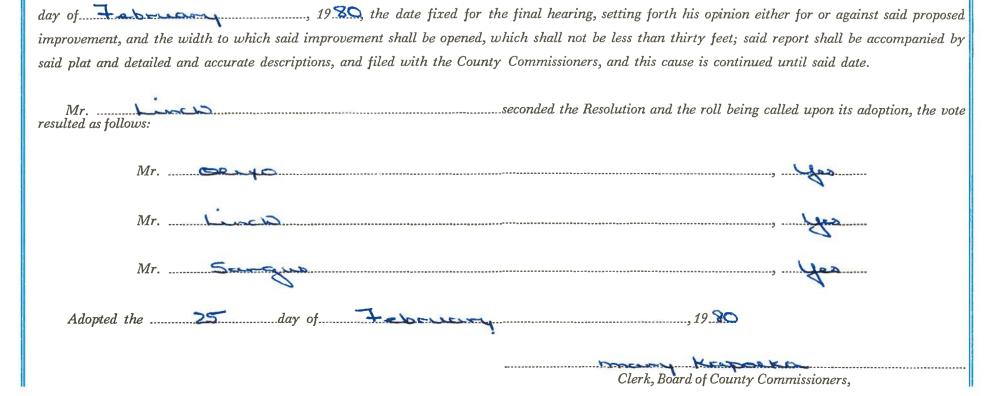
1



L	446	
	Imp 826	
	Wm. Lilienthal & Sons, Cambridge, O3044-B SP and the 208	
	RESOLUTION — FIXING TIME AND PLACE OF VIEW AND OF FINAL HEARING AND NOTICE THEREOF ON PUBLIC ROAD PETITION	
	IN THE MATTER OF THE Office of County Commissioners,	
	Belmont County, Ohio	
	Public Road.	
	Petitioned for by	
	, and others.	
	The Board of County Commisioners of Belmont County, Ohio, met in	
	on the day of, 19.80, at the office of	
	with the following members present:	
	CA Linco	
	al Sargue	
	Mr	
	WHEREAS, A Petition signed by at least twelve freeholders of the County residing in the vicinity of the proposed improvement has been pre-	
	sented to this Board of County Commissioners requesting said Board to	
	RESOLVED, That the ZS day of, 1980., at30o'clock P.M., be fixed as the date when	
	we will view the proposed improvement, on which date we will meet at	
	and go over the line of said proposed improvement; and be it further	
	RESOLVED, That the day of, 1980, at, 1980, at	
	a final hearing thereof, which hearing will be at the office of the Board; and be it further	
	RESOLVED, That the Clerk of this Board be and	
	by publication once a week for two consecutive weeks in the	
	a newspaper published and having general circulation in the County which said notice shall also state briefly the character of and more and immediate	



	Imp # 826		
	Wm, Lilienthal & Sons, Cambridge, O,-3044-C SP 208		
	RESOLUTION — UPON VIEW OF	PROPOSED IMPROVEMENT	
	ORDER TO COUNTY ENGINEER		
	IN THE MATTER OF THE	Office of County Commissioners,	
	Vacazion a Declication of a T- 278	Belmont County, Ohio	
	Diservisio Rd.	Demont County, Onto	
	Public Road		
	The Board of County Commissioners of Belmont County, Ohio, met in	session	
	on the 25 day of, 19.80, at 1	the office of the compressioners	
	9		
	with the following members present:		
		RE. Oero	
		CA Linco	
12		al Sarque	
	Mr. <u>Goregus</u> mov	ed the adoption of the following Resolution:	
	0		
	WHEREAS, On the	19.80, the time heretofore fixed for view of the	
	proposed improvement, we, the Board of County Commissioners having jurisdic		
	and made personal view of the proposed route and termini thereof, and after j	full investigation and due consideration of all the facts and conditions	
	pertaining thereto; therefore, be it		
	RESOLVED, That we do find and consider said improvement of sufficien	t public importance to instruct the County Engineer to make an accurate	
	survey and plat of the same, and furnish an accurate and detailed description of	the proposed improvement describing the center line and right of way	
	lines thereof.		
	Q 1 Q		
	Said County Engineer shall also furnish an accurate and detailed description in the event the proposed improvement be made, together with the name of each		
	Said County Engineer shall also, at the time of making such survey, set su	akes at the termini of each right of way line and at all angles between	
	such termini, and at sufficient other points on the right of way lines so that th	e bounds of the proposed improvement may be discernible to property	
	owners and other interested persons; and be it further		
	RESOLVED, That the said County Engineer be and he is hereby directed a	to make a report in writing to this Board, on or before the 27	
	ALLOUSST LES, a nue the same obtained Engineer de una ne is neredy allected	a service a service of a stating to the sound, one of bejoid the	



IN THE MATTER OF THE County Engineer's Office, Second a Public Road Belmont County, Ohio TR. 118 Doctorial Public Road Technologies the Board of County Commissioners of Belmont County, Ohio: The undersigned in obedience to your order dated The undersigned in obedience to your order dated Technologies of Technologies the opinion of the undersigned the proposed improvement should be granted. The width to which said improvement should be opened is feet. An accurate survey and plat, and an accurate and detailed description of each tract of land which the undersigned County Engineer believes will meessary to be taken in the event the proposed improvement be made, together with the name of each owner, accompany this report and are made		Tre	p 826	
IN THE MATTER OF THE County Engineer's Office, Second County, Ohio 100,000,000,000 The Undersigned in obstiences of Belmont County, Ohio: 1930, proceeded on the 24 The undersigned in obstience to your order dated 100,000,000,000,000 The undersigned in obstience to your order dated 100,000,000,000,000,000,000,000,000,000	Wm. Lilienthal & Sons. Cambridge, O3044-D	SP 208		II
Image: State in the event the proposed The undersigned recommends the j		REPORT OF COUN	TY ENGINEER	
The undersigned recommends the f 1	IN THE	MATTER OF THE	County Engineer's Office,	
PLOADE HOME the Board of County Commissioners of Belmont County, Ohio: The undersigned in obedience to your order dated 100. 25 (a) 1920., proceeded on the 26 (a) 1920., to make an accurate survey and plat of the Public Road proposed to be improved, and petitulty submits the following report: In the opinion of the undersigned the proposed improvement should be granted. The width to which said improvement should be opened is feet. An accurate survey and plat, and an accurate and detailed description of each tract of land which the undersigned County Engineer believes will necessary to be taken in the event the proposed improvement be made, together with the name of each awner, accompany this report and are made art thereof. An accurate and datailed description of the proposed improvement describing therein the center line and right of way lines follows: Sum accurate and datailed description of the proposed improvement describing therein the center line and right of way lines follows: Sum accurate and datailed description of the proposed improvement describing therein the center line and right of way lines follows: Sum accurate and datailed description of the proposed improvement describing therein the center line and right of way lines follows: Sum accurate and datailed description of the proposed improvement descripting the accurate and right of way lines foll			Belmont County, Ohio	
The undersigned in obedience to your order dated 1 , 25 , 1920 , proceeded on the 26 r of 1 , 1920 , to make an accurate survey and plat of the Public Road proposed to be improved, and pectfully submits the following report: In the opinion of the undersigned the proposed improvement should $be granted$. The width to which said improvement should be opened is 60 [set] An accurate survey and plat, and an accurate and detailed description of each tract of land which the undersigned County Engineer believes will necessary to be taken in the event the proposed improvement be made, together with the name of each owner, accompany this report and are made at thereoj. An accurate and detailed description of the proposed improvement describing therein the center line and right of way lines follows: 500 - 500 - 500 100 - 510 - 510 - 510 100 - 5	T.R. 178 T	Public Road	7-2-27	, 1980
The undersigned recommends the f r of				
The undersigned recommends the f becifully submits the following report: In the opinion of the undersigned the proposed improvement should be granted. The undersigned recommends the f be opinion of the undersigned the proposed improvement should be granted. The undersigned recommends the f be opinion of the undersigned the proposed improvement should be granted. The undersigned recommends the f				
The width to which said improvement should be opened is feet. An accurate survey and plat, and an accurate and detailed description of each tract of land which the undersigned County Engineer believes will necessary to be taken in the event the proposed improvement be made, together with the name of each owner, accompany this report and are made at thereof. An accurate and detailed description of the proposed improvement describing therein the center line and right of way lines follows: S = S = S = S = S = S = S = S = S = S =	0		e survey and plat of the Public Road proposed to	be improved, and
An accurate survey and plat, and an accurate and detailed description of each tract of land which the undersigned County Engineer believes will necessary to be taken in the event the proposed improvement be made, together with the name of each owner, accompany this report and are made at thereof. An accurate and detailed description of the proposed improvement describing therein the center line and right of way lines follows: Survey Survey Su	In the opinion of the unders	igned the proposed improvement should	be granted.	
necessary to be taken in the event the proposed improvement be made, together with the name of each owner, accompany this report and are made at hereof. An accurate and detailed description of the proposed improvement describing therein the center line and right of way lines follows: S=20000000	The width to which said im	provement should be opened is	feet.	
The undersigned recommends the f	An accurate survey and pla	ıt, and an accurate and detailed description of	each tract of land which the undersigned County En	gineer believes will
The undersigned recommends the f	pe necessary to be taken in the e	vent the proposed improvement be made, togeth	er with the name of each owner, accompany this re	port and are made
The undersigned recommends the f	e part hereof.			
The undersigned recommends the f	An accurate and detailed de	scription of the proposed improvement describi	ng therein the center line and right of way lines fo	llows:
The undersigned recommends the f		See and	check toot	
The undersigned recommends the f				
The undersigned recommends the f		a and a second sec	a	
The undersigned recommends the f				
The undersigned recommends the f				
The undersigned recommends the f				
The undersigned recommends the f				
The undersigned recommends the f		10	active of the	
The undersigned recommends the f		SI. CLAIR	34	
The undersigned recommends the f				
The undersigned recommends the f				
		9 ALTERED 3	33	
	The undersigned recommon	is the t	2 in the	event the proposed
	-			com no propodu
	mproveniera ve graniea, 10-wil:	8 8 8	34	


LOCATION MAP SCALE I"= | MILE Fred 7. Bennett PE

RESOLUTION — GRANTING P	RODOSED IMPROVEMENT
ORDERING RE	CORD, ETC.
IN THE MATTER OF THE	Office of County Commissioners,
Jo Caisasianas + Craisasal	Belmont County, Ohio
T-278 Processio Rd.	
Public Road	
The Board of County Commissioners of Belmont County, Ohio, met in	
on the	
with the following members present:	t the office of
	N
Mr	vey, plat and detailed and accurate description as filed by the eded with the hearing of testimony bearing upon the necessity of against going forward with the proposed improvement by interest
WHEREAS, This day this matter came on to be heard on the report, sur Engineer, and said report having been read in open session, the Board proce improvement for the public convenience or welfare and offered either for or sons; and WHEREAS, Said Board has considered said report and all the testimony fore, be it RESOLVED, That said Board of County Commissioners do find said impr RESOLVED and determined to proceed with said improvement only upo as this Board may deem reasonable and just be paid by the landowners owni On failure of such benefited landowners to pay such compensation and dam of	vey, plat and detailed and accurate description as filed by the eded with the hearing of testimony bearing upon the necessity of a against going forward with the proposed improvement by interest offered, and all the facts and conditions pertaining to said matter ovement will serve the public convenience and welfare; and be it in the condition that the compensation and damages or such part ing lands within the vicinity who will be benifited by the improv- nages as may be adjudged against them by the
WHEREAS, This day this matter came on to be heard on the report, sur Engineer, and said report having been read in open session, the Board proce improvement for the public convenience or welfare and offered either for or sons; and WHEREAS, Said Board has considered said report and all the testimony fore, be it RESOLVED, That said Board of County Commissioners do find said impro- RESOLVED and determined to proceed with said improvement only upo as this Board nay deem reasonable and just be paid by the landowners owni On failure of such benefited landowners to pay such compensation and dar of	vey, plat and detailed and accurate description as filed by the eded with the hearing of testimony bearing upon the necessity of a gainst going forward with the proposed improvement by interest offered, and all the facts and conditions pertaining to said matter ovement will serve the public convenience and welfare; and be it in the condition that the compensation and damages or such part ing lands within the vicinity who will be benifited by the improv- nages as may be adjudged against them by the that said proposed improvement be abandoned. It is further order hedule setting forth the names if such benefited landowners, a per in and damages to be paid by the owner, or pwners, of each parcel in the condition that the compensation and damages or such part in and damages to be paid by the owner, or pwners, of each parcel in the condition that the compensation and damages or such part is lands within the vicinity who will be benefited landowners, a per in and damages to be paid by the owner, or pwners, of each parcel is the country Treasury. On failure of such benefited landowners day of
 WHEREAS, This day this matter came on to be heard on the report, sur Engineer, and said report having been read in open session, the Board proce improvement for the public convenience or welfare and offered either for or sons; and WHEREAS, Said Board has considered said report and all the testimony fore, be it RESOLVED, That said Board of County Commissioners do find said improvement only upon as this Board may deem reasonable and just be paid by the landowners ownit On failure of such benefited landowners to pay such compensation and data of	wey, plat and detailed and accurate description as filed by the eded with the hearing of testimony bearing upon the necessity of a gainst going forward with the proposed improvement by interest offered, and all the facts and conditions pertaining to said matter ovement will serve the public convenience and welfare; and be it in the condition that the compensation and damages or such part- ing lands within the vicinity who will be benifited by the impro- ages as may be adjudged against them by the that said preposed improvement be abandoned. If is further order hedule setting forth the names if such benefited landowners, a per in and damages to be paid by the owner, or owners, of each parcel in the condition that the compensation and damages or such part is and damages to be paid by the owner, or owners, of each parcel is the condition that the compensation and damages or such part is and damages to be paid by the owner, or owners, of each parcel is the county Treasury. On failure of such benefited by the improv- tion of this Beard of County Commissioners that the improvement is a the County Treasury. On failure of such benefited landowners were a pertinent description of such land and a statement of the owners a pertinent description of such land and a statement of the owners a pertinent description of such land and a statement of the owners of such land, and be it further rt, survey, plat and detailed and accurate descriptions as filed rdered
 WHEREAS, This day this matter came on to be heard on the report, sur Engineer, and said report having been read in open session, the Board proce improvement for the public convenience or welfare and offered either for or sons; and WHEREAS, Said Board has considered said report and all the testimony fore, be it RESOLVED, That said Board of County Commissioners do find said impr <u>RESOLVED</u>, That said Board of County Commissioners do find said impr <u>RESOLVED</u>, That said Board of County Commissioners do find said impr <u>RESOLVED</u>, and determined to proceed with said improvement only appendent of such benefied landowners to pay such compensation and data of a statement of the amount of such land and a statement of the amount of such compensation and a statement of the amount of such compensation and a statement of the amount of such compensation and the balance, if any, be paid out of the County Tredsury, it being the opin sufficient importance to cause all compensation and damages to be paid from such compensation and damages as may be adjudged against them by the landow from such compensation and damages to be paid by the bandoned. It is for the accompanying schedule setting forth the names of such benefited landow for the county Tredsury, it being the opin sufficient importance to cause all compensation and damages to be paid from such compensation and damages to be paid by the opin sufficient importance to cause all compensation and damages to be paid from such compensation and damages to be paid by the opin sufficient importance to cause all compensation and defined in said report and and accompanying schedule setting forth the names of such benefited landow of such compensation and damages to be paid by the opin for the said to proceed improvement be abandoned. It is for the same proceed with said improvement as set forth and defined in said reported to the there opin the said to add the same is hereby granted and said road is hereby of the time with; and be it further 	wey, plat and detailed and accurate description as filed by the eded with the hearing of testimony bearing upon the necessity of against going forward with the proposed improvement by interest offered, and all the facts and conditions pertaining to said matter ovement will serve the public convenience and welfare; and be it in the condition that the compensation and damages or such part- ing lands within the vicinity who will be benifited by the improv- nages as may be adjudged against them by the that said proposed improvement be abandoned. It is further order hedule setting forth the names if such benefited landowners, a per in and damages to be paid by the owner, or pwners, of each parcel in the condition that the compensation and damages or such part in lands within the vicinity who will be benefited landowners, a per in and damages to be paid by the owner, or pwners, of each parcel in the condition that the compensation and damages or such part in lands within the vicinity who will be benefited by the improv- tion of this Beard of County Commissioners that the improvement is in the County Treasury. On failure of such benefited landowners were a pertinent description of such land and a statement of the ordered that there be included in this order and made a part mers a pertinent description of such land and a statement of the ordered <u>such land</u> , and be it farther rt, survey, plat and detailed and accurate descriptions as filed indered <u>such land</u> , and statement of is ordered <u>such land</u> and statement of the such such land statement of the such such land, and a statement of the such such land, and detailed and accurate descriptions as filed indered <u>such land</u> and state and accurate descriptions as filed and accurate the such such such such such such such such

449

and be it further

RESOLVED, That the County Engineer be and he is hereby directed to cause a record of the proceedings, including the survey and plat and accurate and detailed description of said proposed improvement, to be forthwith entered in the proper road records of said County; and be it further RESOLVED, That the County Engineer proceed to acquire the necessary right-of-way in accordance with Sections 163.01 to 163.32 inclusive, of the Revised Code.



1	
1 1	
-	
	J()

	UTION — ORD ER 563.01 R.C.	TO ROAD (Open or Close)	
IN THE MATTER OF THE		Office of County Commission Belmont County, Ohio	ers,
Public Road			
The Board of County Commissioners of			County, Ohio, met
(Regular or Special)		day of	, 19,
the office of	with	h the following members present:	
Mr	тоі	ved the adoption of the following Resolution:	
WHEREAS, At least ten days have elapsed since	the final order of the bo	pard in the matter of this improvement, and	
WHEREAS, No person, firm or corporation inter- erefore, be it	ested, has effected an a	ppeal from our orders in the matter of the abo	ove named improvement,
RESOLVED, That it is hereby ordered that the particular the particular of the particular terms of t	roceedings be recorded a	ns provided by law, and that said road be 1	
, a	s order heretofore, made	on our journal of the date of	, 19,
d a copy of this resolution be forwarded to the			

