
Imp. 953
----------

Wm. Lilienthal & Sons. Cambridge. O3044-A SP 208	
PUBLIC ROAD	PETITION
Belmont C	ounty, Ohio, Jan. 24, 1991
To the Honorable Board of County Commissioners of Belmont County, C	)hio:
The undersigned petitioners, freeholders of said County residing in the v	vicinity of the proposed improvement hereinafter described, respectfully
represent that the public convenience and welfare require the	ating
of a portion of T.R. 20	a Public Road on the line hereinafter described, and make
application to you to institute and order proper proceedings in the premises,	for <u>Nacating</u>
such road, the same not being a road on the State Highway System.	
The following is the general route and termini of said road:	
Beginning at	
<b>Beginning at</b> the intersection of Tow in Somerset Section 14, T-7, R-6, to a point .3	nship Road 21 and Township Road 20 25 miles North of the intersection of
Township Road 20 and Township Road 728 in Some	
Relmont County Obio being approximately .55 r	niles.
Dated thisday of	, A. D. 19
PETITIONERS' NAMES	TAXING DISTRICT OF COUNTY IN WHICH PETITIONER OWNS REAL ESTATE
Thomas & Collemia. I Som	enset. Tup. BACNESULLIE, OHIO
Corniell Stenhen Im	33383

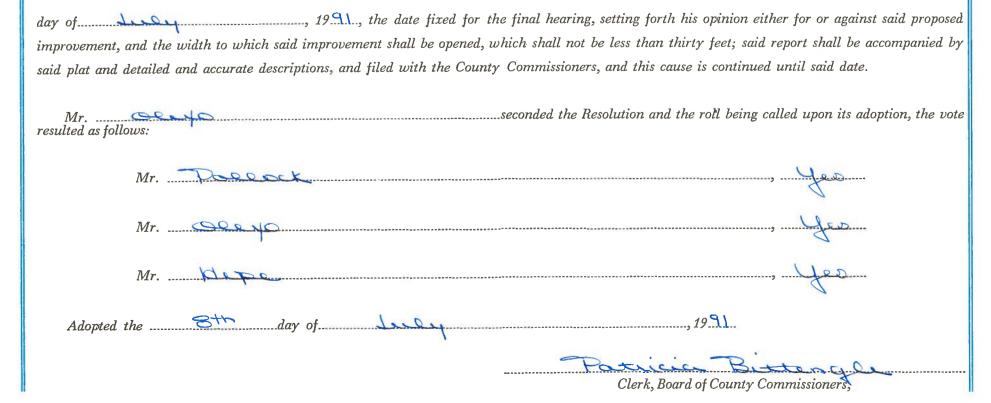
ZII

Comiell Senten 7 RJ 2 merset Tim Barnesmille. Minet Jup. Barnesmille. Maurice Mithe limen Somerset Trop Notling ana M Comerset Fire, 35135 Rocking AD 5-7907 State Rte 82 Tim Pin willord miller 36381 Park Jenne Ked Barneaulle Richard Miller 31981 Rock River Rd Barrow D. nel Q 563 81 Pork Pron 20 Bunemille odio Inana's malle Weley miller 36381 Roch Georg Rol. Bonundle the 35843 Rock River Rd. Linesolin Ohio nona Inherat rheis 34888 Rock River Rd year 'e; 1 homas & miller 34562 Rock Riner Rd Jeuslem uo

Imp.	953	
Wm. Lili	litenthal & Sons, Cambridge, O3044-B SP දෙනාන්තු 208	
	RESOLUTION — FIXING TIME AND PLACE OF VIEW AND OF FINAL HEARING AND NOTICE THEREOF ON PUBLIC ROAD PETITION	
	IN THE MATTER OF THE Office of County Commissioners,	
	cating a portion of T.R. 20 Belmont County, Ohio Public Road.	
	ned for by	
	he Board of County Commisioners of Belmont County, Ohio, met in	
	12th day of, 1991., at the office of	
with the	he following members present:	
	mr. Hepe	
	Mr. Olexo	
Mr.	<u>Olexo</u> moved the adoption of the following Resolution:	
W	'HEREAS, A Petition signed by at least twelve freeholders of the County residing in the vicinity of the proposed improvement has been pre-	
sented t	to this Board of County Commissioners requesting said Board to	
**********	a Public Road as described therein; therefore, be it	
RE	ESOLVED, That the <u>Sth</u> day of <u>July</u> , <u>1991</u> , at <u>1:30</u> o'clock <u>P</u> .M., be fixed as the date when	
we will	l view the proposed improvement, on which date we will meet at	
	over the line of said proposed improvement; and be it further	
	ESOLVED, That the date for day of day of date for	
	hearing thereof, which hearing will be at the office of the Board; and be it further	
	ESOLVED, That the Clerk of this Board be and	
a nawen	paper published and having general circulation in the Counter which acid notice shall also state built also to the theory of the	




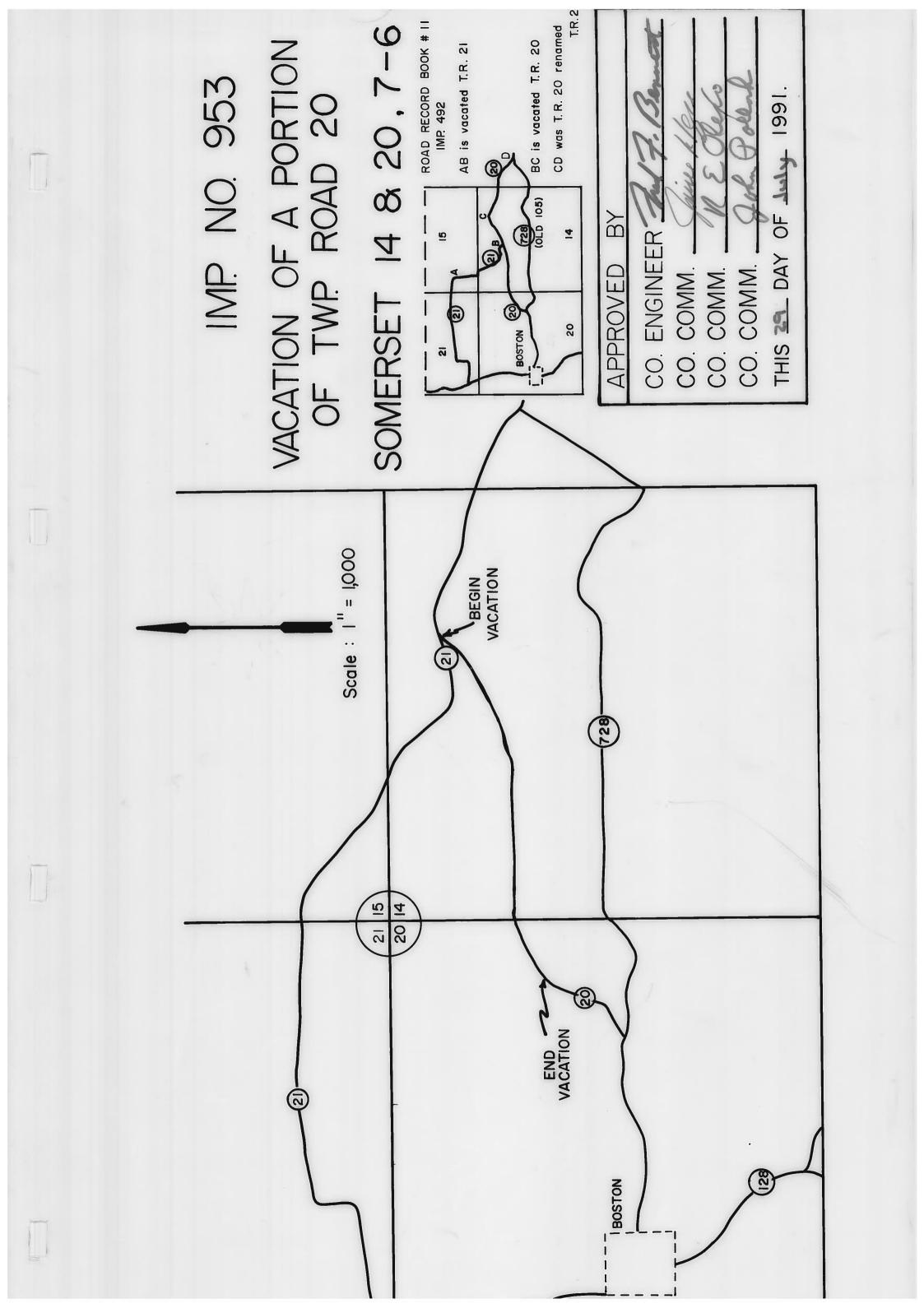
 Imp. 953
 Wm. Litienthal & Sons, Cambridge, O3044-C SP and a 208
RESOLUTION — UPON VIEW OF PROPOSED IMPROVEMENT ORDER TO COUNTY ENGINEER
IN THE MATTER OF THE Uncerted a pointing of T.R. 20 Belmont County, Ohio Public Road
The Board of County Commissioners of Belmont County, Ohio, met in
on the day of, 1991, at the office of
with the following members present:
mus Idepe
mas Pollock
ma Olegyo
Mr. <u>Poeeock</u> moved the adoption of the following Resolution:
WHEREAS, On the
RESOLVED, That we do find and consider said improvement of sufficient public importance to instruct the County Engineer to make an accurate survey and plat of the same, and furnish an accurate and detailed description of the proposed improvement describing the center line and right of way lines thereof.
Said County Engineer shall also furnish an accurate and detailed description of each tract of land which he believes will be necessary to be taken in the event the proposed improvement be made, together with the name of each owner.
Said County Engineer shall also, at the time of making such survey, set stakes at the termini of each right of way line and at all angles between such termini, and at sufficient other points on the right of way lines so that the bounds of the proposed improvement may be discernible to property owners and other interested persons; and be it further
RESOLVED, That the said County Engineer be and he is hereby directed to make a report in writing to this Board, on or before the

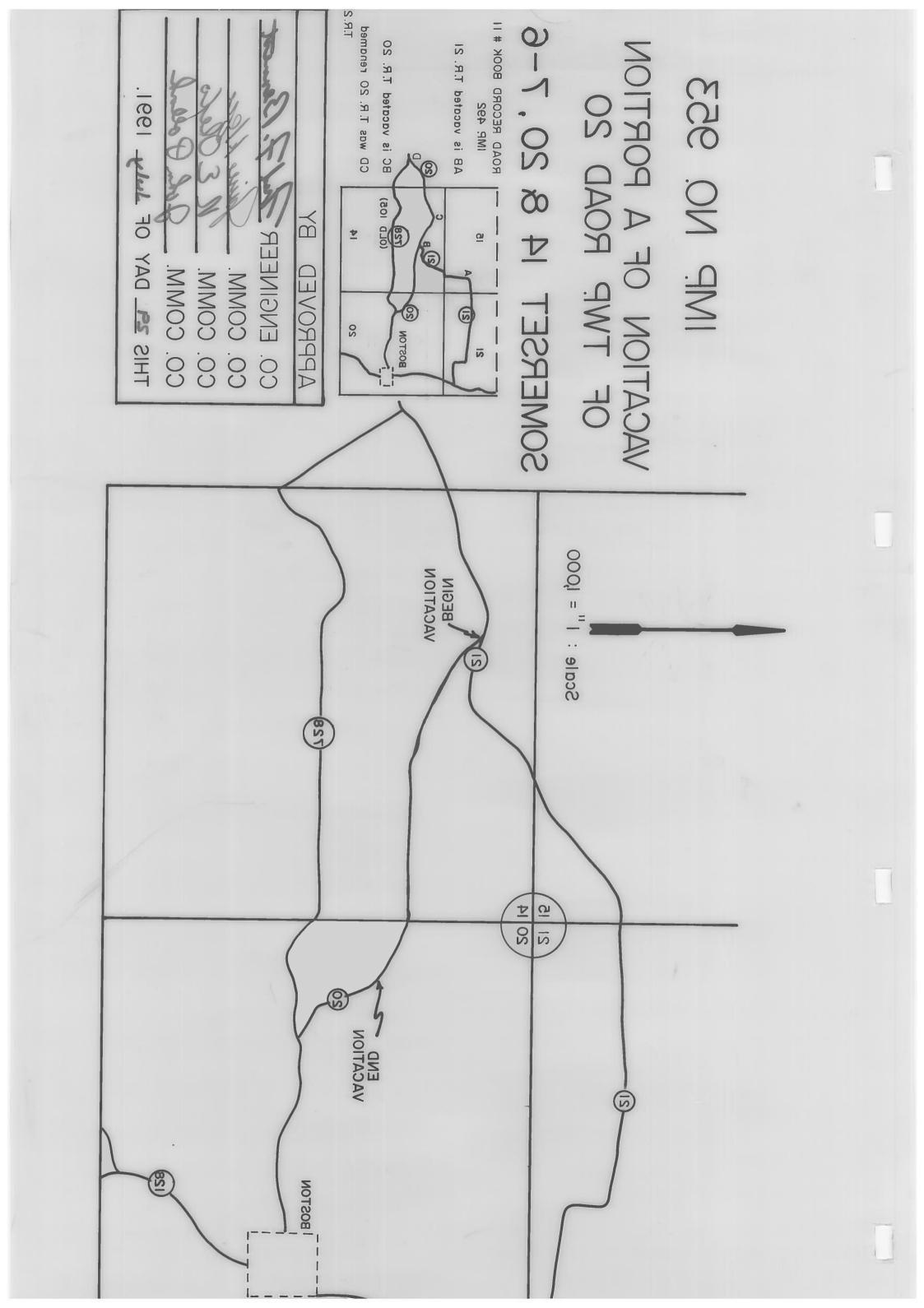


Wm Illianthal & Same Cambridge O 2011 D 50 000 000	
Wm. Lilienthal & Sons, Cambridge, O.–3044-D SP 208	
<b>REPORT OF COUNTY E</b>	NGINEER
IN THE MATTER OF THE	County Engineer's Office,
Vacating a portion of T.R. 20	Belmont County, Ohio
Vacating a portion of T.P. 20 Somerset	<u>Lasley 10</u> , 19.91
Public Road	
to the Board of County Commissioners of Belmont County, Ohio:	
The undersigned in obedience to your order dated	, 1991., proceeded on the
ay of, 19.91, to make an accurate surve	
espectfully submits the following report:	
In the opinion of the undersigned the proposed improvement should	be granted.
The width to which said improvement should be opened is	jeet.
An accurate survey and plat, and an accurate and detailed description of each tr	
e necessary to be taken in the event the proposed improvement be made, together with	
part hereof.	
An accurate and detailed description of the proposed improvement describing ther	ein the center line and right of way lines follows:
" See attached p	lat.

improvement be granted, to-wit:







	IG PROPOSED IMPROVEMENT	
ORDERING RECORD, ETC.		
IN THE MATTER OF THE	Office of County Commissioners,	
Vacating a partial of T.R 20	Belmont County, Ohio	
Somerset		
Public Road	}	
	•	
The Board of County Commissioners of Belmont County, Ohio, me	et in soguear	
on the	Al., at the office ofthe commissioners	
and na following monitori o procenti		
	agebt carr	
	mas Pollock	
	area con	
Mr. Possex	moved the adoption of the following Resolution:	
WHEREAS, This day this matter came on to be heard on the repo	ort, survey, plat and detailed and accurate description as filed by the	
	proceeded with the hearing of testimony bearing upon the necessity of t	
improvement for the public convenience or weifare and offered either f sons; and	for or against going forward with the proposed improvement by interest	
WHEREAS, Said Board has considered said report and all the test	timony offered, and all the facts and conditions pertaining to said matter,	
fore, be it BESOLVED. That said Board of County Commissioners do find said	d improvement will serve the public convenience and welfare; and be it	
DECOLVED and determined to proceed with said improvement on	by upon the condition that the compensation and damages or such part s owning lands within the vicinity who will be benifited by the improv	
On failure of such benefited landowners to pay such compensation an	nd damages as may be adjudged against them by the	
of 19 it is hereby deterr	nined that said proposed improvement be abandoned. It is further order ing schedule setting forth the names if such benefited landowners, a pe	
description of such land and a statement of the amount of such compe	meation and dumages to be paid by the owner, or owners, of each parcel	
RESOLVED and determined to proceed with said improvement on	ly upon the condition that the compensation and damages or such part	
as this Board may deem reasonable and just be paid by the landowners	s owning lands within the vicinity who will be benefited by the improv	
cufficient importance to same all compensation and damages to be pair	e opinion of this Board of County Commissioners that the improvement i id from the County Treasury. On failure of such henefited landsumers	
such compensation and damages as may be adjudged against them by th	day of	
it is harshy determined that said proposed improvement he abandoned	It is further ordered that there be included in this order and made a par landowners, a pertinent description of such land and a statement of the	
the accompanying schedule setting for it the hamos of such benefited	of each parcel of such land; and be it further	
RESOLVED. That said improvement as set forth and defined in said	id report, survey, plat and detailed and accurate descriptions as filed	
County Engineer be and the same is hereby granted and said road is he	reby ordered	
feet in width; and be it further BESOLVED and determined to proceed with said improvement an	nd the same is hereby granted and said road is ordered	
	re and it is hereby ordered that an accurate and detailed description	
modifications and changes be entered and formal		
modifications and changes be oncorou on our courtains		

a bo it far the RESOLVED, That the County Engineer be and he is hereby directed to cause a record of the proceedings, including the survey and plat and accurate and detailed description of said proposed improvement, to be forthwith entered in the proper road records of said County; and he it funct RECEIVED, That the County Engineer proceed to acquire the necessary right of way in accordance with Sections 163.01 to 163.32 in 1 Daviand Code Mr. \_\_\_\_\_\_\_seconded the Resolution and the roll being called upon its adoption the vote resulted as follows: Mr. Poceack, yes Mr. \_\_\_\_\_\_ Mr. Hepe Adopted the \_\_\_\_\_ day of \_\_\_\_\_ 1991. Patricia Bittenges Clerk, Board of County Commissioners,

Wm. Lilienthal & Sons, Cambridge, O3044-F SP 208	
RESOLUTION — ORDER TOROAD Sec. 5563.01 R.C. (Open or Close)	
IN THE MATTER OF THE	
Somes Six Public Road	
The Board of County Commissioners of	Countγ, Ohio, met
	at day of
tt the office of	
	egett and
	DE OPENO
Mr. Pagescock	moved the adoption of the following Resolution:
WHEREAS, At least ten days have elapsed since the final or	rder of the board in the matter of this improvement, and
WHEREAS, No person, firm or corporation interested, has a herefore, be it	effected an appeal from our orders in the matter of the above named improvement,
	be recorded as provided by law, and that said road be 1
	etofore, made on our journal of the date of
and a copy of this resolution be forwarded to the	Township Trustees.

resulted as follows: Mr. Lind Klape Mr. PE 00040 , Yes Mr. Jan Rossock yes Clerk, Board of County Commissioners. Balmont County, Ohio