Imp. 949

	PUE	IC ROAD PETITION	
	Beamon	County, Ohio, me	
To the Honor	rable Board of County Commissioners of Beln	3	Q
The unde	rsigned petitioners, freeholders of said County re	ding in the vicinity of the proposed improvement hereing	ıfter described, respectfully
represent that	the public convenience and welfare require the.	Vacating	
of	sal ai juaceo Damoran	a Public Road on the line herei	inafter described, and make
application to	you to institute and order proper proceedings in	he premises, for Scating	
such road, the	same not being a road on the State Highway Sy	n.	
The follow	wing is the general route and termini of said roa		
Beginning	g at		
	recorded in Volume J, Page 53 easterly approximately 165.0 thence Southeasterly 20.0 ft. westerly approximately 165.0 thence northwesterly 20.0 ft and place of beginning. Jaco Section 2, T-6, R-4 in Belmon	west corner of lot 100 in Jacobsburg, , Belmont County Recorder's Office, to the to the Southeast corner of lot 100 to the Northeast corner of Lot 99 the the to the Northwest corner of Lot 99, to the Southwest corner of lot 100 sburg is located in Smith Township, County, Ohio.	hence
Dated th	isdaγ of	, A. D. 19	.
	PETITIONERS' NAMES	TAXING DISTRICT OF COUNTY PETITIONER OWNS REAL	
	the section of the se		43432
	1 Karen Stocey	60370 Ramsey Ridge Rd Jacob	slurg Of
	2 Fichard W. Stacey 3 Phillip P. Hines 4 that Hines 5 Deorge a laws 6 Data Owis 7 Quelyn M. Leaken 8 Joseph R. Mesham Welfred D. Wherton	e options out of the language of the contract of the section of the language of the language of the language of) '
	16 Dhis Dr. R. Yl harton	10557 mainst. Jacob line	02 43 33

RESOLUTION — FIXING TIME AND PLACE OF VIEW AND OF FINAL HEARING AND NOTICE THEREOF ON PUBLIC ROAD PETITION

IN THE MATTER OF THE	Office of County Commissioners,			
Vacating and unnamed assay				
Public Road.				
Petitioned for by Stocky				
and others.				
The Roard of County Commissioners of Palmont County Ohio west in				
	session			
on the 21st day of				
with the following members present:				
	PE opens			
	11 masik 10			
	Lim Kepe			
Mr. Hapa	noved the adoption of the following Resolution:			
WHEREAS, A Petition signed by at least twelve freeholders of the County residing in the vicinity of the proposed improvement has been pre-				
sented to this Board of County Commissioners requesting said Board to	years beneard and assess			
a Public Road as de	escribed therein: therefore he it			
a Public Road as described therein; therefore, be it				
RESOLVED, That the day of day of	, 1990, at 1:30 o'clock P.M., be fixed as the date when			
we will view the proposed improvement, on which date we will meet at	to site			
and go over the line of said proposed improvement; and be it further				
RESOLVED, That the day of day of				
a final hearing thereof, which hearing will be at the office of the Board; and	be it further			
RESOLVED, That the Clerk of this Board be andhe is hereby directed to give notice of the time and place for both such view and hearing				
by publication once a week for two consecutive weeks in the	a Landar			
a newspaper published and having general circulation in the County, which said notice shall also state briefly the character of said proposed improve-				
ment.				
Mrse	econded the Resolution and the roll being called upon its adoption, the vote			
resulted as follows:				
Mr. Hara	, Les			
Mr. masik				
Mr. Ceryo				
Adopted the 215t day of				

RESOLUTION—UPON VIEW OF PROPOSED IMPROVEMENT ORDER TO COUNTY ENGINEER

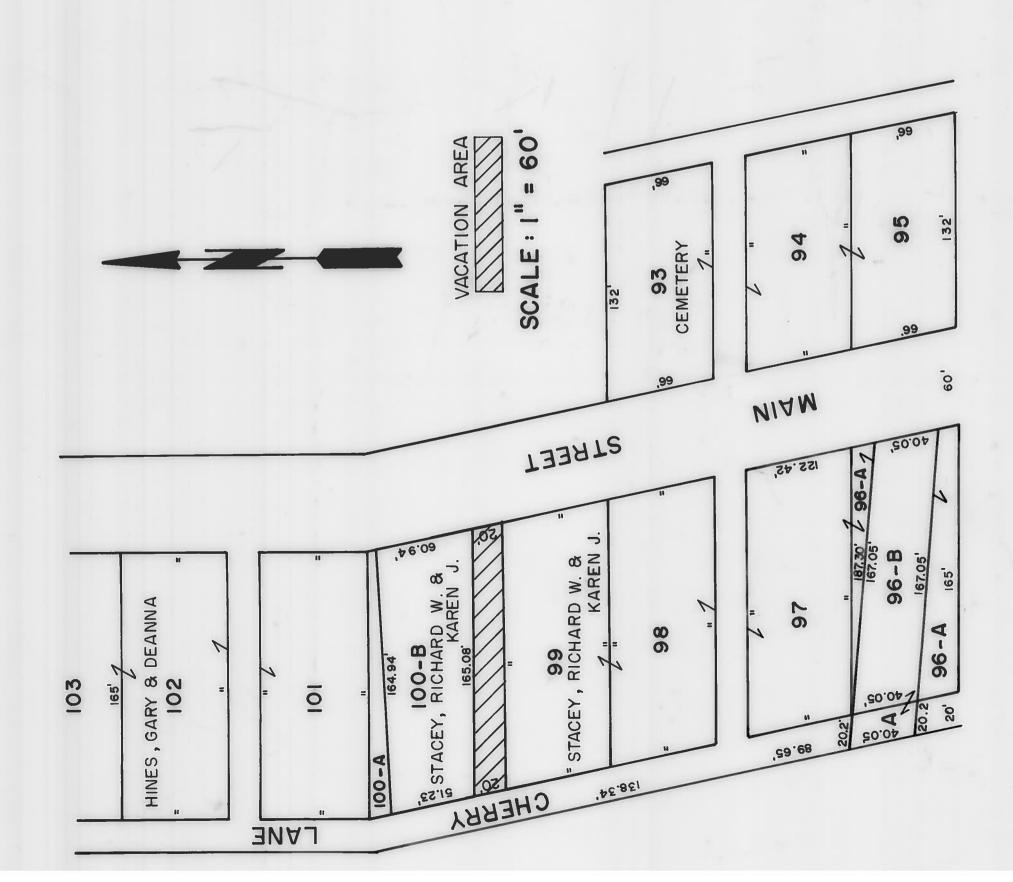
IN THE MATTER OF THE	Office of County Commissioners,			
Lacabsburg	Belmont County, Ohio			
Public Road				
The Board of County Commissioners of Belmont County, Ohio, met in-	session			
on the				
with the following members present:				
	DE Oeuro			
	L. L. Masix, L.			
Mr	moved the adoption of the following Resolution:			
	, 19.90, the time heretofore fixed for view of the			
proposed improvement, we, the Board of County Commissioners having jury and made personal view of the proposed route and termini thereof, and af				
pertaining thereto; therefore, be it	ter full investigation and the constact attorn of all the facts and constacts.			
For animal grant of the state o				
	cient public importance to instruct the County Engineer to make an accurate			
survey and plat of the same, and furnish an accurate and detailed descriptio	n of the proposed improvement describing the center line and right of way			
lines thereof.				
Said County Engineer shall also furnish an accurate and detailed desc	rivtion of each tract of land which he believes will be necessary to be taken			
Said County Engineer shall also furnish an accurate and detailed description of each tract of land which he believes will be necessary to be taken in the event the proposed improvement be made, together with the name of each owner.				
	et stakes at the termini of each right of way line and at all angles between			
	t the bounds of the proposed improvement may be discernible to property			
owners and other interested persons; and be it further				
RESOLVED, That the said County Engineer be and he is hereby direct	sted to make a report in writing to this Board, on or before the			
	ne final hearing, setting forth his opinion either for or against said proposed			
improvement, and the width to which said improvement shall be opened, which shall not be less than thirty feet; said report shall be accompanied by				
said plat and detailed and accurate descriptions, and filed with the County Commissioners, and this cause is continued until said date.				
Mrresulted as follows:	seconded the Resolution and the roll being called upon its adoption, the vote			
·				
Mr. Marie Ma				
Mr. oeto, yes				
Mr,				
Adopted the				
Maria Varage				
	Clerk, Board of County Commissioners,			

Wm. Lilienthal & Sons, Cambridge, O.—3044-D SP 208


REPORT OF COUNTY ENGINEER

IN THE MATTER OF THE	County Engineer's Office,			
Dascoving and unraved assey	Belmont County, Ohio			
Public Road	18 ,1990			
To the Board of County Commissioners of Belmont County, Ohio:				
The undersigned in obedience to your order dated				
day of, 1990, to make an accurate survey and plat of the Public Road proposed to be improved, and				
respectfully submits the following report:				
In the opinion of the undersigned the proposed improvement shouldbe granted.				
The width to which said improvement should be opened isfeet.				
An accurate survey and plat, and an accurate and detailed description of each tract of land which the undersigned County Engineer believes will				
be necessary to be taken in the event the proposed improvement be made, together with the name of each owner, accompany this report and are made				
Ca part hersof.				
An accurate and detailed description of the proposed improvement describing therein the center line and right of way lines follows:				
" See contacted post"				


The undersigned recommends the following changes in the proposed improvement which in his judgment should be made in the event the proposed improvement be granted, to-wit:

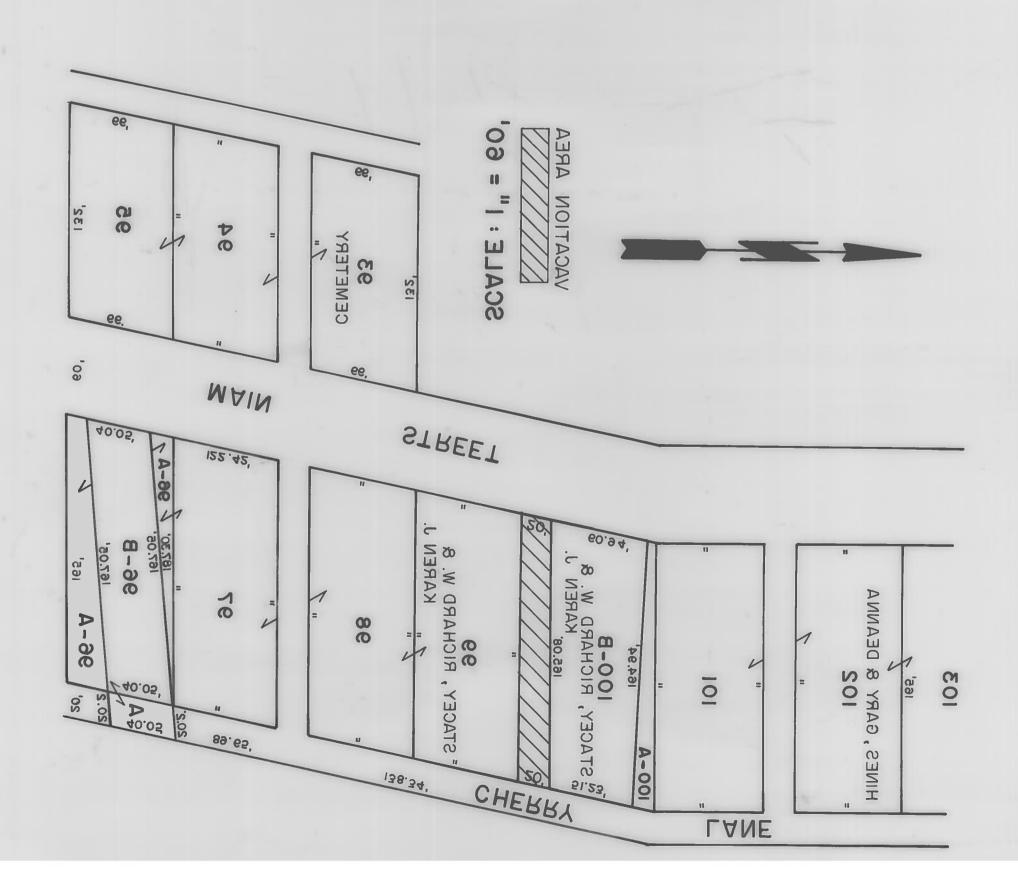


ALLEY VACATION IN JACOBSBURG
DEED RECORD VOL. J PG. 536
SMITH TWP., SEC. 2, T. 6, R. 4
BELMONT COUNTY, OHIO
FRED F. BENNETT, CO. ENGINEER
FOR VAC., SEE DEED VOL. 664 PG. 43/



This II Day of Jeeg, , 1990





C 21

RESOLUTION — GRANTING PROPOSED IMPROVEMENT ORDERING RECORD, ETC.

IN THE MATTER OF THE	Office of County Commissioners,			
Vacating and unraned access in	Belmont County, Ohio			
Jucababine				
Public Road				
	session			
on the				
,	PE Ocupo			
	11 masik, LD			
	Lin Higgs			
Mr. mask	moved the adoption of the following Resolution:			
WHEREAS, This day this matter came on to be heard on the report, survey, plat and detailed and detaited day this matter came on to be heard on the report, survey, plat and detaited and detaited day this matter came on to be heard on the report, survey, plat and detaited and detaited day this matter came on to be heard on the report, survey, plat and detaited and detaited day detailed and detaited and deta				
	ony offered, and all the facts and conditions pertaining to said matter; there-			
fore, be it RESOLVED, That said Board of County Commissioners do find said im RESOLVED and determined to proceed with said improvement only we	aprovement will serve the public convenience and welfare; and be it further upon the condition that the compensation and damages or such part thereof uping lands within the vicinity who will be benifited by the improvement.			
as this Roard may deem reasonable and just be paid by the turnion to the	I would go more he adjudged against them be the			
of , 17 we hereby determine	solved ule setting to the description of the bonofited landwerters, a pertinent			
description of such land and a statement of the amount of such compensat	non and naminger in the part by the owner, or owners, of each part of			
RESOLVED and determined to proceed with said improvement only u	upon the condition that the compensation and damages or such part thereof wning lands within the vicinity who will be benefited by the improvement,			
as this Board may deem reasonable and just be paid by the talketerior and the bolonce, if any, be paid out of the County Treasury, it being the of	vining lands within the vicinity who will be venefited by the improvement, is not of vinion of this Board of County Commissioners that the improvement is not of row the County Treasury. On failure of such benefited landowners to pay			
	7			
it is horoby determined that said proposed improvement to anamanie	in a regiment description of such tand and a statement of the amount			
it is hereby determined that said proposed improvement as anatoment. The accompanying schedule setting forth the names of such benefited landowners, a perment description of such tand and a statement of the amount of such compensation and damages to be paid by the owner, or owners, of each parcel of such land, and be it further. RESOLVED. That said improvement as set forth and defined in said report, survey, plat and detailed and accurate descriptions as filed by the				
County Engineer be and the same is hereby granted and said road is hereby	y ordered			
Sect in width, and be it further RESOLVED and determined to proceed with said improvement and t	he same is hereby granted and said road is ordered.			
	it the following modifications and changes in the route and			
termini which in our judgment the public convenience and welfare require. modifications and changes he entered on our journal,	and it is hereby ordered that un assurate and detailed description of such			
	1 1			
and be it further	I to cause a record of the proceedings, including the survey and plat and accurate			
RESOLVED, That the County Engineer be and he is hereby directed and detailed description of said proposed improvement, to be forthwith en	ntered in the proper road records of said County; and be it further essary right-of-way in accordance with Sections 103.01 to 163.39 inclusive.			
the Revised Code.				
Mr	seconded the Resolution and the roll being called upon its adoption the voi			
resulted as follows:	yes.			
	yes,			
*Resput (Automotiv				
Mr				
Adopted the day of	mary Kapaska			
	Clerk, Board of County Commissioners,			

RESOLUTION — ORDER TO _____ROAD Sec. 5563.01 R.C. (Open or Close)

IN THE MATTER OF THE	Office of County Commissioners,			
Vacaring and unnamed				
Public Road	>			
	County, Ohio, met			
in session on the	day of			
at the office oftwo commissioners	with the following members present:			
	L. L. masik, L.			
	Lin Haga			
Mr. Map	moved the adoption of the following Resolution:			
WHEREAS, At least ten days have elapsed since the final order of the	e board in the matter of this improvement, and			
WHEREAS, No person, firm or corporation interested, has effected an appeal from our orders in the matter of the above named improvement, therefore, be it				
RESOLVED, That it is hereby ordered that the proceedings be recorded as provided by law, and that said road be 1				
	ade on our journal of the date of			
and a copy of this resolution be forwarded to the	Township Trustees.			
Mr, se	econded the Resolution and the roll being called upon its adoption the vote			
resulted as follows:				
Mr. Mr .	, Yes			
Mr. masik	, Les			
7.4				
Adopted theday of	,19.90			
y ¹	Clerk, Board of County Commissioners.			
	Baamant County, Ohio			