
	Belmont County, Ohio, Oct 26, 19
	ard of County Commissioners of Belmont County, Ohio:
The undersigned p	
	petitioners, freeholders of said County residing in the vicinity of the proposed improvement hereinafter described, respect
represent that the publ	ic convenience and welfare require the Nacating
of wheelin	a Public Road on the line hereinafter described, and n
application to you to in	nstitute and order proper proceedings in the premises, for
such road, the same not	t being a road on the State Highway System.
The following is th	he general route and termini of said road:
Beginning at	
520	The following is the general route and termini of said road:
-	Beginning at the intersection of the North line of Section No. 27 (North Boundary
.5. °	of Belmont County) and Wheeling Township Road No. 137, said beginning point
	situated in Section 27, Wheeling Township, Belmont County, Ohio.
	Thence from place of beginning in a Southerly direction with the centerline
	of Wheeling Township Road No. 137 for a distance of 2,600 feet, more or less,
	(0.49 mi.) to the terminus of Wheeling Township Road No. 137.

PETITIONERS' NAMES	TAXING DISTRICT OF COUNTY IN WHICH PETITIONER OWNS REAL ESTATE

TAXING DISTRICT OF COUNTY IN WHICH PETITIONER OWNS REAL ESTATE 11 . . PETITIONERS' NAMES Consolidation Coral Company -Jey Gerchan - Quilt π

Imp. 930	
Wm. Lilienthal & Sons, Cambridge, O. 3044-B SP 208	
RESOLUTION — FIXING TIME AND PLACE OF VIEW AND OF FINAL HEARING AND NOTICE THEREOF ON PUBLIC ROAD PETITION	
IN THE MATTER OF THE Office of County Commissioners, Decenting of Wheelmont County, Ohio	
Petitioned for by Jany Gerchow, Consol idation Cosel Co, and others.	
The Board of County Commisioners of Belmont County, Ohio, met in Regisser	
on the day of October, 1987., at the office of Commissioners	
ad Sangus 1.1 marek, 12	
PE ODIA	
Mr	
sented to this Board of County Commissioners requesting said Board to the second se	
RESOLVED, That the	
we will view the proposed improvement, on which date we will meet at	
and go over the line of said proposed improvement; and be it further RESOLVED, That the 23-ch day of 19.81, at 10.000'clockM., be fixed as the date for	
a final hearing thereof, which hearing will be at the office of the Board; and be it further	
RESOLVED, That the Clerk of this Board be andhe is hereby directed to give notice of the time and place for both such view and hearing	
by publication once a week for two consecutive weeks in the	

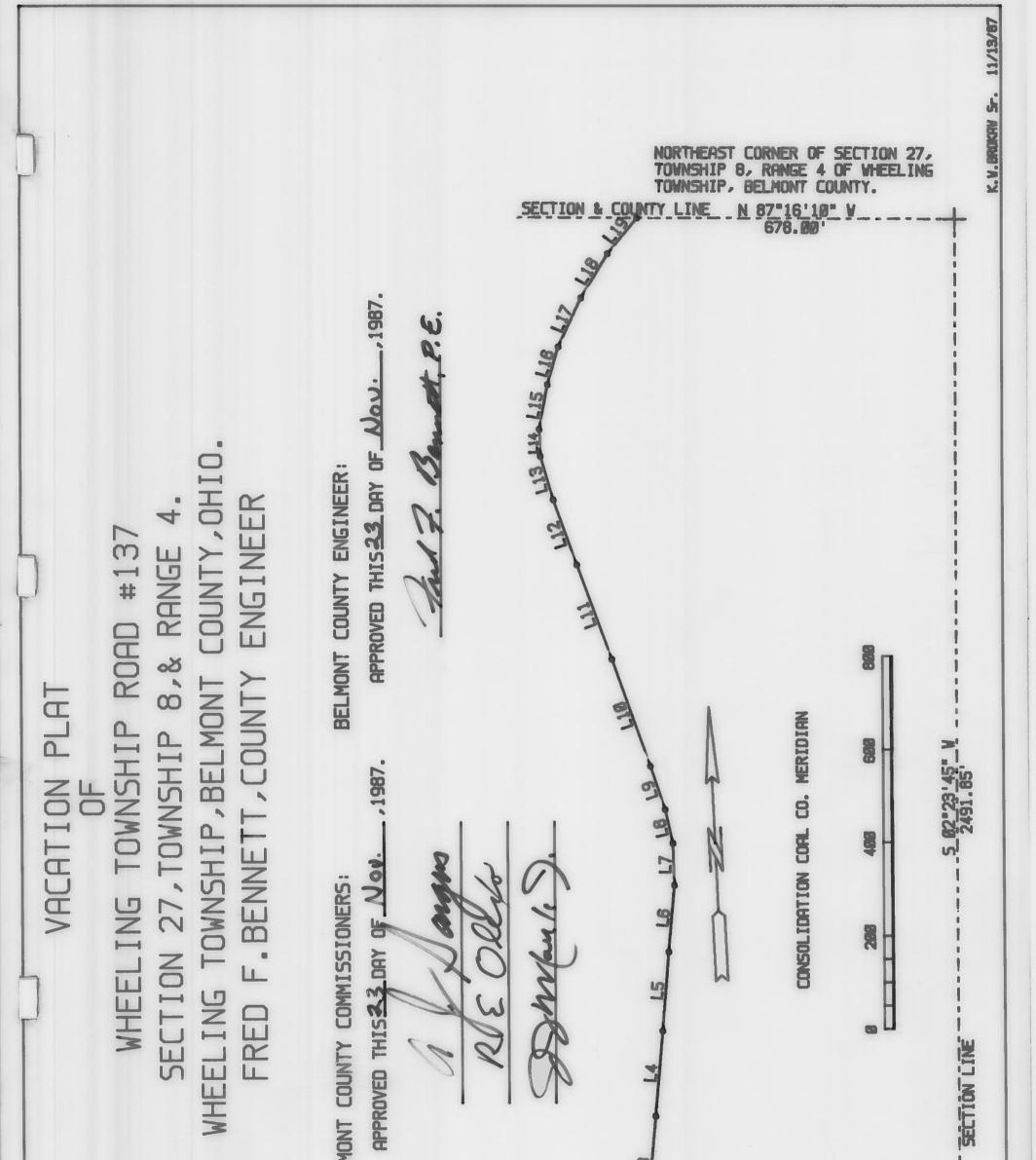


Wm. Litienthal & Sons, Cambridge, O3044-C SP 208	
RESOLUTION – UPON V	IEW OF PROPOSED IMPROVEMENT
	O COUNTY ENGINEER
IN THE MATTER OF THE	Office of County Commissioners,
Verenting Wheeling Township	Belmont County, Ohio
Public Road	
i ubic ribuu	
The Board of County Commissioners of Belmont County Obio	met in Racusar sessio
	* .
in the	1987, at the office of the command a constant
with the following members present:	
	Q.J. Sargus
	1.1 marik, Lo
	62747 L
Mr. Mr.	
proposed improvement, we, the Board of County Commissioners hav	ving jurisdiction in said matter, went upon the line of said proposed improveme
proposed improvement, we, the Board of County Commissioners hav and made personal view of the proposed route and termini thereof, pertaining thereto; therefore, be it	ving jurisdiction in said matter, went upon the line of said proposed improveme , and after full investigation and due consideration of all the facts and condition
proposed improvement, we, the Board of County Commissioners hav and made personal view of the proposed route and termini thereof, pertaining thereto; therefore, be it RESOLVED, That we do find and consider said improvement	ving jurisdiction in said matter, went upon the line of said proposed improveme , and after full investigation and due consideration of all the facts and conditio of sufficient public importance to instruct the County Engineer to make an accura
proposed improvement, we, the Board of County Commissioners hav and made personal view of the proposed route and termini thereof, pertaining thereto; therefore, be it RESOLVED, That we do find and consider said improvement survey and plat of the same, and furnish an accurate and detailed de	ving jurisdiction in said matter, went upon the line of said proposed improveme , and after full investigation and due consideration of all the facts and conditio of sufficient public importance to instruct the County Engineer to make an accura
proposed improvement, we, the Board of County Commissioners hav and made personal view of the proposed route and termini thereof, pertaining thereto; therefore, be it RESOLVED, That we do find and consider said improvement survey and plat of the same, and furnish an accurate and detailed de lines thereof.	ving jurisdiction in said matter, went upon the line of said proposed improveme , and after full investigation and due consideration of all the facts and conditio of sufficient public importance to instruct the County Engineer to make an accura escription of the proposed improvement describing the center line and right of we
proposed improvement, we, the Board of County Commissioners hav and made personal view of the proposed route and termini thereof, pertaining thereto; therefore, be it RESOLVED, That we do find and consider said improvement survey and plat of the same, and furnish an accurate and detailed de lines thereof. Said County Engineer shall also furnish an accurate and detail	ving jurisdiction in said matter, went upon the line of said proposed improvement, and after full investigation and due consideration of all the facts and condition of sufficient public importance to instruct the County Engineer to make an accura escription of the proposed improvement describing the center line and right of we description of each tract of land which he believes will be necessary to be take
proposed improvement, we, the Board of County Commissioners hav and made personal view of the proposed route and termini thereof, pertaining thereto; therefore, be it RESOLVED, That we do find and consider said improvement survey and plat of the same, and furnish an accurate and detailed de lines thereof. Said County Engineer shall also furnish an accurate and detail	ving jurisdiction in said matter, went upon the line of said proposed improvement, and after full investigation and due consideration of all the facts and condition of sufficient public importance to instruct the County Engineer to make an accura escription of the proposed improvement describing the center line and right of we description of each tract of land which he believes will be necessary to be take
proposed improvement, we, the Board of County Commissioners hav and made personal view of the proposed route and termini thereof, pertaining thereto; therefore, be it RESOLVED, That we do find and consider said improvement survey and plat of the same, and furnish an accurate and detailed de lines thereof. Said County Engineer shall also furnish an accurate and detail in the event the proposed improvement be made, together with the	ving jurisdiction in said matter, went upon the line of said proposed improvement, and after full investigation and due consideration of all the facts and condition of sufficient public importance to instruct the County Engineer to make an accura escription of the proposed improvement describing the center line and right of we ded description of each tract of land which he believes will be necessary to be take name of each owner.
proposed improvement, we, the Board of County Commissioners hav and made personal view of the proposed route and termini thereof, pertaining thereto; therefore, be it RESOLVED, That we do find and consider said improvement survey and plat of the same, and furnish an accurate and detailed de lines thereof. Said County Engineer shall also furnish an accurate and detail in the event the proposed improvement be made, together with the Said County Engineer shall also, at the time of making such su such termini, and at sufficient other points on the right of way line.	ving jurisdiction in said matter, went upon the line of said proposed improveme , and after full investigation and due consideration of all the facts and conditio of sufficient public importance to instruct the County Engineer to make an accura escription of the proposed improvement describing the center line and right of we ded description of each tract of land which he believes will be necessary to be tak name of each owner.
proposed improvement, we, the Board of County Commissioners hav and made personal view of the proposed route and termini thereof, pertaining thereto; therefore, be it RESOLVED, That we do find and consider said improvement survey and plat of the same, and furnish an accurate and detailed de lines thereof. Said County Engineer shall also furnish an accurate and detail in the event the proposed improvement be made, together with the Said County Engineer shall also, at the time of making such su such termini, and at sufficient other points on the right of way line.	ving jurisdiction in said matter, went upon the line of said proposed improveme , and after full investigation and due consideration of all the facts and conditio of sufficient public importance to instruct the County Engineer to make an accura escription of the proposed improvement describing the center line and right of we ded description of each tract of land which he believes will be necessary to be tak name of each owner.
proposed improvement, we, the Board of County Commissioners hav and made personal view of the proposed route and termini thereof, pertaining thereto; therefore, be it RESOLVED, That we do find and consider said improvement survey and plat of the same, and furnish an accurate and detailed de lines thereof. Said County Engineer shall also furnish an accurate and detail in the event the proposed improvement be made, together with the Said County Engineer shall also, at the time of making such su such termini, and at sufficient other points on the right of way lines owners and other interested persons; and be it further	wing jurisdiction in said matter, went upon the line of said proposed improvement, and after full investigation and due consideration of all the facts and condition of sufficient public importance to instruct the County Engineer to make an accurate escription of the proposed improvement describing the center line and right of we ded description of each tract of land which he believes will be necessary to be take name of each owner. urvey, set stakes at the termini of each right of way line and at all angles betwe es so that the bounds of the proposed improvement may be discernible to proper
proposed improvement, we, the Board of County Commissioners hav and made personal view of the proposed route and termini thereof, pertaining thereto; therefore, be it RESOLVED, That we do find and consider said improvement survey and plat of the same, and furnish an accurate and detailed de lines thereof. Said County Engineer shall also furnish an accurate and detail in the event the proposed improvement be made, together with the Said County Engineer shall also, at the time of making such su such termini, and at sufficient other points on the right of way line. owners and other interested persons; and be it further RESOLVED, That the said County Engineer be and he is hered	wing jurisdiction in said matter, went upon the line of said proposed improveme , and after full investigation and due consideration of all the facts and condition of sufficient public importance to instruct the County Engineer to make an accura escription of the proposed improvement describing the center line and right of we led description of each tract of land which he believes will be necessary to be tak name of each owner. urvey, set stakes at the termini of each right of way line and at all angles betwe es so that the bounds of the proposed improvement may be discernible to proper
proposed improvement, we, the Board of County Commissioners hav and made personal view of the proposed route and termini thereof, pertaining thereto; therefore, be it RESOLVED, That we do find and consider said improvement survey and plat of the same, and furnish an accurate and detailed de lines thereof. Said County Engineer shall also furnish an accurate and detail in the event the proposed improvement be made, together with the Said County Engineer shall also, at the time of making such su such termini, and at sufficient other points on the right of way line. owners and other interested persons; and be it further RESOLVED, That the said County Engineer be and he is hered day of	wing jurisdiction in said matter, went upon the line of said proposed improvement, and after full investigation and due consideration of all the facts and condition of sufficient public importance to instruct the County Engineer to make an accurate escription of the proposed improvement describing the center line and right of we will be description of each tract of land which he believes will be necessary to be take name of each owner. urvey, set stakes at the termini of each right of way line and at all angles betwee as so that the bounds of the proposed improvement may be discernible to proper why directed to make a report in writing to this Board, on or before the23.
proposed improvement, we, the Board of County Commissioners hav and made personal view of the proposed route and termini thereof, pertaining thereto; therefore, be it RESOLVED, That we do find and consider said improvement survey and plat of the same, and furnish an accurate and detailed de lines thereof. Said County Engineer shall also furnish an accurate and detail in the event the proposed improvement be made, together with the Said County Engineer shall also, at the time of making such su such termini, and at sufficient other points on the right of way line. owners and other interested persons; and be it further RESOLVED, That the said County Engineer be and he is hered day of	wing jurisdiction in said matter, went upon the line of said proposed improvement, and after full investigation and due consideration of all the facts and condition of sufficient public importance to instruct the County Engineer to make an accura escription of the proposed improvement describing the center line and right of we iled description of each tract of land which he believes will be necessary to be take name of each owner. urvey, set stakes at the termini of each right of way line and at all angles betwe es so that the bounds of the proposed improvement may be discernible to proper by directed to make a report in writing to this Board, on or before the23rd d for the final hearing, setting forth his opinion either for or against said propose
proposed improvement, we, the Board of County Commissioners hav and made personal view of the proposed route and termini thereof, pertaining thereto; therefore, be it RESOLVED, That we do find and consider said improvement survey and plat of the same, and furnish an accurate and detailed de lines thereof. Said County Engineer shall also furnish an accurate and detail in the event the proposed improvement be made, together with the Said County Engineer shall also, at the time of making such su such termini, and at sufficient other points on the right of way line owners and other interested persons; and be it further RESOLVED, That the said County Engineer be and he is hered day of	wing jurisdiction in said matter, went upon the line of said proposed improvement, and after full investigation and due consideration of all the facts and condition of sufficient public importance to instruct the County Engineer to make an accurate escription of the proposed improvement describing the center line and right of we led description of each tract of land which he believes will be necessary to be take name of each owner. urvey, set stakes at the termini of each right of way line and at all angles betwee es so that the bounds of the proposed improvement may be discernible to proper by directed to make a report in writing to this Board, on or before the
proposed improvement, we, the Board of County Commissioners hav and made personal view of the proposed route and termini thereof, pertaining thereto; therefore, be it RESOLVED, That we do find and consider said improvement survey and plat of the same, and furnish an accurate and detailed de lines thereof. Said County Engineer shall also furnish an accurate and detail in the event the proposed improvement be made, together with the Said County Engineer shall also, at the time of making such su such termini, and at sufficient other points on the right of way line owners and other interested persons; and be it further RESOLVED, That the said County Engineer be and he is hered day of	wing jurisdiction in said matter, went upon the line of said proposed improvement, and after full investigation and due consideration of all the facts and condition of sufficient public importance to instruct the County Engineer to make an accurate escription of the proposed improvement describing the center line and right of we led description of each tract of land which he believes will be necessary to be take name of each owner. urvey, set stakes at the termini of each right of way line and at all angles betwee es so that the bounds of the proposed improvement may be discernible to proper by directed to make a report in writing to this Board, on or before the
proposed improvement, we, the Board of County Commissioners hav and made personal view of the proposed route and termini thereof, pertaining thereto; therefore, be it RESOLVED, That we do find and consider said improvement survey and plat of the same, and furnish an accurate and detailed de lines thereof. Said County Engineer shall also furnish an accurate and detail in the event the proposed improvement be made, together with the Said County Engineer shall also, at the time of making such su such termini, and at sufficient other points on the right of way line. owners and other interested persons; and be it further RESOLVED, That the said County Engineer be and he is hered day of	wing jurisdiction in said matter, went upon the line of said proposed improvement, and after full investigation and due consideration of all the facts and condition of sufficient public importance to instruct the County Engineer to make an accurate escription of the proposed improvement describing the center line and right of we will be necessary to be take name of each owner. urvey, set stakes at the termini of each right of way line and at all angles between so that the bounds of the proposed improvement may be discernible to proper by directed to make a report in writing to this Board, on or before the
proposed improvement, we, the Board of County Commissioners hav and made personal view of the proposed route and termini thereof, pertaining thereto; therefore, be it RESOLVED, That we do find and consider said improvement survey and plat of the same, and furnish an accurate and detailed de lines thereof. Said County Engineer shall also furnish an accurate and detail in the event the proposed improvement be made, together with the Said County Engineer shall also, at the time of making such su such termini, and at sufficient other points on the right of way line. owners and other interested persons; and be it further RESOLVED, That the said County Engineer be and he is hered day of	wing jurisdiction in said matter, went upon the line of said proposed improvement, and after full investigation and due consideration of all the facts and condition of sufficient public importance to instruct the County Engineer to make an accura escription of the proposed improvement describing the center line and right of we led description of each tract of land which he believes will be necessary to be take name of each owner. urvey, set stakes at the termini of each right of way line and at all angles between es so that the bounds of the proposed improvement may be discernible to proper by directed to make a report in writing to this Board, on or before the
proposed improvement, we, the Board of County Commissioners hav and made personal view of the proposed route and termini thereof, pertaining thereto; therefore, be it RESOLVED, That we do find and consider said improvement survey and plat of the same, and furnish an accurate and detailed de lines thereof. Said County Engineer shall also furnish an accurate and detail in the event the proposed improvement be made, together with the Said County Engineer shall also, at the time of making such su such termini, and at sufficient other points on the right of way lines owners and other interested persons; and be it further RESOLVED, That the said County Engineer be and he is hered day of	wing jurisdiction in said matter, went upon the line of said proposed improvement, and after full investigation and due consideration of all the facts and condition of sufficient public importance to instruct the County Engineer to make an accura escription of the proposed improvement describing the center line and right of we led description of each tract of land which he believes will be necessary to be take name of each owner. urvey, set stakes at the termini of each right of way line and at all angles betwee es so that the bounds of the proposed improvement may be discernible to proper by directed to make a report in writing to this Board, on or before the23. d for the final hearing, setting forth his opinion either for or against said propos bened, which shall not be less than thirty feet; said report shall be accompanied to County Commissioners, and this cause is continued until said date.
proposed improvement, we, the Board of County Commissioners hav and made personal view of the proposed route and termini thereof, pertaining thereto; therefore, be it RESOLVED, That we do find and consider said improvement survey and plat of the same, and furnish an accurate and detailed de lines thereof. Said County Engineer shall also furnish an accurate and detail in the event the proposed improvement be made, together with the Said County Engineer shall also, at the time of making such su such termini, and at sufficient other points on the right of way line owners and other interested persons; and be it further RESOLVED, That the said County Engineer be and he is hered day of	wing jurisdiction in said matter, went upon the line of said proposed improvement, and after full investigation and due consideration of all the facts and condition of sufficient public importance to instruct the County Engineer to make an accura escription of the proposed improvement describing the center line and right of we led description of each tract of land which he believes will be necessary to be take name of each owner. urvey, set stakes at the termini of each right of way line and at all angles betwee es so that the bounds of the proposed improvement may be discernible to proper by directed to make a report in writing to this Board, on or before the
proposed improvement, we, the Board of County Commissioners hav and made personal view of the proposed route and termini thereof, pertaining thereto; therefore, be it RESOLVED, That we do find and consider said improvement survey and plat of the same, and furnish an accurate and detailed de lines thereof. Said County Engineer shall also furnish an accurate and detail in the event the proposed improvement be made, together with the Said County Engineer shall also, at the time of making such su such termini, and at sufficient other points on the right of way line owners and other interested persons; and be it further RESOLVED, That the said County Engineer be and he is hered day of	urvey, set stakes at the termini of each right of way line and at all angles between es so that the bounds of the proposed improvement may be discernible to proper oby directed to make a report in writing to this Board, on or before the23. d for the final hearing, setting forth his opinion either for or against said propose beened, which shall not be less than thirty feet; said report shall be accompanied to a County Commissioners, and this cause is continued until said date.
proposed improvement, we, the Board of County Commissioners hav and made personal view of the proposed route and termini thereof, pertaining thereto; therefore, be it RESOLVED, That we do find and consider said improvement survey and plat of the same, and furnish an accurate and detailed de lines thereof. Said County Engineer shall also furnish an accurate and detail in the event the proposed improvement be made, together with the Said County Engineer shall also, at the time of making such su such termini, and at sufficient other points on the right of way line owners and other interested persons; and be it further RESOLVED, That the said County Engineer be and he is hered day of	ving jurisdiction in said matter, went upon the line of said proposed improvement, and after full investigation and due consideration of all the facts and condition of sufficient public importance to instruct the County Engineer to make an accurate escription of the proposed improvement describing the center line and right of work name of each tract of land which he believes will be necessary to be take name of each owner. urvey, set stakes at the termini of each right of way line and at all angles between so that the bounds of the proposed improvement may be discernible to proper by directed to make a report in writing to this Board, on or before the

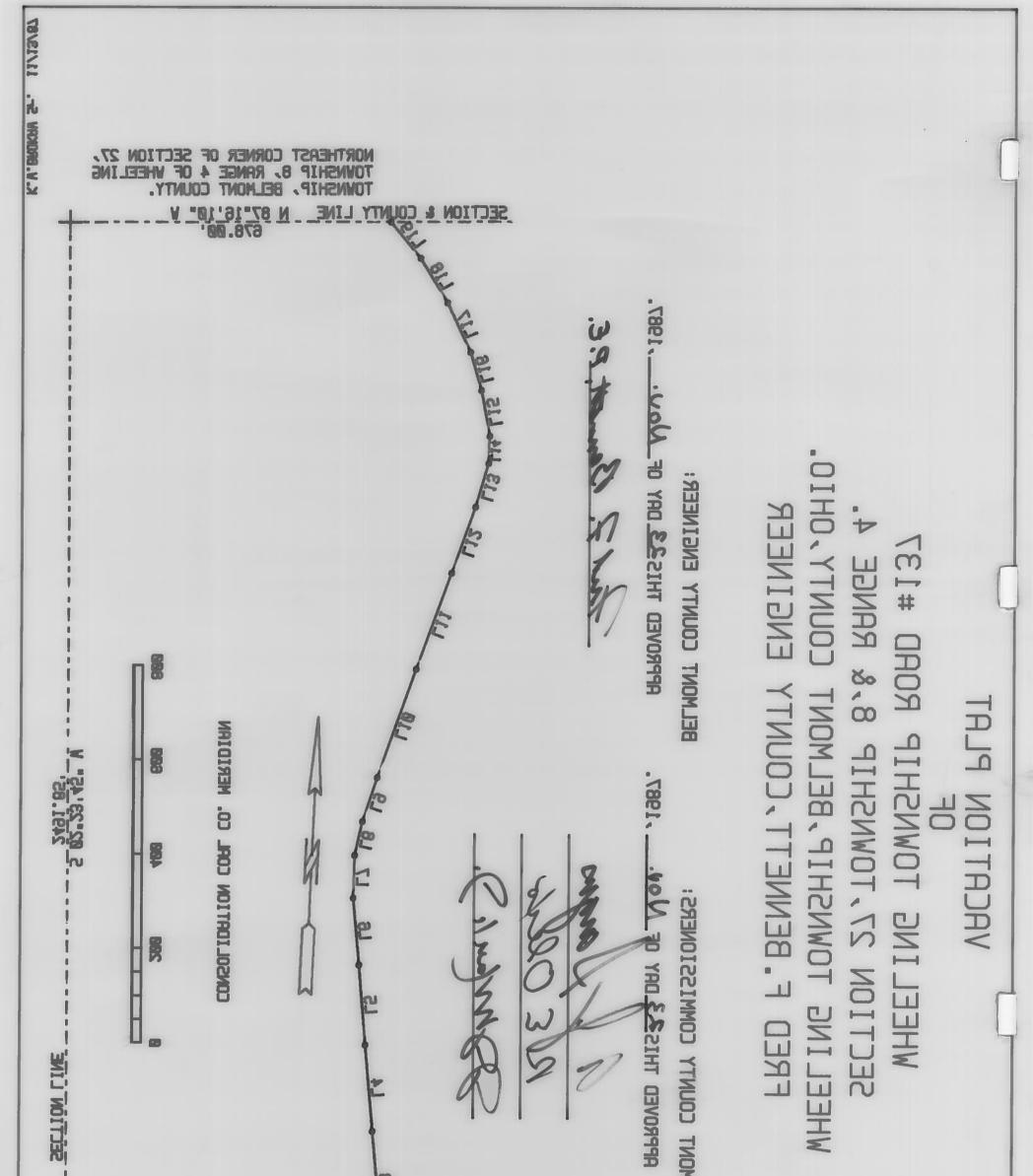
66	
Imp. 930	
Wm. Lilienthal & Sons, Cambridge, O3044-D SP 208	
REPORT OF COU	NTY ENGINEER
IN THE MATTER OF THE	County Engineer's Office,
Sacasing Wheeling Tusp	Belmont County, Ohio
Rd. # 137 Public Road	Now 23rd , 19.87.
To the Board of County Commissioners of Belmont County, Ohio:	
The undersigned in obedience to your order dated	
day of	rate survey and plat of the Public Road proposed to be improved, and
respectfully submits the following report:	
In the opinion of the undersigned the proposed improvement should	be granted.
The width to which said improvement should be opened is more than the said improvement should be opened is a supervised of the said improvement should be opened is a supervised of the said improvement should be opened in the said improvement	feet.
he necessary to be taken in the event the proposed improvement be made, toget upart hereof: An accurate and detailed description of the proposed improvement descri	
See attached	- peat

The undersigned recommends the following changes in the proposed improvement which in his judgment should be made in the event the proposed

217 Benneth P.E.



	BELM	9
DISTANCE	158.36 284.18 284.18 183.58 183.58 143.28 96.86 243.66 243.66 243.66 243.66 243.66 148.68 97.86 97.58 84.46 115.96 116.30 118.30 97.58	2
DIRECTION	N 13"51'00" E N 06"10"00" E N 07"31'00" E N 07"31'00" E N 07"36'00" E N 06"36'00" E N 16"57'00" V N 16"57'00" V N 17"13'00" V N 17"13'00" V N 13"35'00" E N 13"55'00" E	VARATER FOR THE TOP TH
LINE	L12 L13 L13 L13 L13 L13 L13 L13 L13 L13 L13	



	BE
r F	ad 788 1112 200 1112 200 1112 200 202 200 204 400 1120 200 204 700 1120 200 204 700 1120 200 204 700 1120 200 205 700 207 700 1120 200 208 700 1120 200 208 700 1120 200 208 700 1120 200 208 700 1120 200 208 700 208 700 200 208 700 208 700 2000 208 700 2000 2000 2000 200 700 200 700 2000 20
18.66' 587"36'15" E 18.66'	M 41 42 60 E M 41 42 60 E M 33 35 60 E M 13 33 35 60 E M 13 33 35 60 E M 13 35 60 E A M 13 85 60 A A M 13 42 60 A A M 10 82 60 A A M 10 82 60 A B B B B B B B B B B B B B B B<

	IG PROPOSED IMPROVEMENT
ORDERIN	G RECORD, ETC.
IN THE MATTER OF THE	Office of County Commissioners,
Vacating wheeling Turp Rd #137	Belmont County, Ohio
Public Road	
The Board of County Commissioners of Belmont County Obio me	et in Regular
	87, at the office of the commence
with the following members present:	
	a. J. Sargus
	1 2 marit, 20.
	RE OPENO
Mr. mark	
sons; and WHEREAS, Said Board has considered said report and all the tes	for or against going forward with the proposed improvement by interested timony offered, and all the facts and conditions pertaining to said matter;
fore, be it RESOLVED, That said Board of County Commissioners do find said	d improvement will serve the public convenience and welfare; and be it fu
RESOLVED, That said Board of County Commissioners do find said RESOLVED and latermined to proceed with said improvement on	ly upon the condition that the componentian and damages or such part if
RESOLVED, That said Board of County Commissioners do find said RESOLVED and determined to proceed with said improvement on as this Board	ly upon the condition that the componention and durages or such part in
RESOLVED, That said Board of County Commissioners do find said RESOLVED and determined to proceed with said improvement on as this Board may deem reasonable and just be paid by the landounce On failure of each benefited landowners to pay such compensation and of 19 it is barable determined	ly upon the condition that the componention and dumages or such part in comming lands within the vicinity who will be benifited by the improve an numages as may be adjudged against them by the minud that said proposed improvement by abandoned. It is further ordered
RESOLVED, That said Board of County Commissioners do find said RESOLVED and determined to proceed with said improvement on as this Board may deem reasonable and just be paid by the hardowner On failure of each benefited landowners to pay each compensation as of	ly upon the condition that the componention and dumages or such part in counting lands within the vicinity who will be benified by the improve na dumages as may be adjudged against them by the ma- mined that said proposed improvement be abandoned. It is further ordered ing schedule setting forth the names if such benefited landsamers, a per-
RESOLVED, That said Board of County Commissioners do find said RESOLVED and determined to proceed with said improvement on as this Board may deem reasonable and just be paid by the landowner On failure of each benefited landowners to pay such compensation and of	ly upon the condition that the componention and dumages or such part if a owning lande within the cicinity who will be benificed by the improve na dumages as may be adjudged against them by the sum mined that easil proposed improvement be abandoned. It is further ordered ing schedule cetting forth the names if such benefited landowners, a per
RESOLVED, That said Board of County Commissioners do find said <u>RESOLVED</u> and determined to proceed with said improvement on as this Board may deem reasonable and just be paid by the landowner On failure of each benefited landowners to pay such compensation and of it is harebee determined to proceed with said improvement on RESOLVED and determined to proceed with said improvement on	ly upon the condition that the componention and dumages or such part in comming lands within the vicinity who will be benifited by the improve and dumages as may be adjudged against them by the minod that said proposed improvement be abandoned. It is further ordered ing schedule cetting forth the names if such benefited landsamero, a per- mention and damages to be paid by the owner, or owners, of each parcel of ally upon the condition that the compensation and damages or such part to
RESOLVED, That said Board of County Commissioners do find said <u>RESOLVED</u> and determined to proceed with said improvement on as this Board may deem reasonable and just be paid by the landowners On failure of such benefited landowners to pay such compensation and of	ly upon the condition that the componention and dumages or such part in comming lands within the vicinity who will be benifited by the improve and dumages as may be adjudged against them by the mined that said proposed improvement be abandoned. It is further ordered ing schedule setting forth the names if such benefited landsamero, a per- mention and domages to be paid by the owner, or owners, of each part of ally upon the condition that the compensation and damages or such part to s owning lands within the vicinity who will be benefited by the improve
RESOLVED, That said Board of County Commissioners do find said RESOLVED and determined to proceed with said improvement on as this Board may deem reasonable and just be paid by the landowners of ailwes of such benefited landowners to pay such compensation and of 19 it is harded determined in this order and made a part hereof the accompany description of such land and a statement of the amount of such compen- tund, and be it further RESOLVED and determined to proceed with said improvement on as this Board may deem reasonable and just be paid by the landowner and the balance if much be such out of the County Treasury, u pene to	ly upon the condition that the componention and dumages or such part in comming lands within the vicinity who will be benified by the improve na dumages as may be adjudged against them by the mined that said proposed improvement be abandoned. It is further ordered ing schedule setting forth the names if such benefited landsumers, a per- mention and damages to be paid by the samer, or sumers, of each parcel of ally upon the condition that the compensation and damages or such part to s owning lands within the vicinity who will be benefited by the improve the opinion of this Board of County Commissioners that the improvement is
RESOLVED, That said Board of County Commissioners do find said <u>RESOLMED</u> and determined to proceed with said improvement on as this Board may deem reasonable and just be paid by the landowner On failure of each benefited landowners to pay each compensation and of	ly upon the condition that the componention and dumages or such part in comming lands within the vicinity who will be benified by the improve and damages as may be adjudged against them by the mixed that said proposed improvement be abandoned. It is further ordered ing schedule cetting forth the names if such benefited landowners, a po- monition and damages to be paid by the owner, or owners, of each parcel of ally upon the condition that the compensation and damages or such part to so wring lands within the vicinity who will be benefited by the improve we opinion of this Board of County Commissioners that the improvement is id from the County Treasury. On failure of such benefited landowners to the form the County Treasury.
RESOLVED, That said Board of County Commissioners do find said DESOLVED and determined to proceed with said improvement on as this Board may deem reasonable and just be paid by the hardeners On failure of each benefited landowners to pay such compensation and of	ly upon the condition that the componential and dumages or such part in comming lands within the vicinity who will be benifited by the improve and dumages as may be adjudged against them by the mixed that said proposed improvement be abandoned. It is further ordered ing schedule cetting forth the names if such benefited landsumers, a per- mention and damages to be paid by the owner, or owners, of each parcel of ally upon the condition that the compensation and damages or such part to s owning lands within the vicinity who will be benefited by the improve we opinion of this Board of County Commissioners that the improvement is if from the County Treasary. On failure of such benefited landsumers of the farther ordered that there be included in this order and made a part.
RESOLVED, That said Board of County Commissioners do find said RESOLVED and determined to proceed with said improvement on as this Board may deem reasonable and just be paid by the landowner On failure of each benefited landowners to pay such compensation and of	ly upon the condition that the componenties and dumages or such part the counting lands within the vicinity who will be benifited by the improve and dumages as may be adjudged against them by the mined that said proposed improvement be abandoned. It is further ordered ing schedule cetting forth the names if such benefited landscapers, a per- mention and damages to be paid by the owner, or owners, of each parcel of montion and damages to be paid by the owner, or owners, of each parcel of ally upon the condition that the compensation and damages or such part to sowning lands within the vicinity who will be benefited by the improve we opinion of this Board of County Commissioners that the improvement is id from the County Treasary. On failure of such benefited landscapes to the day of this order and made a part landscapers, a pertiment description of such land and a statement of the a
RESOLVED, That said Board of County Commissioners do find said <u>RESOLMED</u> and determined to proceed with said improvement on at this Board may deem reasonable and just be paid by the landowner of failure of each benefited landowners to pay each compensation and of 19 it is baraby deter- there he included in this order and made a part hereof the accompany description of each land and a statement of the amount of each compen- tund, and be it further <i>RESOLVED</i> and determined to proceed with said improvement on as this Board may deem reasonable and just be paid by the landowner and the balance, if any, be paid out of the County Treasury, it being the sufficient importance to cause all compensation and damages to be pa- tive compensation and damages as may be adjudged against them by the it is hereby determined that said proposed improvement be abandoned the accompanying behavior sating forth the names of each benefited of each compensation and damages to be paid by the owner, or each and the compensation and damages to be paid by the owner, or each the accompanying behavior sating forth the names of each benefited of each compensation and damages to be paid by the owner, or each	ly upon the condition that the componenties and dumages or such part the comming lands within the vicinity who will be benifited by the improve minud that said proposed improvement he abandoned. It is further ordered ing schedule setting forth the names if such benefited landsumers, a per- mention and dumages to be paid by the owner, or owners, of each partel of montion and dumages to be paid by the owner, or owners, of each partel of solve upon the condition that the compensation and damages or such part the solvening lands within the vicinity who will be benefited by the improve we opinion of this Board of County Commissioners that the improvement is id from the County Treasury. On failure of such benefited landsumers is id from the condered that there be included in this order and made a part landsumers, a periment description of such land and a statement of the ar- , of each pareel of such land; and by it further
RESOLVED, That said Board of County Commissioners do find said <u>RESOLMED</u> and determined to proceed with said improvement on at this Board may deem reasonable and just be paid by the landowner of failure of each benefited landowners to pay each compensation and of 19 it is baraby deter- there he included in this order and made a part hereof the accompany description of each land and a statement of the amount of each compen- tund, and be it further <i>RESOLVED</i> and determined to proceed with said improvement on as this Board may deem reasonable and just be paid by the landowner and the balance, if any, be paid out of the County Treasury, it being the sufficient importance to cause all compensation and damages to be pa- tive compensation and damages as may be adjudged against them by the it is hereby determined that said proposed improvement be abandoned the accompanying behavior sating forth the names of each benefited of each compensation and damages to be paid by the owner, or each and the compensation and damages to be paid by the owner, or each the accompanying behavior sating forth the names of each benefited of each compensation and damages to be paid by the owner, or each	ly upon the condition that the componenties and dumages or such part the comming lands within the vicinity who will be benifited by the improve minud that said proposed improvement he abandoned. It is further ordered ing schedule setting forth the names if such benefited landsumers, a per- mention and dumages to be paid by the owner, or owners, of each partel of montion and dumages to be paid by the owner, or owners, of each partel of solve upon the condition that the compensation and damages or such part the solvening lands within the vicinity who will be benefited by the improve we opinion of this Board of County Commissioners that the improvement is id from the County Treasury. On failure of such benefited landsumers is id from the condered that there be included in this order and made a part landsumers, a periment description of such land and a statement of the ar- , of each pareel of such land; and by it further
RESOLVED, That said Board of County Commissioners do find said RESOLVED and determined to proceed with said improvement on an this Board may deem reasonable and just be paid by the landowner of addition of each benefited landowners to pay each compensation at 19 it is barabse data there he included in this order and made a part hereof the accompany description of each land and a statement of the smeant of each compen- tund, and be it furthers RESOLVED and determined to proceed with said improvement on as this Board may deem reasonable and just be paid by the landowner and the balance, if any, be paid out of the County Treasury, it being the sufficient importance to cause all compensation and damages to be paid the accompensation and damages as may be adjudged against them by the it is hereby determined that said proposed improvement be abandened the accompensation and damages to be paid by the county of sufficient importance to cause all compensation and damages to be paid the accompensation and damages as may be adjudged against them by the sufficient importance to cause all component for abandened the accompanying echedule catting forth the names of each benefited of each compensation and damages to be paid by the county, or ease RESOLVED. That said improvement as set forth and defined in sa County Engineer be and the same is hereby granted and said road is he	If upon the condition that the componential and dumages or such part if comming lands within the vicinity who will be benifited by the improve and damages as may be adjudged against them by the mined that said proposed improvement be abandoned. It is further ordered ing schedule cotting forth the names if such benefited landsumers, a per- mention and damages to be paid by the owner, or owners, of each parcel of ally upon the condition that the compensation and damages or such part to s owning lands within the vicinity who will be benefited by the improve the opinion of this Board of County Commissioners that the improvement is if from the County Treasery. On failure of such benefited landsumers, 4 is further ordered that there be included in this order and made a part landswhers, a periment description of such land and a statement of the s of each parcel of such land; and be it further id report, survey, plat and detailed and accurate descriptions as filed b
RESOLVED, That said Board of County Commissioners do find said <u>PESOLVED</u> and dotomined to proceed with said improvement on an this Poord may deem reasonable and just be paid by the landowner On failure of each benefited landowners to pay each compensation at of	If upon the condition that the componenties and duringes or such part if opening lands within the vicinity who will be benified by the improve and duringes as may be adjudged against them by the mined that each proposal improvement be absordened. It is further ordered ing schedule cetting forth the names if each benefited landsumero, a per- mention and domages to be paid by the owner, or owners, of each parcel of ally upon the condition that the compensation and damages or such part to so owning lands within the vicinity who will be benefited by the improve the opinion of this Board of County Commissioners that the improve is opinion of this Board of County Commissioners that the improve of the Gounty Treasury. On failure of such benefited landsumers to a day of the information of such land and a statement of the ar- s, of each parcel of such land, and be it further id report, survey, plat and detailed and accurate descriptions as filed b preby ordered
RESOLVED, That said Board of County Commissioners do find said DESOLHED and determined to proceed with caid improvement on a this Poard may deem reasonable and just be paid by the landowner of allow of such beneficial landowners to pay such compensation and if is hardby determined to proceed a part harcof the accompany there he included in this order and made a part harcof the accompany description of such land and a statement of the amount of such compen- tund, and be it further RESOLVED and determined to proceed with said improvement on as this Board may deem reasonable and just be paid by the landowner and the balance, if any, be paid out of the County Treasury, it being in sufficient importance to cause all componention and damages to be paid the accompanying schedule catting forth the names of such benefited of such compensation and damages to be paid by the owner, or owner RESOLVED. That said improvement as set forth and defined in sa County Engineer be and the same is hereby granted and said road is he feet in width; and be it forther	ined that said proposed improvement be abandoned. It is further ordered ing schedule setting forth the names if such benefited landsceners, a per- metrice and damages to be paid by the owner, or owners, of each parcel of ally upon the condition that the compensation and damages or such part the s owning lands within the vicinity who will be benefited by the improve te opinion of this Board of County Commissioners that the improve it from the County Treasery. On failure of such benefited landsceners is it from the County Treasery. On failure of such benefited landsceners is landsceners, a pertinent description of such land and a statement of the set operation of such land; and by it further id report, survey, plat and detailed and accurate descriptions as filed b preby ordered is hereby granted and said read is endered
RESOLVED, That said Board of County Commissioners do find said <u>DESOLVED</u> and determined to prove doubth caid improvement on a this Board may deem reasonable and just be paid by the landowner On failure of each benefited landowners to pay each compensation and of it is baraby determined to pay each compensation and of it is baraby determined to proceed with said improvement on as this Board may deem reasonable and just be paid by the landowner and the balance, if any, be paid out of the County Treasury, it being in sufficient importance to cause all compensation and demages to be paid there be abandoned to and determined to proceed with said improvement on as this Board may deem reasonable and just be paid by the landowner and the balance, if any, be paid out of the County Treasury, it being the sufficient importance to cause all compensation and demages to be paid the accompensation and damages as may be adjudged against them by the it is hereby determined that said proposed improvement be abandoned the accompensation and damages to be paid by the counter, or concern RESOLVED. That said improvement as set forth and defined in sa County Engineer be and the same is hereby granted and said road is he feet in width; and be it for the <u>RESOLVED</u> and determined to proceed with said improvement	17 upon the condition that the componentian and damages or such part if a suming lands within the vicinity who will be benified by the improve na damages as may be adjudged against them by the summary is further ordered ing schedule cetting forth the names if such benefited landowners, a permetrice and damages to be paid by the owner, or owners, of each parcet of so wring lands within the vicinity who will be benefited by the improve the opinion of this Board of County Commissionses that the improve the day of the is further ordered that there be included in this order and name a part if is further ordered that there be included in this order and name a part if is further ordered that there be included in this order and name a part if is further ordered that there be included in this order and name a part landowner, a pertinent description of such land and a statement of the second
RESOLVED, That said Board of County Commissioners do find said DESOLHED and determined to proceed with caid improvement on a this Poard may deem reasonable and just be paid by the landowner of allow of such beneficial landowners to pay such compensation and if is hardby determined to proceed a part harcof the accompany there he included in this order and made a part harcof the accompany description of such land and a statement of the amount of such compen- tund, and be it further RESOLVED and determined to proceed with said improvement on as this Board may deem reasonable and just be paid by the landowner and the balance, if any, be paid out of the County Treasury, it being in sufficient importance to cause all componention and damages to be paid the accompanying schedule catting forth the names of such benefited of such compensation and damages to be paid by the owner, or owner RESOLVED. That said improvement as set forth and defined in sa County Engineer be and the same is hereby granted and said road is he feet in width; and be it forther	17 upon the condition that the componentian and damages or such part if a suming lands within the vicinity who will be benified by the improve na damages as may be adjudged against them by the summary is further ordered ing schedule cetting forth the names if such benefited landowners, a permetrice and damages to be paid by the owner, or owners, of each parcet of so wring lands within the vicinity who will be benefited by the improve the opinion of this Board of County Commissionses that the improve the day of the is further ordered that there be included in this order and name a part if is further ordered that there be included in this order and name a part if is further ordered that there be included in this order and name a part if is further ordered that there be included in this order and name a part landowner, a pertinent description of such land and a statement of the second

1 6 1

and be it further

 168

Imp. 930

	LUTION — ORDER 7 . 5563.01 R.C.	Copen or Close)	
IN THE MATTER OF THE		Office of County Commissioner	s,
		Belmont County, Ohio	
Public Road			
The Portal of County County is a			
The Board of County Commissioners of			County, Ohio, met
n	е	day of	, 19,
t the office of			
		ne jouowing members present:	
Mr	2000	l the adoption of the following Resolution:	
	moved	i the adoption of the following Resolution:	
WHEREAS, At least ten days have elapsed since	e the final order of the boar	rd in the matter of this improvement, and	1
WHEREAS, No person, firm or corporation inte	prested has offerted any app	cal from our orders in the sector of it.	
terefore, be it	stested, has effected an app	eu from our oraers in the matter of the above	pamed improvement,
	proceedings he recorded as	provided by low and that said read to 1	
RESOLVED. That it is hereby ordered that the		provided by taw, and that said road be '	
RESOLVED, That it is hereby ordered that the			
RESOLVED, That it is hereby ordered that the			
e,	, as order heretofore, made on	a our journal of the date of	
e,	, as order heretofore, made on	a our journal of the date of	
	, as order heretofore, made on	a our journal of the date of	
e,	, as order heretofore, made on	a our journal of the date of	
e,	, as order heretofore, made on	a our journal of the date of	
e,	, as order heretofore, made on	a our journal of the date of	
e,	, as order heretofore, made on	a our journal of the date of	

