

1	5	1	

	-	 _	
1 -	-	_	E
Tr		 	Prod. 1

Wm. Lillenthal & Sons, C	ambridge, O3044-A SP aggregato 208		
	PUBLIC ROA	D PETITION	acitited two sin
	Beenent Cours	ty.	, Ohio, <u>Curquet 5</u> , 1987
To the Honorable	e Board of County Commissioners of Belmont County	Ohio:	
The undersign	ned petitioners, freeholders of said County residing in the	vicinity of the pro	posed improvement hereinafter described, respectfully
represent that the	public convenience and welfare require the	time	
of	1 Tup Rd. 713	a Pı	ublic Road on the line hereinafter described, and mak
application to you	to institute and order proper proceedings in the premise	s, for	ations
such road, the sam	ne not being a road on the State Highway System.		
The following	g is the general route and termini of said road:		
Beginning at			
	Beginning at * a point in County	Highway 48 th	ence 0.52 miles north
	to the intersection of Township R		
	Belmont County, Ohio.	192	
			7
Dated this	sth day of august		, A. D. 19.8
	PETITIONERS' NAMES	TAX	ING DISTRICT OF COUNTY IN WHICH PETITIONER OWNS REAL ESTATE



	- 077	
	Wm Lilienthal & Sons, Cambridge, O. 3044.8 SP 208	
	RESOLUTION — FIXING TIME AND PLACE OF VIEW AND OF FINAL HEARING AND NOTICE THEREOF ON PUBLIC ROAD PETITION	
	IN THE MATTER OF THE Vacantia County Commissioners, Belmont County, Ohio Turp, Pai, 713 Public Road.	
	Petitioned for by, and others.	
	on the day of, 1981, at the office of	
	and Sangins	
	R.E. OCANO	
	Mrmoved the adoption of the following Resolution:	
	WHEREAS, A Petition signed by at least twelve freeholders of the County residing in the vicinity of the proposed improvement has been pre-	
2	sented to this Board of County Commissioners requesting said Board to	
	Tusp. Rel. 713	
	RESOLVED, That the 2 mile day of <u>sectorescope</u> , 19.8.1, at <u>19.8.1</u> , at <u>N.S.O.</u> o'clock <u>P.M.</u> , be fixed as the date when	
	we will view the proposed improvement, on which date we will meet at <u>site</u>	
	and go over the line of said proposed improvement; and be it further	
	RESOLVED, That the 9 th day of 5 th day of 1981, at 1020 o'clock A.M., be fixed as the date for a final hearing thereof, which hearing will be at the office of the Board; and be it further	
	RESOLVED, That the Clerk of this Board be and	
	by publication once a week for two consecutive weeks in the	



Imp. 927 Wm. Lilienthal & Sons, Cambridge, O.-3044-C SP 208 **RESOLUTION --- UPON VIEW OF PROPOSED IMPROVEMENT ORDER TO COUNTY ENGINEER** IN THE MATTER OF THE **Office of County Commissioners,** been ges tout a printing of **Belmont County, Ohio** Tup. TB Public Road The Board of County Commissioners of Belmont County, Ohio, met in Reguesci Session on the _____ day of <u>September</u>, 19.87, at the office of the commences some sta with the following members present: a 1 Sarque 1.1 marsk, des. P.E. ORNO

Mr. moved the adoption of the following Resolution:

RESOLVED, That we do find and consider said improvement of sufficient public importance to instruct the County Engineer to make an accurate survey and plat of the same, and furnish an accurate and detailed description of the proposed improvement describing the center line and right of way lines thereof.

Said County Engineer shall also furnish an accurate and detailed description of each tract of land which he believes will be necessary to be taken in the event the proposed improvement be made, together with the name of each owner.

Said County Engineer shall also, at the time of making such survey, set stakes at the termini of each right of way line and at all angles between such termini, and at sufficient other points on the right of way lines so that the bounds of the proposed improvement may be discernible to property owners and other interested persons; and be it further

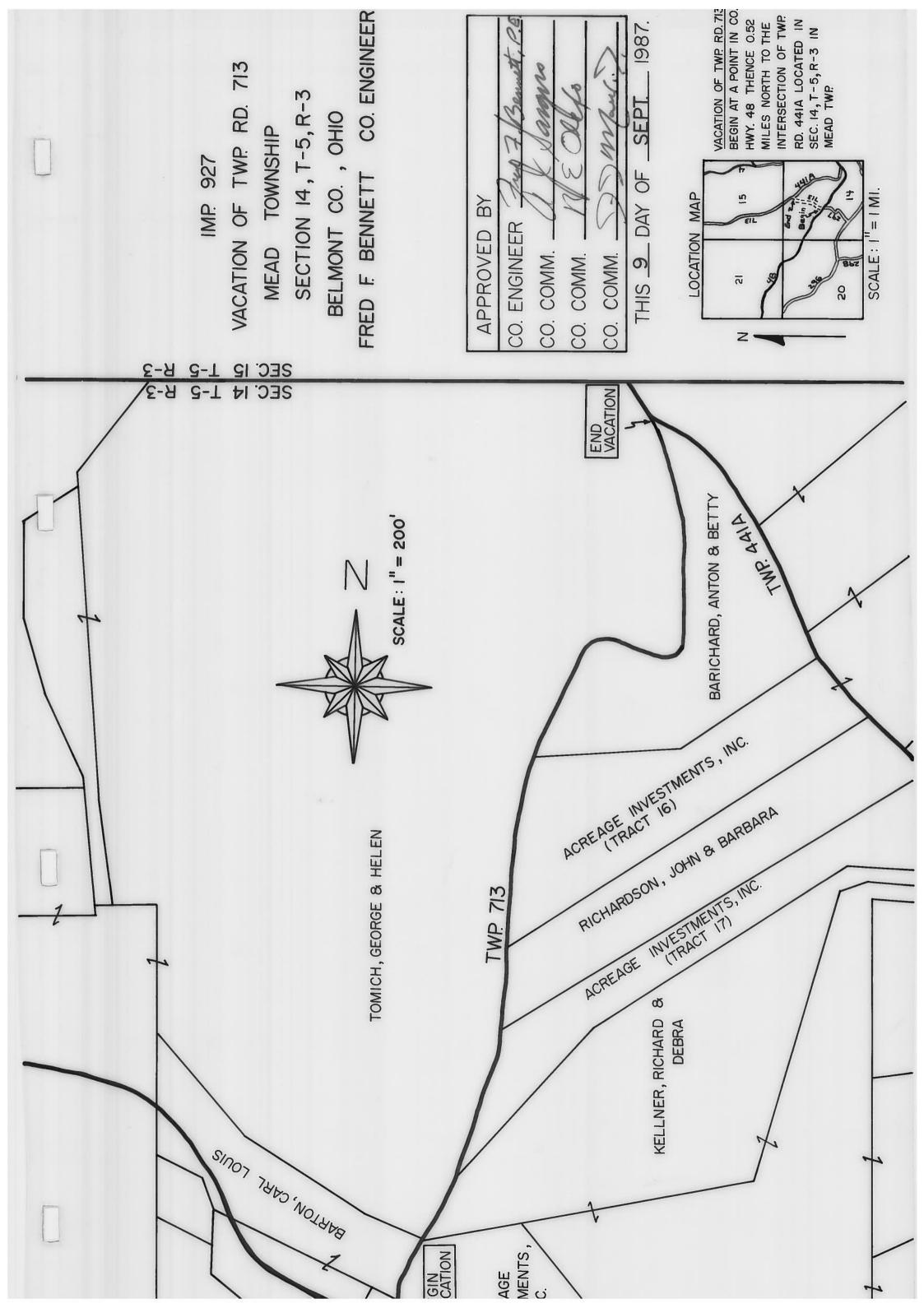
seconded the Resolution and the roll being called upon its adoption, the vote Mr. resulted as follows: Mr. maisik Mr. Olyo Mr. Scarque, Yes Adopted the _____ day of _____ September _____, 19.87 mary Kapaeka Clerk, Board of County Commissioners,

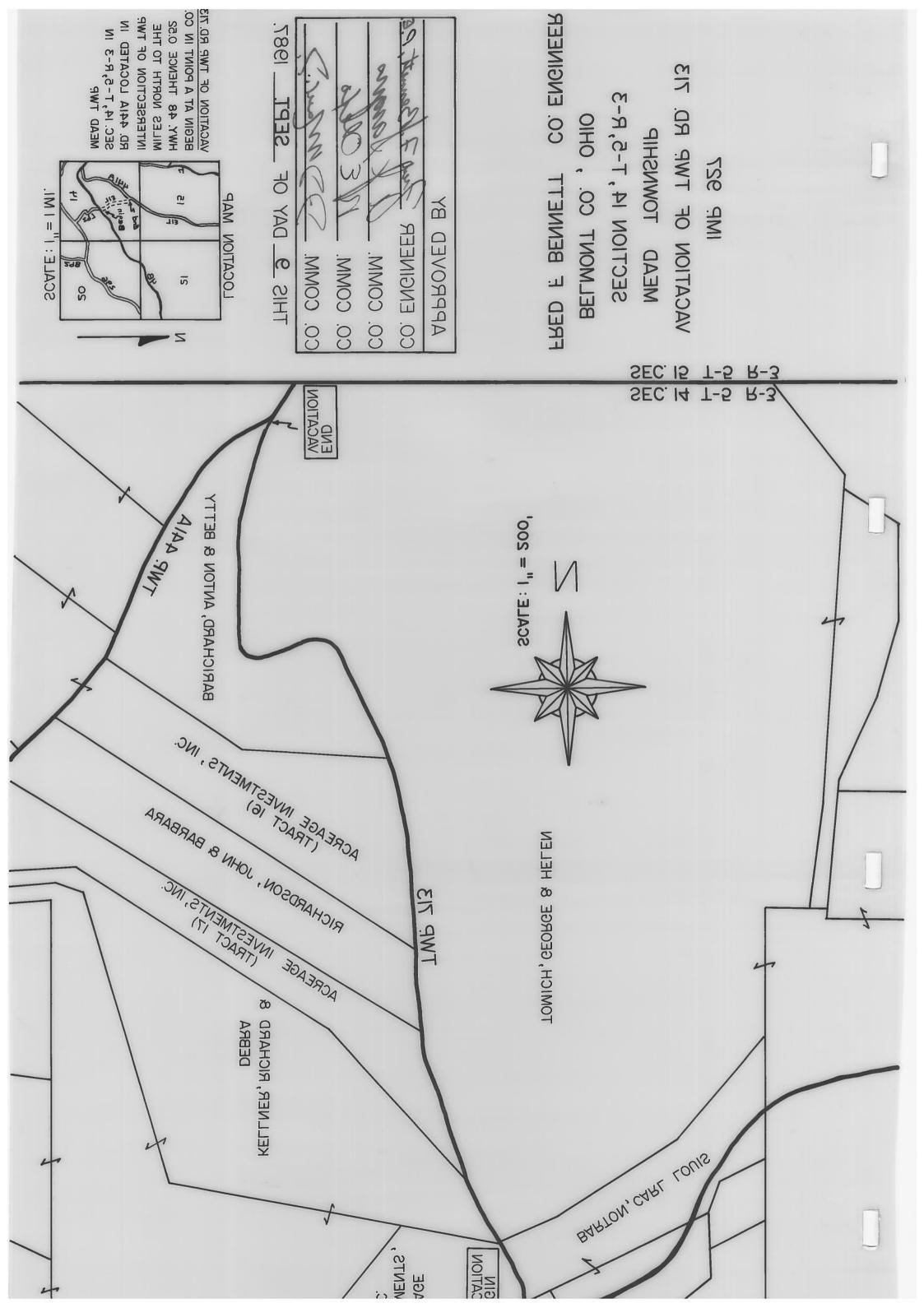
Wm. Lilienthal & Sons, Cambridge, O.–3044-D SP 🥁	no 208	
	REPORT OF COUN	TY ENGINEER
IN THE MATTER O	OF THE	County Engineer's Office,
Vacating a part	esp mead	Belmont County, Ohio
Tup Rd 713 Public Road		September 9, 19.87
o the Board of County Commissioners	•	
The undersigned in obedience to your or	rder dated	mber Z., 1981, proceeded on the 3rd
y of September		te survey and plat of the Public Road proposed to be improved, and
spectfully submits the following report:		
In the opinion of the undersigned the pr	roposed improvement should	be granted.
The width to which said improvement of	should be opened is	teet_
An accurate survey and plut, and an a	accurate and detailed description of	each traot of land which the undersigned County Engineer believes will her with the name of each owner, accompany this report and are made
An accurate survey and plat, and an a enecessary to be taken in the event the prop part hereof.	accurate and detailed description of posed improvement be made; togeth	each tract of land which the undersigned County Engineer believes will nor with the name of each owner, accompany this report and are made
An accurate survey and plut, and an a necessary to be taken in the event the pro- part hereof.	accurate and detailed description of posed improvement be made, togeth the proposed improvement describ	each trast of land which the undersigned County Engineer believes will her with the name of each owner, accompany this report and are made ing therein the center line and right of way lines follows:
An accurate survey and plut, and an a necessary to be taken in the event the pro- part hereof.	accurate and detailed description of posed improvement be made; togeth	each trast of land which the undersigned County Engineer believes will her with the name of each owner, accompany this report and are made ing therein the center line and right of way lines follows:
An accurate survey and plut, and an a necessary to be taken in the event the proj art horeof.	accurate and detailed description of posed improvement be made, togeth the proposed improvement describ	each trast of land which the undersigned County Engineer believes will her with the name of each owner, accompany this report and are made ing therein the center line and right of way lines follows:
An accurate survey and plut, and an a necessary to be taken in the event the pro- part hereof.	accurate and detailed description of posed improvement be made, togeth the proposed improvement describ	each trast of land which the undersigned County Engineer believes will her with the name of each owner, accompany this report and are made ing therein the center line and right of way lines follows:
An accurate survey and plut, and an a necessary to be taken in the event the proj art hereof.	accurate and detailed description of posed improvement be made, togeth the proposed improvement describ	each trast of land which the undersigned County Engineer believes will her with the name of each owner, accompany this report and are made ing therein the center line and right of way lines follows:
An accurate survey and plut, and an a necessary to be taken in the event the pro- part hereof.	accurate and detailed description of posed improvement be made, togeth the proposed improvement describ	each trast of land which the undersigned County Engineer believes will her with the name of each owner, accompany this report and are made ing therein the center line and right of way lines follows:
An accurate survey and plut, and an a necessary to be taken in the event the proj art hereof.	accurate and detailed description of posed improvement be made, togeth the proposed improvement describ	each trast of land which the undersigned County Engineer believes will her with the name of each owner, accompany this report and are made ing therein the center line and right of way lines follows:
An accurate survey and plut, and an a necessary to be taken in the event the proj part hereof.	accurate and detailed description of posed improvement be made, togeth the proposed improvement describ	each trast of land which the undersigned County Engineer believes will her with the name of each owner, accompany this report and are made ing therein the center line and right of way lines follows:
An accurate survey and plut, and an a necessary to be taken in the event the proj art hereof.	accurate and detailed description of posed improvement be made, togeth the proposed improvement describ	each trast of land which the undersigned County Engineer believes will her with the name of each owner, accompany this report and are made ing therein the center line and right of way lines follows:
An accurate survey and plut, and an a necessary to be taken in the event the proj part hereof.	accurate and detailed description of posed improvement be made, togeth the proposed improvement describ	each trast of land which the undersigned County Engineer believes will her with the name of each owner, accompany this report and are made ing therein the center line and right of way lines follows:
An accurate survey and plut, and an a necessary to be taken in the event the proj art horeof.	accurate and detailed description of posed improvement be made, togeth the proposed improvement describ	each trast of land which the undersigned County Engineer believes will her with the name of each owner, accompany this report and are made ing therein the center line and right of way lines follows:
An accurate survey and plat, and an a enecessary to be taken in the event the prop part hereof.	accurate and detailed description of posed improvement be made, togeth the proposed improvement describ	each trast of land which the undersigned County Engineer believes will her with the name of each owner, accompany this report and are made ing therein the center line and right of way lines follows:

-

improvement be granted, to-wit:

Jul 7. Benned P.E.





A UNITED STATE OF THE A CONTROL OF CONTINUE OF CONTROL INCOMESED INFROMEMENT DESCRIPTION OF CONTROL INCOMESED SUBJECT OF THE A CONTROL OF CONTROL INCOMESED DESCRIPTION DESCRIPTI			
RESOLUTION — GRANTING PROPOSED IMPROVEMENT ORDERING RECORD, ETC. IN THE MATTER OF THE Office of County Commissioners, The main and the property of the second se	op. 9	.2.7	IDPC
ORDERING RECORD, ETC. IN THE MATTER OF THE Vaccounty of point and the point of the point		Wm. Lilienthal & Sons, Cambridge, O3044-E SP approx 208	
Vaccurreg or prost of the state Relmont County			
Machine Grant County Onio Belmont County, Ohio The Boord of County Commissioners of Belmont County, Ohio, met in Section County, Ohio on the		IN THE MATTER OF THE	Office of County Commissioners,
The Board of County Commissioners of Belmont County, Ohio, me in Provide session on the		basent go tread a participal	
The Board of County Commissioners of Belmont County, Ohio, met in		Tusp. Road 713	
on the day of			
Mr		The Board of County Commissioners of Belmont County, Ohio, met in	Reguear session
Mr		on the	the office of
Mr			
Mr			
WHEREAS, This day this matter came on to be heard on the report, survey, plat and detailed and accurate description as filed by the County Engineer, and said report having been read in open session, the Board proceeded with the hearing of testimony bearing upon the necessity of the said improvement for the public convenience or welfare and offered either for or against going forward with the proposed improvement by interested per sons; and WHEREAS, Said Board has considered said report and all the testimony offered, and all the facts and conditions pertaining to said matter; there fore, be it RESOLVED, That said Board of County Commissioners do find said improvement will serve the public convenience and welfare; and be it further <u>RESOLVED</u> , That said Board of County Commissioners do find said improvement will serve the public convenience and welfare; and be it further <u>RESOLVED</u> , and determined to proceed with seid improvement only upon the condition that the compensation and damage as each part thereof as this Board may deem reasonable and just be paid by the landourse usening lands willin the useful well be benified by the unprovement of such tendition this order and made a part hereof the accompanying schedule setting forth the name of such there filed hand and a statement of the amount of such teoregisted and as estatement of the amount of such compensation and damages to be paid by the ourser, or oursers, of each parcel of such and there be included in this order and made a part hereof the accompanying schedule setting forth the name. If such the other RESOLVED and determined to proceed with said improvement only upon the condition that the compensation and damages or such part thereof as this Board may deem reasonable and just be paid by the landowners oursing lands within the vicinity who will be benefited by the improvement and the belaves, if any, be paid but of the County Treasury, ib being the optimes of such termined of such benefited and manges or such part thereof the accompanying schedule actime			
On failure of such benefited landowners to pay such compensation and damages as may be adjudged against them by the		WHEREAS, This day this matter came on to be heard on the report, survey Engineer, and said report having been read in open session, the Board proceeded improvement for the public convenience or welfare and offered either for or ago sons; and WHEREAS, Said Board has considered said report and all the testimony of fore, be it RESOLVED, That said Board of County Commissioners do find said improve RESOLVED and determined to proceed with said improvement only upon	y, plat and detailed and accurate description as filed by the County ed with the hearing of testimony bearing upon the necessity of the said ainst going forward with the proposed improvement by interested per- ffered, and all the facts and conditions pertaining to said matter; there- ement will serve the public convenience and welfare; and be it further the condition that the compensation and damages or such part thereof
Where be included in this order and made a part hereof the accompanying schedule cetting forth the names if such henefited landowners, a particular description of such and a statement of the amount of such compensation and damages to be paid by the owner, or owners, of each parcel of such land; and he is further. RESOLVED and determined to proceed with said improvement only upon the condition that the compensation and damages or such part thereog as this Board may deem reasonable and just be paid by the landowners owning lands within the vicinity who will be benefited by the improvement and the belance, if any, be paid out of the County Treasury, it being the opinion of this Board of County Commissioners that the improvement is not of sufficient importance to cause all compensation and damages to be paid from the County Treasury. On failure of such benefited landowners to pay such compensation and damages as may be adjudged against them by the		On failure of such benefited landowners to pay such compensation and damag of	zes as may be adjudged against them by the
RESOLVED and determined to proceed with said improvement only upon the condition that the compensation and damages or such part thereof as this Board may deem reasonable and just be paid by the landowners owning lands within the vicinity who will be benefited by the improvement, and the belance, if any, be paid out of the County Treasury, it being the opinion of this Board of County Commissioners that the improvement is not of sufficient importance to cause all compensation and damages to be paid from the County Treasury. On failure of such benefited landowners to pay such compensation and damages as may be adjudged against them by the day of of it is hereby determined that said proposed improvement be abandoned. It is further ordered that there be included in this order and made a part hereof the accompanying schedule setting forth the names of such benefited landowners, a partiment description of such land and a statement of the amount of such compensation and damages to be paid by the owner, or owners, of each parcel of such land, and be it further RESOLVED. That said improvement as set forth and defined in said report, survey, plat and detailed and accurate descriptions as filed by the <i>feet in width, and be it further</i> RESOLVED and determined to proceed with said improvement and the same is hereby granted and eaid road is ordered terminic which in our judgment the public convenience and welfare require, and it is hereby ordered that an accurate and changes in the roate and terminic which in our judgment the public convenience and welfare require, and it is hereby ordered that an accurate and changes in the roate and	- 1	there be included in this order and made a part hereof the accompanying sched	tule-satting forth the names if such benefited landowners a pertinent
sufficient importance to cause all compensation and damages to be paid from the County Treasury. On failure of such benefited landowners to pay such compensation and damages as may be adjudged against them by the		RESOLVED and determined to proceed with said improvement only upon a as this Board may deem reasonable and just be paid by the landowners owning and the balance, if any, be paid out of the County Treasury, it being the opinion	the condition that the compensation and damages or such part thereof lands within the vicinity who will be benefited by the improvement
it is hereby determined that said proposed improvement be abandoned. It is further ordered that there be included in this order and made a part hereof the accompanying schedule setting forth the names of such benefited landowners, a partinent description of such land and a statement of the amount of such compensation and damages to be paid by the owner, or owners, of each parcel of such land, and be it further RESOLVED. That said improvement as set forth and defined in said report, survey, plat and detailed and accurate descriptions as filed by the County Engineer be and the same is hereby granted and said road is hereby ordered		sufficient importance to cause all compensation and damages to be paid from to	he-County Treasury. On failure of such benefited landowners to pay
of such compensation and damages to be paid by the owner, or owners, of each parcel of such land; and be it further RESOLVED. That said improvement as set forth and defined in said report, survey, plat and detailed and accurate descriptions as filed by the County Engineer be and the same is hereby granted and said road is hereby ordered		it is hereby determined that said proposed improvement be abandoned. It is furt	ther ordered that there be included in this order and made a part hereof
f oet in width, and be it furthe r RESOLVED and determined to proceed with said improvement and the same is hereby granted and said road is ordered feet in width, with the following modifications and ohanges in the route and tormini which in our judgment the public convenience and welfare require, and it is hereby ordered that an accurate and detailed description of one h		of such compensation and damages to be paid by the owner, or owners, of each	parcel of such land; and be it further
feet in width, with the following modifications and changes in the route and termini which in our judgment the public convenience and welfare require, and it is hereby ordered that an accurate and detailed description of meth		f oet in width, and be it furthe r	
tormini which in our judgment the public convenience and welfare require, and it is hereby ordered that an accurate and detailed description of my			to to morely granted and state rola is orabred many
			n width with the following modification and it is in the

and be it further

RESOLVED, That the County Engineer be and he is hereby directed to cause a record of the proceedings, including the survey and plat and accurate and detailed description of said proposed improvement, to be forthwith entered in the proper road records of said County; and be it further RESOLVED, That the County Engineer proceed to acquire the necessary right of way in accordance with Sections 163.01 to 163.32 inclusive, of the Revised Code.

Clerk, Board of County Commissioners,

Mr.	aerto	Call ,
		0
Mr.	malik	Jee
Mr.	Sargus	all
	- the	0
Adopted the	9th day of September ,1	981

Wm, Lilienthal & Sons, Cambridge, O., 3044 F SP 208	
RESOLUTION O Sec. 5563.01 R.C.	ORDER TOROAD (Open or Close)
IN THE MATTER OF THE	Office of County Commissioners,
	Belmont County, Ohio
	······
Public Road	
The Board of County Commissioners of	
nsession on the	
t the office of	with the following members present.
i the office of	
<i>Mr</i>	moved the adoption of the following Resolution:
WHEREAS, At least ten days have elapsed since the final orde	er of the board in the matter of this improvement, and
WHEREAS, No person, firm or corporation interested, has effected for the set of the set	ected an appeal from our orders in the matter of the above named improvement,
nerejore, be u	
RESOLVED, That it is hereby ordered that the proceedings be	recorded as provided by law, and that said road be 1
7 7 .	
as order hereto, as order hereto	ofore, made on our journal of the date of, 19,
and a copy of this resolution be forwarded to the	Township Trustees.

resulted as follows: Mr. Mr., Clerk, Board of County Commissioners.County, Ohio