, Ohio, FEBRUARY 6, 1984

PUBLIC ROAD PETITION

ST. CLAIRSVILLE

To the Honorable Board of County Commissioners of Belmont County, Ohio:

The undersigned petitioners, freeholders of said County residing in the vicinity of the proposed improvement hereinafter described, respectfully represent that the public convenience and welfare require the VACATION

of ALLEY IN TEMPERANCEVILLE a Public Road on the line hereinafter described, and make

application to you to institute and order proper proceedings in the premises, for **VACATING** such road, the same not being a road on the State Highway System.

The following is the general route and termini of said road:

Beginning at

Beginning at the southwest corner of lot 34 in Temperanceville as recorded in Volume 26, Page 366 of Belmont County Deed Records and Cabinet B, Slide 276 of Belmont County Plat Records, and located in Somerset Twp. Section 33, T.7, R.6; thence east 133 ft. to the southeast corner of lot 34; thence south 16.5ft to the northeast corner of lot 35; -thence west 133ft. to the northwest corner of lot 35; thence north 16.5 ft. to the place of beginning.

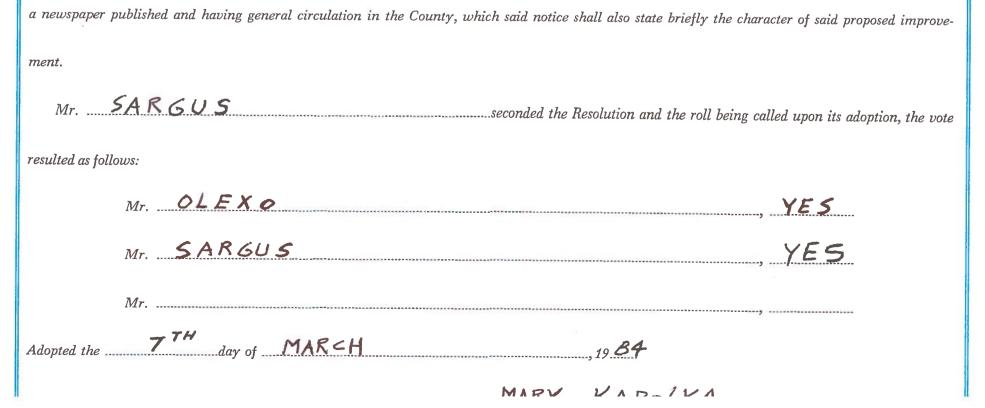
PETITIONERS' NAMES	TAXING DISTRICT OF COUNTY IN WHICH PETITIONER OWNS REAL ESTATE				
A cc I an Ilon	E. Cripenter Somerset Jup 31				

Matilde Haye Ceth Aques utha Stiphen attine & partin Kathleen Miller Hilda Robe Filme Chappel 1 about amiles Hour I Achar

Somewet Jup 37 Momos J. miller Contin Buskhart Comerset Turp 37 Charles & Burkhart Somerant Tun 37 Patrick A Mc Cost Somerset Jup 37 wife malart Sugarant Tury 37 and Carpentin Samuest Imp 37 futly Corrented meralthin 37 Dom S 1/1/1 SAMPRSOF TUN 37 tixula the Faceplin Sozecy root Fup 37 niva, Hughes Somernet Jus 37 19 bert & Heshe lomerset From 37

IMP 888		
Wm. Lilianthal & Sons, Cambridge, O3044.B SP 208		1
	ACE OF VIEW AND OF FINAL HEARING AND N PUBLIC ROAD PETITION	
IN THE MATTER OF THE	Office of County Commissioners,	
VACATION OF ALLEY IN	Belmont County, Ohio	
TEMPERANCEVILLE Public Road.		
Petitioned for by DEBORAH MILLER		
, and ot		
The Board of County Commissioners of Belmont County, Ohio, ma	net in <u>REGULAR</u> session	
n the	, 1984, at the office of THE COMMISSIONERS	
with the following members present:		
	A. J. SARGUS	
	R, E, OLEXO	
Mr. OLEXO	moved the adoption of the following Resolution:	
WHEREAS, A Petition signed by at least twelve freeholders of th	he County residing in the vicinity of the proposed improvement has been pre-	
nted to this Board of County Commissioners requesting said Board to.	VACATE ALLEY IN TEMPERANCEVIL	LE
a Public Road	as described therein; therefore, be it	
RESOLVED, That the day of APRIL	, 19.84, at 2:00 o'clock P.M., be fixed as the date when	
e will view the proposed improvement, on which date we will meet at.	THE SITE	
nd go over the line of said proposed improvement; and be it further		
RESOLVED, That the <u>ATH</u> day of <u>APRIL</u>	, 19 84, at 10:00 o'clock A M., be fixed as the date for	
final hearing thereof, which hearing will be at the office of the Board	l; and be it further	
RESOLVED, That the Clerk of this Board be andhe is hereby	by directed to give notice of the time and place for both such view and hearing	
publication once a week for two consecutive weeks in the	MES <u>LEADER</u>	

 \square



Wm. Lillenthal & Sons, Cambridge, O3044-C SP SP 208	IMP. 888
RESOLUTION - UPON VIEW	OF PROPOSED IMPROVEMENT
IN THE MATTER OF THE VACATION OF ALLEY IN TEMPERANCEVILLE Public Road	Office of County Commissioners, Belmont County, Ohio
The Board of County Commissioners of Belmont County, Ohio, met on the day of APRIL, 19.8	
with the following members present:	,
	A. J. SARGUS
	R.E. OLEXO
	C.A. LINCH
Mr. LINCH	moved the adoption of the following Resolution:
WHEREAS, On the day of APR1L	, 19 B4 , the time heretofore fixed for view of the
	urisdiction in said matter, went upon the line of said proposed improvement after full investigation and due consideration of all the facts and conditions
	fficient public importance to instruct the County Engineer to make an accurate tion of the proposed improvement describing the center line and right of way
Said County Engineer shall also furnish an accurate and detailed de in the event the proposed improvement be made, together with the name	escription of each tract of land which he believes will be necessary to be taken e of each owner.
	r, set stakes at the termini of each right of way line and at all angles between that the bounds of the proposed improvement may be discernible to property
RESOLVED That the said County Engineer be and he is hereby di	rected to make a report in writing to this Board, on or before the

day of APRIL, 19.84, the date fixed for the final hearing, setting forth his opinion either for or against said proposed improvement, and the width to which said improvement shall be opened, which shall not be less than thirty feet; said report shall be accompanied by said plat and detailed and accurate descriptions, and filed with the County Commissioners, and this cause is continued until said date.

Mr. OLEX C resulted as follows: Mr. LINCH YES Mr. OLEXO YES Mr. SARGUS YES Adopted the 2ND day of APR12, 19.84 PATRICIA BITTENGLE Clerk, Board of County Commissioners,

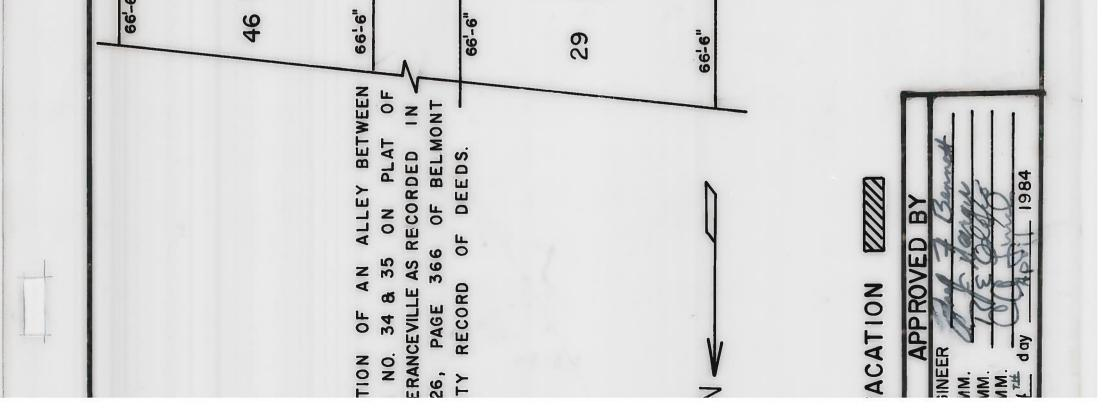
REPORT OF COUN	NTY ENGINEER
IN THE MATTER OF THE	County Engineer's Office,
VACATION OF ALLEY IN	Belmont County, Ohio
TEMPERANCEVILLE Public Road	APRIL 4 ,1984
Public Road	
the Board of County Commissioners of Belmont County, Ohio:	
The undersigned in obedience to your order dated APRIL	2ND, 19.84, proceeded on the $3RD$
ay of APRIL, 1984, to make an accura	
espectfully submits the following report:	
In the opinion of the undersigned the proposed improvement should	be granted.
The middle to which said in , and it should be apprend in	- foot
	the transfer of the ball and the state of the state of the
the taken in the court of proposed improved in the second s	has a with the new of each second and a start protocol and a start proto
An accurate and detailed description of the proposed improvement describ	has a which the senter line and right of way lines follows:
	bing therein the center line and right of way lines follows: CHED PLAT
SEE ATTAC	CHED PLAT
	CHED PLAT



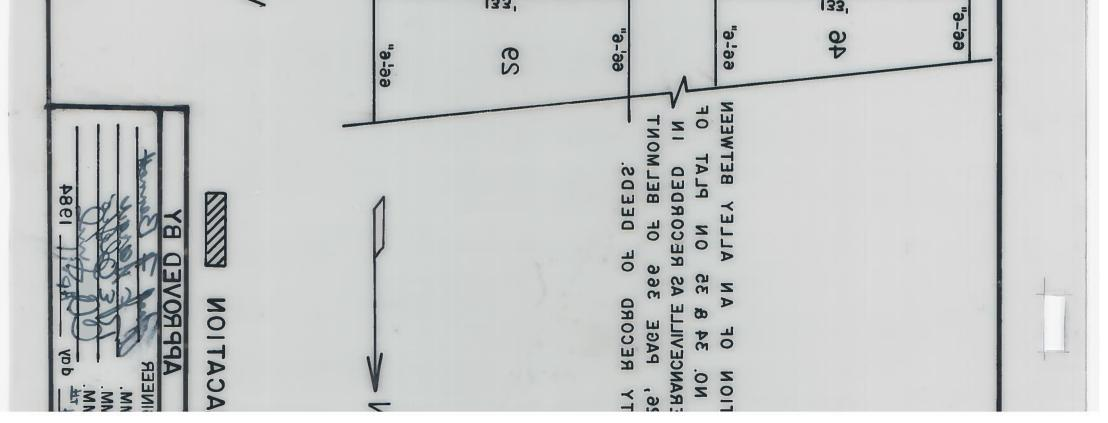
li.	133,			_	,221	and the second second	
66-6"	38	66-6"		66'-6"	37	66 ⁻ 6 "	
	133,		•		7 ,521		
	39	66-6"		66-6"	36	66'-6"	
	133,				133, Z		
66'-6"	64	66 ¹ 6"		6646"	ידר, מסעאבם אי דר, מסעאבם	V. 454 6 6 7 7 7 7 8 7 8 8 7 8 7 8 7 8 7 8 7 8	
Ŷ	I33, VLLEY			10	133,	14044	
16-6		_		<u>ie</u>	с снивсн		-
66 -6	'EEI 4	66'-6"	EET	66'-6"	181.9 24 4	۷. 40! 6. 0_ CATHOLI	
66-6"		66'-6"	STRI	66'-6"	ноячно с	ه. • CATHOLIG	
9	42	99		9	P. 181	104.401	
25'	132, O	25			HORUHO, EEI O	o CATHOLI	888
14-6"	43b	14-'6"	TA	66'-6"	181.9 20 21	00 00 10† %	ARA ON GMI
	133,	-	E	-	133' CHURCH		4
66'-6"	44	66'-6''	MARIETTA	66'-6"	181.9	V. 401	
16 ⁻ 6 ¹	ALLEY	16 ⁻ 6		19-9	Zrd		
	133,			-	133,		
66'-6"	45	66-6"		66'- 6"	30	66'-6"	
2	133,			-	133,		
" - 6"		=		-			

-

ACATION OF AN ALLEY IN TEMPERANCEVILLE RECORDED IN VOL 26. PAGE 366 SOMERSET TOWNSHIP SECTION 33, T7, R6 BELMONT COUNTY, OHIO FRED F. BENNETT COUNTY, OHIO 0 25 50 SCALE 100 ISO



133' 133, ee-e .. ee-e. ee-e. ee-e. 38 33 133, 133 ee-e" 66-6" ee-e. 0-99 36 39 o .' CARPENTER, I33' 133, DONALD ee-e. 66-6" 66-6" 4 P. 545 V. 454 133, 133, VACATION OF AN ALLEY IN TEMPERANCEVILLE ALLEY 10-0 ACATE CONNLA ENGINEEB CATHOLIC сниксн 00-00 m ee-e ee-e" ee-e. 34 Ŧ — V. 401 P. 181 STREE 133, 133, CATHOLIC CHURCH SOWERSET TOMNSHIP SECTION 33, 17 Be ee-e ee-e. ee-e. 00'-0" Лg 33 42 OIHO , YTHUOD PAGE 366 P. 181 V. 401 IW5 NO 888 CATHOLIC 133, CHURCH 0 133' Se S2 00 06-6" 00-0" RECORDED IN VOL. Se. 35 SCALE 43 p 14-6" ATT 14-6" P. 181 V. 401 °°° °°° ■CATHOLIC CHURCH Od 133, MARIE 19-'99 BELWONT ee-e. 66-6" F. BENNET F 3 . P. 181 V. 401 6-6 9-9 16-6 3rd ALLEY 133' 133, EBED 66-6 ee-e "a-'aa 00'-0 45 30 133' 133'



	NTING PROPOSED IMPROVEMENT ERING RECORD, ETC.
IN THE MATTER OF THE	Office of County Commissioners,
VACATION OF ALLEY IN	Belmont County, Ohio
TEMPERANCEVILLE Public Road	
	hio, met in REGULAR
n the	, 19. 84 , at the office of
	A. J. SARGUS
	R.E. OLEXO
	C.A. LINCH
Ingineer, and said report having been read in open session, the nprovement for the public convenience or welfare and offered e ons; and WHEREAS, Said Board has considered said report and all t pre, be it RESOLVED, That said Board of County Commissioners do fi RESOLVED and determined to proceed with said improvem which be address the part of the tank a fully of the tank of the tank of the tank a fully of the tank of the tank of the tank of the tank a fully of the tank of the tank of the tank of the tank of the tank a fully of the tank of the	
were to included in this order and made a part hereof the mean	aparting schedule within forth the names if each benefited Medowners, a pe
RESOLVED and determined to proceed with said improvem	compensation and damages to be paid by the owner, or owners, of each parcel tent only upon the condition that the compensation and damages or such part lowners owning lands within the vicinity who will be benefited by the improv- ing the opinion of this Board PC and Commissioners that the improv- be paid from the County Treasury. Or for the owner, the first bandward
al and the general distances of the distances of the	
a support of such that said proposed improvement be also	find had any state of the state of the state of the
RESOLVED. That said improvement as set forth and defined	d in said report, survey, plat and detailed and accurate descriptions as filed
annual Engineer be and the same is hereby granted and said roa	d is hereby ordered NACATED
ti ana be il further	and start the start of the star
Builty Engineer be and the same is hereby granted and sala road Barrier ; and be it further Barrier with said incomparison	

11

in af

and be it further

RESOLVED, That the County Engineer be and he is hereby directed to cause a record of the proceedings, including the survey and plat and accurate and detailed description of said proposed improvement, to be forthwith entered in the proper road records of said County; and the set RESERVED. The the County Engine a proved to anythe the second y right of any in member

Mr. OLEXO resulted as follows:

Mr. LINCH YES Mr. OLEXO, YES

Mr. SARGUS YES Adopted the 4TH day of APRIL ,19 84

PATRICIA BITTENGLE ASSISTANT Clerk, Board of County Commissioners,

Wm. lilienthal & Sons, Cambridge, O3044-F SP of Sec. 5563.01 R.C.	TO <u>Close</u> ROAD Close)	
IN THE MATTER OF THE VACATION OF ALLEY IN TEMPERANCEVILLE Public Road	Office of County Commissioners, Belmont County, Ohio	
The Board of County Commissioners of BELMONT		
in $REGULAR$ session on the 25 (Regular or THE COMMISSIONERS with		, 19 <u>84</u> ,
	1. J. SARGUS R.E. OLEXO	
	E.A. LINCH	
Mr. LIN CH WHEREAS, At least ten days have elapsed since the final order of the b		
WHEREAS, No person, firm or corporation interested, has effected an o therefore, be it	appeal from our orders in the matter of the above named im	provement,
RESOLVED, That it is hereby ordered that the proceedings be recorded		
and a copy of this resolution be forwarded to the $50MERS$, 19 S . Z .,
Mr. OLEXO	onded the Resolution and the roll being called upon its adoption	on the vote

resulted as follows.

12

Mr. LINCH YES Mr. OLEXO YES Mr. SARGUS, YES Adopted the 25-TT day of APRIL ,19.84 MARY KAPOLKA Clerk, Board of County Commissioners. BELMONT County, Ohio -----