(Table

PUBLIC ROAD PETITION

	2 02 20 20 20 20 20 20 20 20 20 20 20 20		
	St. Clairsville	, Ohio,, 19,	
To the Honoral	ble Board of County Commissioners of Belmont County, Ol	hio:	
The unders	signed petitioners, freeholders of said County residing in the vi	icinity of the proposed improvement hereinafter described, respectfully	
represent that t	he public convenience and welfare require the VOCO	rting	
of Wash	ington Township Road 113	2 Public Road on the line hereinafter described, and make	
application to y	ou to institute and order proper proceedings in the premises	s, for vacating	
such road, the s	ame not being a road on the State Highway System.		
The follow	ing is the general route and termini of said road:		
Beginning	at the intersection of	f Belmont County Road 86 and Washington	
	Township Road 113, said intersection being	ng N39°-17'-39.3" W 1563.30 feet from	
	a concrete monument marking the Southeast	t corner of Section 29, T-5, R-L	
	Washington Township, Belmont County, Ohio	o, (Bearing of East boundary line of	
The state of the s	Section 29 being N3°-29'-50"E) thence wit	th the centerline of Washington Township	
	Road 113 the following 28 courses and dis	stances (1) N87°-52'-44"E 54.04 feet (2)	
- Car	N18°-03'-20"E 238.76 feet (3) N9°-31'-38"E 145.00 feet (4) N1°-03'-39"W 100.02 feet		
+	(5) N14°-12'-24"W 244.48 feet (6) N1°-40'-06"E 103.04 Feet (7) N13°-22'-43"E 380.32 ft.		
	(8) N21°-04'-39"E 102.88 ft. (9) N13°-06'-59"E 105.76 ft. (10) N37°-22'-33"E 181.21 ft.		
a proper service servi	(11) N46°-56'-43"E 187.49 ft. (12) N59°-54'-37"E 123.66 ft. (13) N74°-59'-28"E 142.87 ft.		
A Walley Company	(14) N89°-33'-09"E 256.01 ft. (15) N79°-21'-03" E 238.10, passing at 1+86.95 a point on		
	the East bounday line of said Section 29, (16) S82°-23'-01"E 173.53 ft. (17) N81°-01'-39"E		
and the state of t	96.18 ft. (18) N74°-44'-42"E 159.62 ft. (19) S89°-25'-58"E 101.00 ft. (20) S69°-26'-38"E		
68.35 ft. (21) S46°-31'-29"E 186.04 ft. (22) S62°-58'-09"E 110.02 ft. (23) S89°-06'-42"E			
129.02 dt. (24) N72°-15'-49"E 259.33 ft. (25) N86°-54'-55"E 167.24 ft. (26) N76°-36'-27		N86°-54'-55"E 167.24 ft. (26) N76°-36'-27"E	
had govern the state of the sta	129.52 ft. (27) N66°-26'-05"E 102.55 ft. (28) N49°-10'-14"E 136.12 To a point in the center-		
# 000 m	line of Washington Township Road No. 101. Said point is the terminus of the road to be		
	vacated and is located N31°-49'-03.5"E 3639.7	9 feet from a concrete monument marking the	
400	Southwest corner of Section 23, T-5, R-4, Was	hington Township.	
70			
Dated this.	day of	, A. D. 19	
	PETITIONERS' NAMES	TAXING DISTRICT OF COUNTY IN WHICH PETITIONER OWNS REAL ESTATE	
	THE NACCO MINING COMPANY	Washington Township	
	aulles Thosan	Switzerland of Ohio Local School District	
	President		

Wm, Liftenthal & Sons, Cambridge, O.—89964-B

RESOLUTION—FIXING TIME AND PLACE OF VIEW AND OF FINAL HEARING AND NOTICE THEREOF ON PUBLIC ROAD PETITION

IN THE MATTER OF THE Vacation of Washington Township Road # 113 Public Road. Petitioned for by Nacco Mining Co., and others.		
The Board of County Commissioners of Belmont County, Ohio, met in regular session on the 9th day of March, 1983, at the office of the Commissioners		
with the following members present:	A. J. Sargus C. A. Linch	
	moved the adoption of the following Resolution:	
WHEREAS, A Petition signed by at least twelve freeholders of the County residing in the vicinity of the proposed improvement has been presented to this Board of County Commissioners requesting said Board to Vacate Washing ton Township. Road No. 113 a Public Road as described therein; therefore, be it RESOLVED, That the 4 th day of April 1983, at 2:00 o'clock P.M., be fixed as the date when		
we will view the proposed improvement, on which date we will meet at the 5ite and go over the line of said proposed improvement; and be it further RESOLVED, That the 6th day of April 1983, at 10:00 o'clock A.M., be fixed as the date for		
a final hearing thereof, which hearing will be at the office of the Board; and be it further RESOLVED, That the Clerk of this Board be and		
by publication once a week for two consecutive weeks in the Times Leader a newspaper published and having general circulation in the County, which said notice shall also state briefly the character of said proposed improve-		
	seconded the Resolution and the roll being called upon its adoption, the vote	
resulted as follows: Mr. Sargus Mr. Linch	, Yes	
Adopted the 9th day of March		

Wm. Lilienthal & Sons, Cambridge, O.—89964-C SP 🚅 🗫

RESOLUTION—UPON VIEW OF PROPOSED IMPROVEMENT ORDER TO COUNTY ENGINEER

IN THE MATTER OF THE Vacating Washington Township Road # 113 Public Road.	Office of County Commissioners, Belmont County, Ohio	
	regular session Rat the office of the Commissioners	
with the following members present:	, at the office of	
atili the following members present.	A. J. Sarqus	
	R. E. Olexo	
	C. A. Linch	
Mr. Linch	moved the adoption of the following Resolution:	
proposed improvement, we, the Board of County Commissioners having ju	, 1983, the time heretofore fixed for view of the risdiction in said matter, went upon the line of said proposed improvement fter full investigation and due consideration of all the facts and conditions	
RESOLVED, That we do find and consider said improvement of sufficient public importance to instruct the County Engineer to make an accurate survey and plat of the same, and furnish an accurate and detailed description of the proposed improvement describing the center line and right of way lines thereof.		
Said County Engineer shall also furnish an accurate and detailed descin the event the proposed improvement be made, together with the name of	cription of each tract of land which he believes will be necessary to be taken of each owner.	
Said County Engineer shall also, at the time of making such survey, set stakes at the termini of each right of way line and at all angles between such termini, and at sufficient other points on the right of way lines so that the bounds of the proposed improvement may be discernible to property owners and other interested persons; and be it further		
RESOLVED, That the said County Engineer be and he is hereby directed to make a report in writing to this Board, on or before the day of April 1983 the date fixed for the final hearing, setting forth his opinion either for or against said proposed improvement, and the width to which said improvement shall be opened, which shall not be less than thirty feet; said report shall be acompanied by said plat and detailed and accurate descriptions, and filed with the County Commissioners, and this cause is continued until said date.		
Mr. Olexo resulted as follows:	seconded the Resolution and the roll being called upon its adoption, the vote	
Mr. Linch	, Yes	
Mr. Olexo	, Yes	
Mr. Sargus	Yes.	
Adopted the 4th day of April		
	Patricia Bittengle, Assistant	

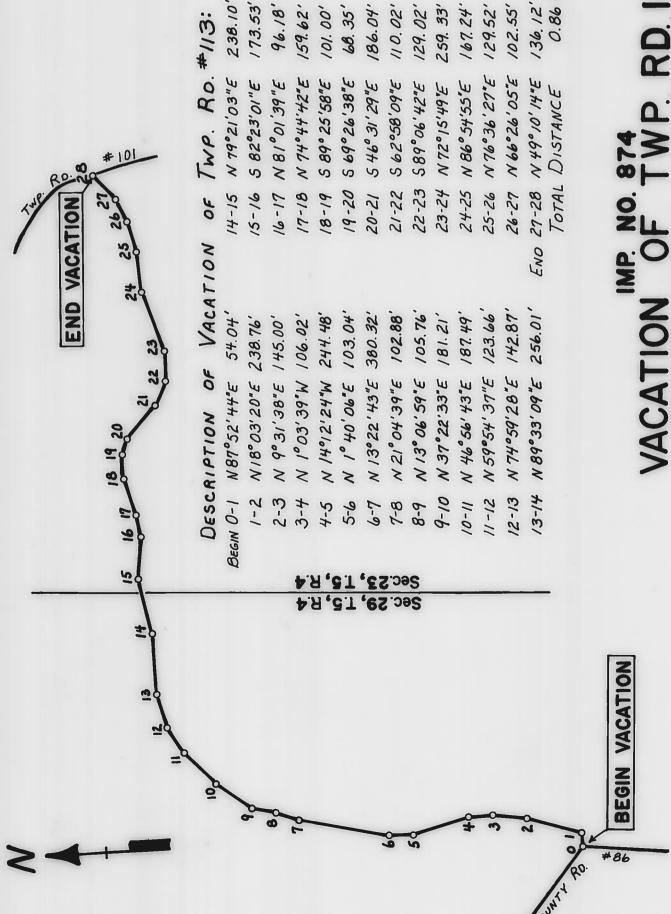
Wm. Lilienthal & Sons, Cambridge, O.—89964-D

SP

REPORT OF COUNTY ENGINEER

IN THE MATTER OF THE	County Engineer's Office,
Vacation of Washington	Belmont County, Ohio
Township Road No. 113 Public Road.	April 6 , 1983
To the Board of County Commissioners of Belmont County, Ohio:	
The undersigned in obedience to your order dated APTI day of 1983, to make an accur	
19-7	ate survey and plat of the Public Road proposed to be improved, and
respectfully submits the following report:	
In the opinion of the undersigned the proposed improvement should	
The width to which said improvement should be opened is	
An accurate survey and plat, and an accurate and detailed description	of each tract-of land which the undersigned County Engineer-believes-will
be necessary-to-be-taken in the event the proposed improvement be made, toge	ther with the name of each-owner, accompany-this-report-and-are-made
a part hereof.	
An accurate and detailed description of the proposed improvement descri	ibing therein the center line and right of way lines follows:
"see attached	plat"
The undersigned recommends the following changes in the proposed impro	ovement which in his judgment should be made in the event the proposed
improvement be granted, to-wit:	
	w:

And FRom MA DE

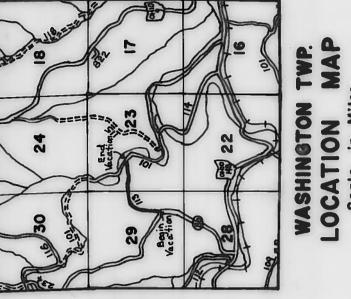


RD WASHINGTON TOWNSHIP

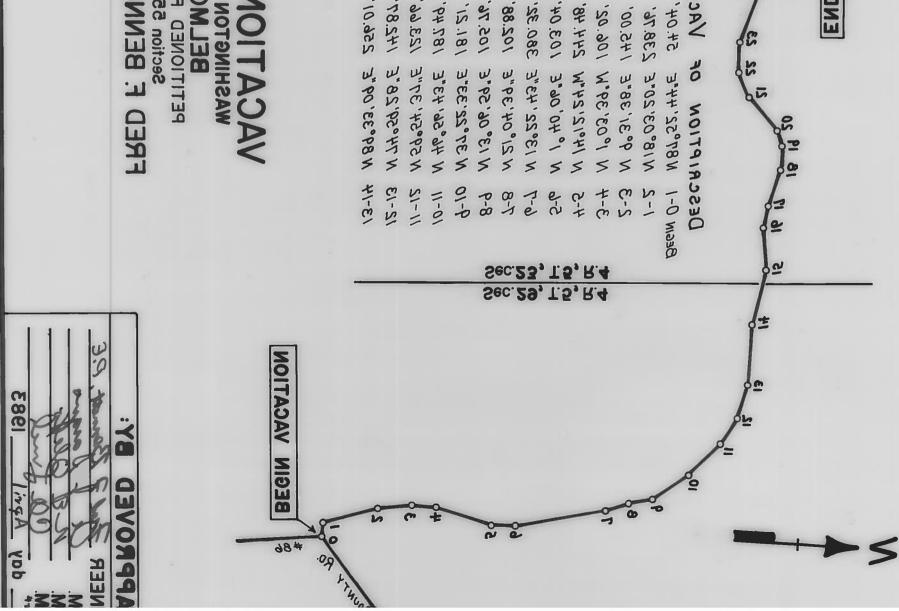
Sec 238 29, T. 5, R. ITY, OHIO

BELMONT COUNTY, OHIO
PETITIONED FOR BY NORTH AMERICAN COAL CO.
Section 5553.04 OHIO REVISED CODE

ENGINEER COUNTY |" = 400 Scale: FRED F. BENNETT,







EKED E BENNELL' CONNILA ENGINEEK

section 2223'04 OHIO BEAIZED CODE

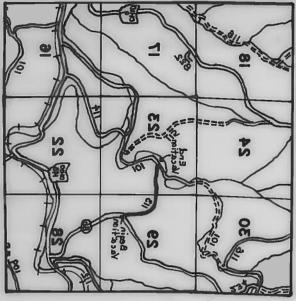
BETWONI CONNILA' OHIO

AVZHINGLON 10ANZHIB 260'538'53'I'2''8'4

NACATION OF TWP RD 113

91:M 08.0 136.15, 181.00 238.10 105.22, 158.55, 10554. 526 33, 68.35 150 DE 186.04. 133.53 110.05 128.05. 101.00 IMP BO #113: NPP.5P.02.E ENO 51-58 WARD, 10, 14.E N 16,39,53.E M 14.51,03.E N 24.45.E 2 Pd. 50,38,E 2 65,28,08,E 2 84. 52,28,6 284,00,45.E 2 85,53,01,E N 86, 24,22, E N 35012, Ad.E 3 48, 31, 54, E J" PE' 10° 18 M JOTAL DISTANCE 55-53 52-56 21-55 19-50 54-52 45-ES 25-05 15-05 81-51 11-01 12-16 14-12 18-14 OF DESCRIPTION OF VACATION 526.01, 145.84 123.66 185 44. 105.76 105.88 103.04. 181.21 380.32 M 14015, 54, M 544. 48, N 1003, 34,M 100.05, M 6.31,38"E 142'00, M18,03,50,E 538.1P.

FOCATION MAP
AVEHINGTON TWE



101

END VACATION

SP SP

RESOLUTION—GRANTING PROPOSED IMPROVEMENT ORDERING RECORD, ETC.

IN THE MATTER OF THE	Office of County Commissioners,
Vacation of Washington	Belmont County, Ohio
Township Road No. 113	
	1
The Board of County Commissioners of Belmont County, Ohio, met in.	regular session
on the day of day of April with the following members present:	, 1983, at the office of the Commissioners
	A. J. Sarqus
	A. J. Sargus R. E. Olexo
	······
WHEREAS, This day this matter came on to be heard on the report, so Engineer, and said report having been read in open session, the Board processons; and whereas and board has considered said report and all the testimon	moved the adoption of the following Resolution: urvey, plat and detailed and accurate description as filed by the County ceeded with the hearing of testimony bearing upon the necessity of the said r against going forward with the proposed improvement by interested per- ny offered, and all the facts and conditions pertaining to said matter; there
RESOLVED and determined to proceed with said improvement only up as this Board may deem reasonable and just be paid-by-the landowners own On-failure-of-such-benefited landowners to pay-such-compensation and do of	amages as may be adjudged against them by the day day d that said proposed improvement be abandoned. It is further ordered that
there-be-included-in-this-order-and-made-a-part-kereof-the-accompanying-s description-of-such-land-and-a-statement-of-the-amount-of-such-compensate land; and be it further RESOLVED and determined to proceed with said improvement only up as this Board may deem reasonable and just be paid by the landowners own	ion and damages to be paid by the owner, or owners, of each parcel of such
and the balance, if any, be paid out of the County Treasury, it being the open sufficient importance to cause all compensation and damages to be paid from	inion of this Board of County Commissioners that the improvement is not of
such compensation and damages as may be adjudged against them by the it is hereby determined that said proposed improvement be abandoned. It is the accompanying schedule setting forth the names of such benefited lands of such compensation and damages to be paid by the owner, or owners, of RESOLVED, That said improvement as set forth and defined in said rep	s-further-ordered-that-there be included in this order and made-a-part-hereof- owners, a-pertinent-description-of-such-land-and a statement-of the amount
County Engineer be and the same is hereby granted and said road is hereby	
jeoi in-wain ; and be it further	e same is hereby granted and said road is ordered
termini which in our judgment-the-public-convenience and welfare require, as	feet-in-width, with the following-modifications and changes in the route and nd it is hereby ordered that an accurate and detailed description of such
modifications and changes-be entered on our Journal;	
·and be it further	
and detailed description of said proposed improvement, to be forthwith enter	o cause a record of the proceedings, including the survey and plat and accurate red in the proper road records of said County; and be it further sary right-of-way in accordance with Sections 163.01 to 163.32 inclusive, of
Mr. Saraus resulted as follows:	seconded the Resolution and the roll being called upon its adoption the vote
Mr. Olexo	, Yes
Mr. Sargus	
<i>Mr</i>	
Adopted the Leth day of April	
	Patricia Bittengle, Assistant

SP 💮

RESOLUTION—ORDER Sec. 5563.01 R.C.		CLOSE	ROAD
		(Open or Close)	

IN THE MATTER OF THE	Office of County Commissioners,		
Vacating Washington Township Road No. 113	Belmont County, Ohio		
Township Road No. 113 Public Road.			
The Board of County Commissioners of Belmont	County, Ohio, met		
in regular session on the 18th (Regular or Special)	day of April , 1983,		
at the office of the Commissioners u	vith the following members present:		
-	A. J. Sargus		
	R. E. Olexo		
	C. A. Linch		
Mr. Linch	noved the adoption of the following Resolution:		
WHEREAS, At least ten days have elapsed since the final order of the	board in the matter of this improvement, and		
WHEREAS, No person, firm or corporation interested, has effected an therefore, be it	appeal from our orders in the matter of the above named improvement,		
RESOLVED, That it is hereby ordered that the proceedings be recorded as provided by law, and that said road be 1. Vacated			
, as order heretofore, ma	de on our journal of the date of April 6, 1983,		
and a copy of this resolution be forwarded to the Washing	e e e e e e e e e e e e e e e e e e e		
	econded the Resolution and the roll being called upon its adoption the vote		
resulted as follows:			
Mr. Linch			
Mr. Olexo	, Yes		
Mr. Sargus	, Yes		
Adopted the 18+6 day of April	, 19.83		
	M 12 11.		
,	Mary Kapolka Clerk, Board of County Commissioners.		
	Belmont County, Ohio		