ST. CLAIRSVILLE, Ohio, JUNE 15TH

To the Honorable Board of County Commissioners of Belmont County, Ohio:

The undersigned petitioners, freeholders of said County residing in the vicinity of the proposed improvement hereinafter described, respectfully represent that the public convenience and welfare require the VA < ATION

of PART OF C. H. #3 a Public Road on the line hereinafter described, and make

such road, the same not being a road on the State Highway System.

Wm. Lillenthal & Sons, Cambridge, O.-89964-A

The following is the general route and termini of said road:

Beginning at SEE ATTACHED MAP

NOTE THIS PORTION OF COUNTY ROAD 3 TO BE VACATED WAS A PART OF STATE ROUTE 149 \$ WHEREBY, A PORTION OF STATE ROUTE 149 (FORMERLY COUNTY HIGHWAY NO. 3) WAS RELOCATED. CERTAIN PORTIONS OF STATE ROUTE 149 WERE NOT NEEDED FOR THE NEW RELOCATION AND BY ENTRY ON THE JOURNAL OF THE DIRECTOR OF TRANSPORTATION, VOL 64 PAGE 962, DATED SEPTEMBER 27, 1979, THE PORTIONS WERE TURNED OVER TO BELMONT COUNTY EFFECTIVE DETOBER 5, 1979 AS COUNTY HIGHWAY NO 3. (SEE ATTACHED MAP.) AREA TO BE VACATED IS IN RED

A PORTION OF COUNTY HIGHWAY NO 3 IS ON ROSCOE KLEE'S PROPERTY IN PULTNEY TWP. SECTION 36 T2 R3, FROM STATION 105 ON CENTERLINE SURVEY OF S.R. # 149; N. 24° 30' EAST 210 FEET I TO THE RIGHT-OF WAY LINE OF STATE ROUTE # 149 AND TO PLACE OF BEGINNING FOR VACATION OF PART OF COUNTY HIGHWAY NO 3; THENCE FROM PLACE OF BEGINNING N. 16 WEST 85' I THENCE N. 57° WEST 60' I THENCE S. 85°-30' WEST 80' THENCE S. 88° 30' WEST 470' I TO END OF WACATION

Dated this JUNE	
PETITIONERS' NAMES	1 2413

...., A. D. 19. TAXING DISTRICT OF COUNTY IN WHICH

PETITIONER OWNS REAL ESTATE

IMP # 849

19.81

Grace Hartley & lelin L. Fitch Charles E. Awell ant M. Masch

Brank files coa L. Kles Roa Frances J. Klee. Helde St John Carl R. Aleath Ju. Vennon L. Trigg Bose Anil line ighand C Le collard

Wm, Lilienthal & Sons, Cambridge, O,89964-B SP	
	ACE OF VIEW AND OF FINAL HEARING AND
NOTICE THEREOF	ON PUBLIC ROAD PETITION IMP #
IN THE MATTER OF THE	Office of County Commissioners,
ACATION OF PART OF C.H. #3	Belmont County, Ohio
PULTNEY TWP.	
Public Road. etitioned for by FRANK KLEE (ETAL)	
, and	others.
The Board of County Commissioners of Belmont County, Ohio,	met in REGULAR session
a the JUNE day of	19 81, at the office of THE COMMISSIONERS
ith the following members present:	
	A. J. SARGUS
	R.E. OLEXO
	C.A. LINCH
Mr. LINCH	moved the adoption of the following Resolution:
1747	
WHEREAS, A Petition signed by at least twelve freeholders of	f the County residing in the vicinity of the proposed improvement has been pre-
nted to this Board of County Commissioners requesting said Board	to VACATE PART OF C.H.#3
a Public Roa	ad as described therein; therefore, be it
RESOLVED, That the 20 day of JUL	19. 81, at 1:30 o'clock P. M., be fixed as the date when
e will view the proposed improvement, on which date we will meet	at THE SITE
nd go over the line of said proposed improvement; and be it furthe	er
RESOLVED, That the 22 ND day of JULY	, 19.81, at 10:00 o'clock A.M., be fixed as the date for
	ard; and be it further
final hearing thereof, which hearing will be at the office of the Boo	
	reby directed to give notice of the time and place for both such view and hearing

a newspaper published and having general circulation in the County, which said notice shall also state briefly the character of said proposed improve ment. Mr. OLEXO resulted as follows: Mr. SARGUS Mr. OLEXO Mr. LINCH Adopted the 22^{NP} day of JUNE, 19.81 MADIE VAPALLA

Wm, Lilienthal & Sons, Cambridge, O,89964-C SP	
RESOLUTION—UPO	ON VIEW OF PROPOSED IMPROVEMENT
OF	RDER TO COUNTY ENGINEER
	IMP. #849
IN THE MATTER OF THE	1
VACATION OF PART OF CH #3	Office of County Commissioners,
PULTNEY TWP.	
Public Road.	
The Board of County Commissioners of Belmont Coun	nty, Ohio, met in REGULAR session
on the	, 19 81, at the office of THE COMMISSIONERS
with the following members present:	
	1 1 6 1 1 6 1 1 1
	A. J. SARGUS
	R. E OLEXO
	C.A. LINCH
M. T.INCH	moved the adoption of the following Perclution.
Mr. LINCH	moved the adoption of the following Resolution:
WHEREAS, On the 20 TH day of JUL	- Z, 19.8.1., the time heretofore fixed for view of the
WHEREAS, On the <u>20</u> TH day of <u>JUD</u> proposed improvement, we, the Board of County Commission and made personal view of the proposed route and termina	oners having jurisdiction in said matter, went upon the line of said proposed improvement
WHEREAS, On the <u>20</u> TH day of <u>JUD</u> proposed improvement, we, the Board of County Commission and made personal view of the proposed route and termina	oners having jurisdiction in said matter, went upon the line of said proposed improvement
WHEREAS, On the <u>20</u> TH day of <u>JUD</u> proposed improvement, we, the Board of County Commission and made personal view of the proposed route and termina pertaining thereto; therefore, be it	and the consideration of the said matter, went upon the line of said proposed improvement is thereof, and after full investigation and due consideration of all the facts and conditions
WHEREAS, On the <u>20</u> TH day of <u>JUD</u> proposed improvement, we, the Board of County Commission and made personal view of the proposed route and termina pertaining thereto; therefore, be it RESOLVED, That we do find and consider said impro	oners having jurisdiction in said matter, went upon the line of said proposed improvement i thereof, and after full investigation and due consideration of all the facts and conditions ovement of sufficient public importance to instruct the County Engineer to make an accurate
WHEREAS, On the <u>20</u> TH day of <u>JUD</u> proposed improvement, we, the Board of County Commission and made personal view of the proposed route and termina pertaining thereto; therefore, be it RESOLVED, That we do find and consider said impro- survey and plat of the same, and furnish an accurate and de	oners having jurisdiction in said matter, went upon the line of said proposed improvement i thereof, and after full investigation and due consideration of all the facts and conditions ovement of sufficient public importance to instruct the County Engineer to make an accurate
WHEREAS, On the <u>20</u> TH day of <u>JUD</u> proposed improvement, we, the Board of County Commission and made personal view of the proposed route and terminal pertaining thereto; therefore, be it RESOLVED, That we do find and consider said impro- survey and plat of the same, and furnish an accurate and do lines thereof.	2.2, 19.8.1., the time heretofore fixed for view of the oners having jurisdiction in said matter, went upon the line of said proposed improvement i thereof, and after full investigation and due consideration of all the facts and conditions povement of sufficient public importance to instruct the County Engineer to make an accurate tetailed description of the proposed improvement describing the center line and right of way
WHEREAS, On the <u>20</u> TH day of <u>JUD</u> proposed improvement, we, the Board of County Commission and made personal view of the proposed route and terminal pertaining thereto; therefore, be it RESOLVED, That we do find and consider said impro- survey and plat of the same, and furnish an accurate and do lines thereof. Said County Engineer shall also furnish an accurate a	A, 19.81., the time heretofore fixed for view of the oners having jurisdiction in said matter, went upon the line of said proposed improvement i thereof, and after full investigation and due consideration of all the facts and conditions ovement of sufficient public importance to instruct the County Engineer to make an accurate etailed description of the proposed improvement describing the center line and right of way and detailed description of each tract of land which he believes will be necessary to be taken
WHEREAS, On the <u>20</u> TH day of <u>JUD</u> proposed improvement, we, the Board of County Commission and made personal view of the proposed route and terminal pertaining thereto; therefore, be it RESOLVED, That we do find and consider said impro- survey and plat of the same, and furnish an accurate and do lines thereof.	A, 19.81., the time heretofore fixed for view of the oners having jurisdiction in said matter, went upon the line of said proposed improvement i thereof, and after full investigation and due consideration of all the facts and conditions ovement of sufficient public importance to instruct the County Engineer to make an accurate etailed description of the proposed improvement describing the center line and right of way and detailed description of each tract of land which he believes will be necessary to be taken
WHEREAS, On the <u>20</u> TH day of <u>JUD</u> proposed improvement, we, the Board of County Commission and made personal view of the proposed route and terminal pertaining thereto; therefore, be it RESOLVED, That we do find and consider said impro- survey and plat of the same, and furnish an accurate and do lines thereof. Said County Engineer shall also furnish an accurate a in the event the proposed improvement be made, together to	A, 19.8, the time heretofore fixed for view of the oners having jurisdiction in said matter, went upon the line of said proposed improvement i thereof, and after full investigation and due consideration of all the facts and conditions ovement of sufficient public importance to instruct the County Engineer to make an accurate etailed description of the proposed improvement describing the center line and right of way and detailed description of each tract of land which he believes will be necessary to be taken

day of JVLY, the date fixed for the final hearing, setting forth his opinion either for or against said proposed improvement, and the width to which said improvement shall be opened, which shall not be less than thirty feet; said report shall be acompanied by said plat and detailed and accurate descriptions, and filed with the County Commissioners, and this cause is continued until said date.

Mr. OLEXO seconded the Resolution and the roll being called upon its adoption, the vote resulted as follows:

Mr. SARGUS, YES


Mr. OLEXO YES

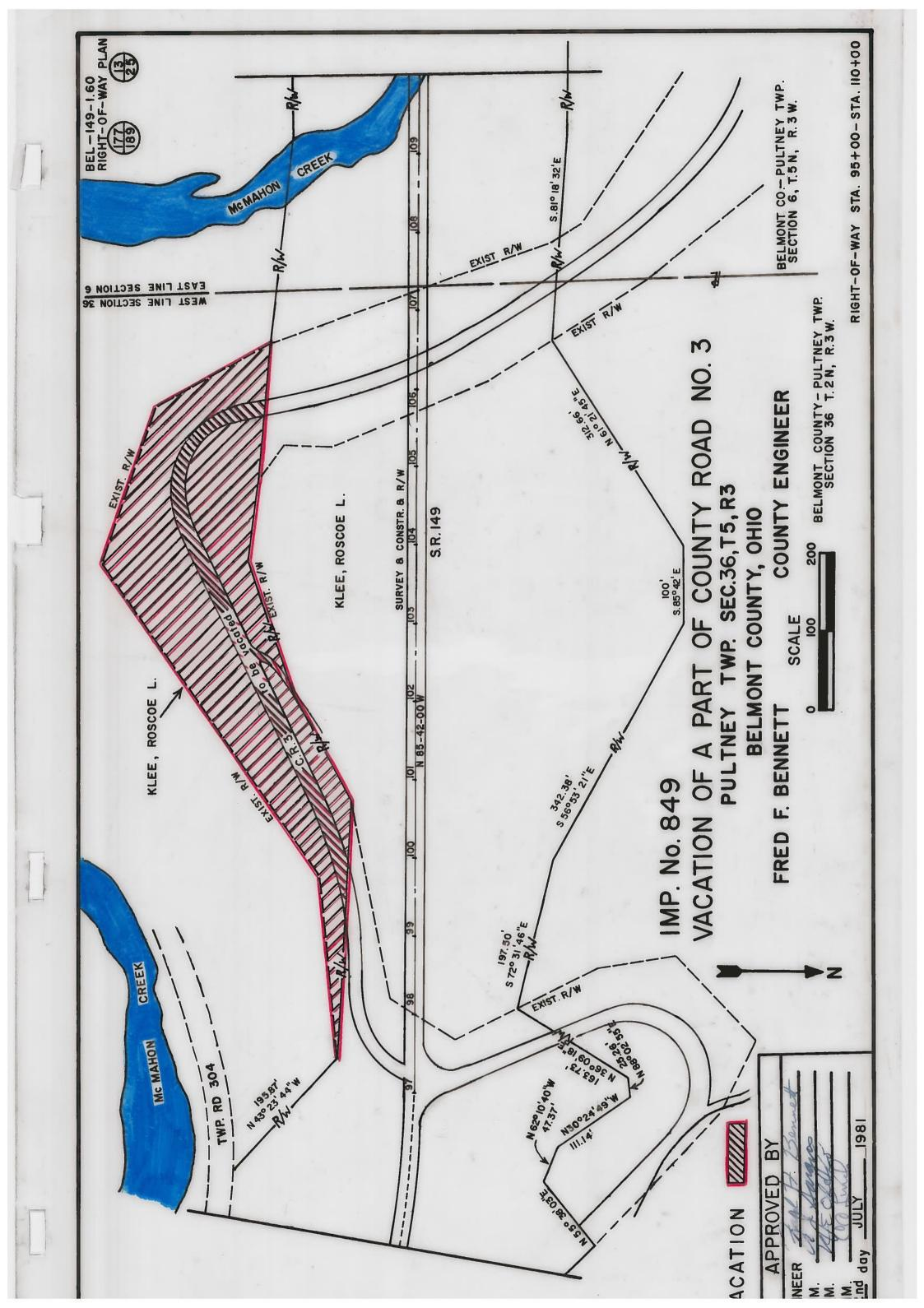
Mr. LINCH YES

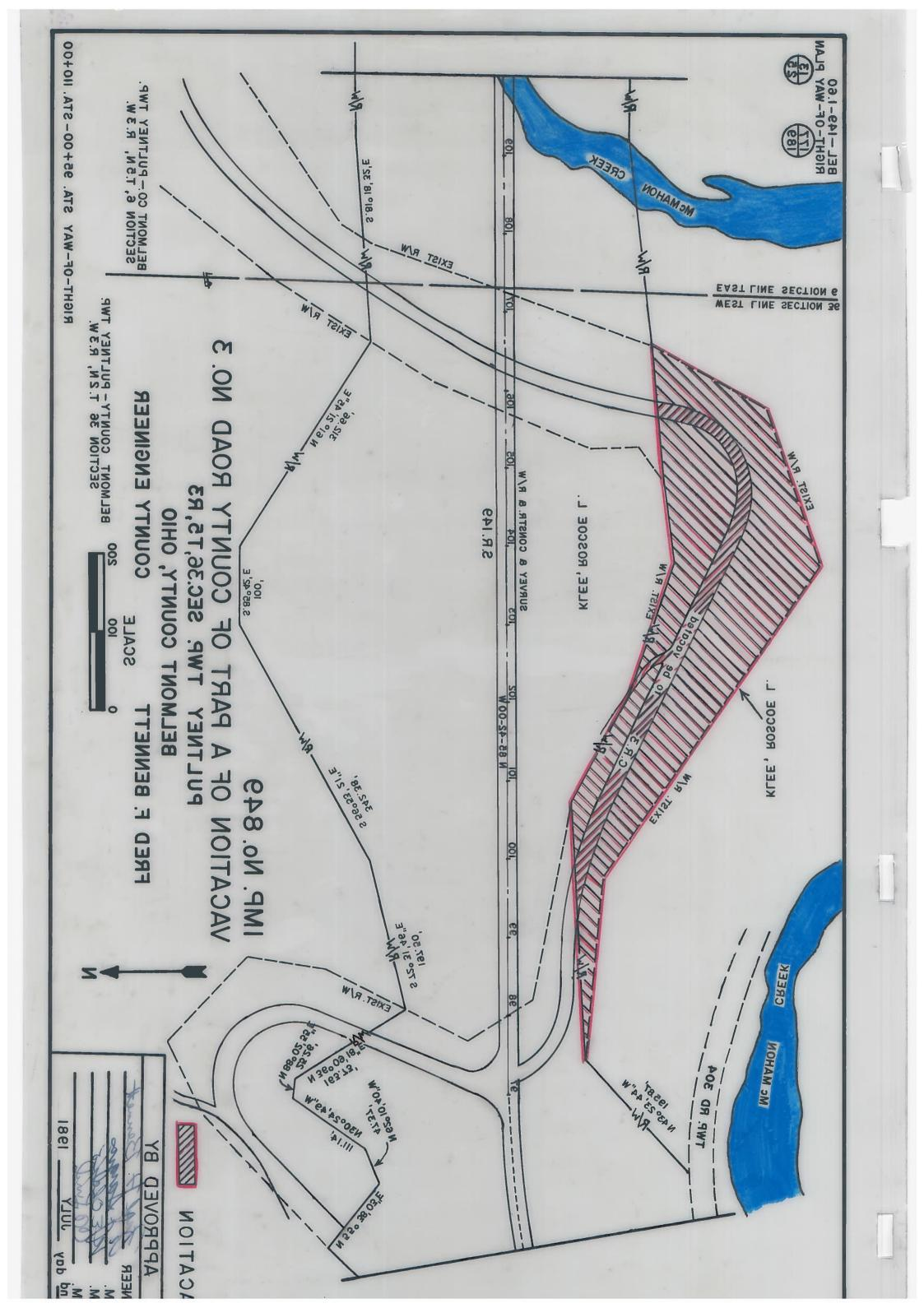
Adopted the 20TH day of JULY , 19.81.

MARY KAPOLKA Clark Board of Country Commissionana

Wm. Lilienthal & Sons, Cambridge, O89964-D SP	
REPORT OF O	COUNTY ENGINEER 1MP 849
IN THE MATTER OF THE IACATING A PART OF Co. Hwy. #3 Public Road.	County Engineer's Office, Belmont County, Ohio
the Board of County Commissioners of Belmont County, Ohio:	
The undersigned in obedience to your order dated $JULY$	20, 1981, proceeded on the 2157
y of JVLY	n accurate survey and plat of the Public Road proposed to be improved, and
spectfully submits the following report:	
In the opinion of the undersigned the proposed improvement shoul	ld be granted
	t describing therein the center line and right of way lines follows:
An accurate and detailed description of the proposed improvement SEE ATTACHED	
	FLAT
SEE ATTACHED	PLAT
SEE ATTACHED	FLAT
SEE ATTACHED	PLAT







RESOLUTION—GRANTING PROPOSED IMPROVEMENT ORDERING RECORD, ETC. IMP #84		
Office of County Commissioners,		
#3 Belmont County, Ohio		
, met in REGULAR		
, met in		
, 19.01, at the office of		
A, J. SARGUS		
R.E. OLEXO		
C.A. LINCH		
moved the adoption of the following Resolution:		
t testimony offered, and all the facts and conditions pertaining to said matter; said improvement will serve the public convenience and welfare; and be it f is the serve the public convenience and welfare; and be it f is the serve the public convenience and the serve and the serve the vicinity who will be the first had mponetion and damages to be paid by the convers, or convers, f each parents t only upon the condition that the compensation and damages or such part to press owning lands within the vicinity who will be benefited by the improve of the prime of the benefited by the improvement of the prime of the benefited by the improvement of the prime of the benefited by the improvement of the prime of the benefited by the b		

and be it further

RESOLVED, That the County Engineer be and he is hereby directed to cause a record of the proceedings, including the survey and plat and accurate and detailed description of said proposed improvement, to be forthwith entered in the proper road records of said County; and be it further RECOLUDE, That the Country Engineer proved to acquire the networking signing way to accordance with Sections 10 to 11 mof der Rented Code.

resulted as follows:

Mr. SARGUS YES Mr. OLEXO, YES Mr. LINCH, YES Adopted the 22ND day of JULY, 1981 MARY KAPOLKA Clark Bound of Commission

323

	IMP #849
Wm. Lillenthal & Sons, Cambridge, O89964-F SP	
RESOLUTION—ORDER Sec. 5563.01 R.C.	TO COSE ROAD
IN THE MATTER OF THE	Office of County Commissioners,
Vacation of Part of C.H.3	Belmont County, Ohio
Public Road.	
The Board of County Commissioners of	mont County, Ohio, met
$\frac{Regular or Special}{(Regular or Special)} session on the$	1
at the office of the Commissioners wit	th the following members present:
	A.J. Sargus
	R.E. Olexo
	C.A. Linch
Mr. Linch mo	oved the adoption of the following Resolution:
WHEREAS, At least ten days have elapsed since the final order of the boo	pard in the matter of this improvement, and
WHEREAS, No person, firm or corporation interested, has effected an a	appeal from our orders in the matter of the above named improvement,
RESOLVED, That it is hereby ordered that the proceedings be recorded	as provided by law, and that said road be 1. Veceted
, as order heretofore, made	
and a copy of this resolution be forwarded to the Pulturey	
×	
\mathbb{O}	
MIrseco	conded the Resolution and the roll being called upon its adoption the vote

resulted as follows:

Mr. <u>Sarqus</u>, <u>Yes</u> Mr. Olexo, Yes Mr. Linc , Yes Adopted the 10 the day of August , 19.81 Mary Kapolka Clerk, Board of County Commissioners. Belmant County, Ohio