Wm. Lilienthal & Sons, Cambridge, O.-89964-A

SP of the same

PUBLIC ROAD	PETITION	IMP	NO.	823
WITH DUT		_		

Belmont	County Ohio.	September	19	10 75
0 -11110111	Ohio.	O Cpr Cmoci	/ -	19 /

To	the	Honorable	Board	of	County	Commissioners	of	Belmont	County,	Ohio
----	-----	-----------	-------	----	--------	---------------	----	---------	---------	------

The undersigned petitioners, freeholders of said County residing in the vicinity of	the proposed improvement hereinafter described, respectfully
represent that the public convenience and welfare require the Vacate	and Dedicate
of Hibbstown	
application to you to institute and order proper proceedings in the premises, for	
such road, the same not being a road on the State Highway System.	

The following is the general route and termini of said road:

Beginning of or Vacation at Intersection of Said Hibbstown Road T-588 in Kirkwood Township Section 36, T-9, R-6 and State Route 800. Thence in a westerly direction through the lands of Consolidation Coal Company for a distance of 1883 feet to end of vacation.

Begin for a dedication of T-588 Known as Hibbstown Road at its intersection with State Route 800 which is same spot where vacation begins thence in a Westerly direction for approximately 1900 feet.

This is according to OHIO REVISED CODE SECTION 5553.31

Dated this 19th day of	September	, A. D. 19.79
PETITIONERS' NAMES		FAXING DISTRICT OF COUNTY IN WHICH PETITIONER OWNS REAL ESTATE

Adopted the....

RESOLUTION—FIXING TIME AND PLACE OF VIEW AND OF FINAL HEARING AND NOTICE THEREOF ON PUBLIC ROAD WITHOUT PETITION IMP. NO. 823 Gen'l Code Secs. 6862, - 3. IN THE MATTER OF THE Office of County Commissioners, Vacation and Dedication 05 T-588 **Belmont County, Ohio** in Kirkwood Township, Sec. 36, T.9, R.6

Public Road. Known as Hibbstown The Board of County Commissioners of Belmont County, Ohio, met in Regular session 19 th day of September ,1979, at the office of the Commissioners with the following members present: A. J. Sargus C. A. Linch R. E. Olexo Olexomoved the adoption of the following Resolution: Without WHEREAS, A Petition to. Vacate and Dedicate Board of County Commissioners RESOLVED, That the 15 Th day of October, 1979, at 2:00 o'clock P.M., be fixed as the date when the Site we will view the proposed improvement, on which date we will meet at...... and go over the line of said proposed improvement; and be it further RESOLVED, That the 17 th day of October , 1979, at 10:00 o'clock A.M., be fixed as the date for a final hearing thereof, which hearing will be at the office of the Board; and be it further by publication once a week for two consecutive weeks in the Times Leader newspaper published and having general circulation in the County, which said notice shall also state briefly the character of said proposed improve ment. Linch seconded the Resolution and the roll being called upon its adoption, the vote resulted as follows: Mr. SarqUS Mr. Linch Mr. Olexo 19 th September

M. . . t - 12

Wm. Lilienthal & Sons, Cambridge, O.—89964-B

SP - SP

IN THE MATTER OF THE

RESOLUTION—FIXING TIME AND PLACE OF VIEW AND OF FINAL HEARING AND NOTICE THEREOF ON PUBLIC ROAD WITHOUT PETITION IMP. NO.823

Office of County Commissioners,

Vacation and Dedication of T-588	Belmont County, Ohio
in Kirkwood Town ship, Sec. 36, T.9, R.6	
Public Road.	
Known as Hibbstown	
The Board of County Commissioners of Belmont County, Ohio, met in	Regular session
on the 15 th day of October 197.	9 the Commissioner
	, at the office of
with the following members present:	
	A. J. Sargus
	C. A. Linch
	0 5 0/ .
to the state of th	R. E. Olexo
Mr. Olexo	oved the adoption of the following Resolution:
Without	
WHEREAS, & Petition	
Board of County Commissioners to	Vacate and Dedicate
Double of country commissioners	
a Public Road as desc	ribed therein; therefore, be it
RESOLVED, That the 5 th day of November	r 1979 at 1:30 o'clock P M, he fired as the date when
we will view the proposed improvement, on which date we will meet at	The SITE
and go over the line of said proposed improvement; and be it further	
RESOLVED, That the 7th day of November	, 19, 19, at 10:00 o'clock A.M., be fixed as the date for
a final hearing thereof, which hearing will be at the office of the Board; and l	be it further
. , , ,	- · · , · · · · · · ·
RESOLVED, That the Clerk of this Board be and he is hereby direct	cted to give notice of the time and place for both such view and hearing
by publication once a week for two consecutive weeks in the	es Leader
,,,,,,,,,,,,,,,,,,,,,,,,,,,,,,,,,,,,,,,	
a newspaper published and having general circulation in the County, which	said notice shall also state briefly the character of said proposed improve-
ment.	
$Mr.$ $L \cap ch$ sec	conded the Resolution and the roll being called upon its adoption, the vote
resulted as follows:	
·	
Mr. Sargus	, Ves
Mr. Linch	Ves
4747	1,
Mr. Olexo	, Ves
Adopted the 15th day of October	. 19 79
, ,	7

na ... Kanalta

RESOLUTION—UPON VIEW OF PROPOSED IMPROVEMENT

ORDER TO COUNTY ENGINEER

Gen'l Code, Sec. 6865

IMP. NO. 823

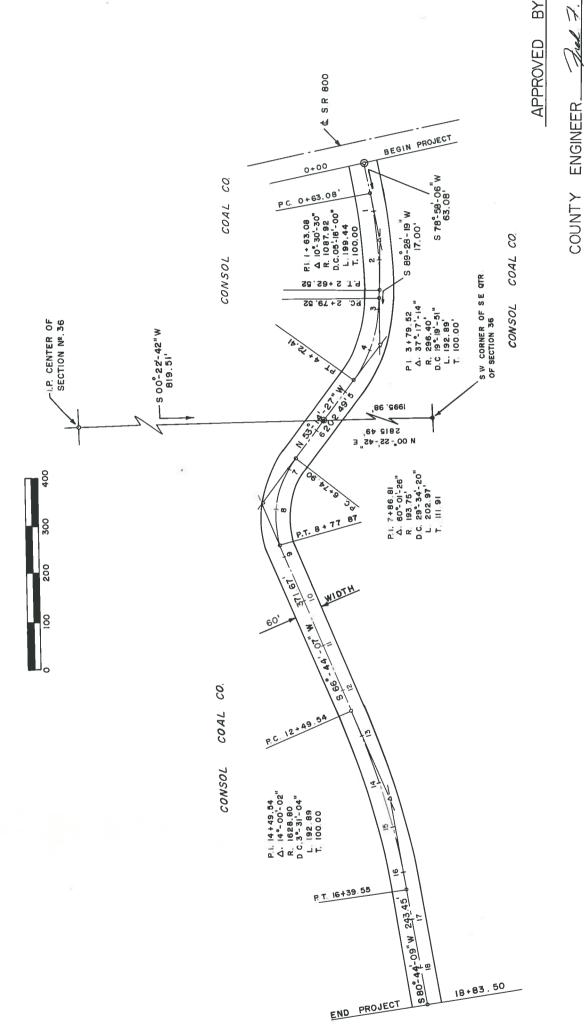
IN THE MATTER OF THE Vacation & Dedication of T-588	Office of County Commissioners,
Kirkwood Twp., Known as Hibbstown Public Road.	Belmont County, Ohio
The Board of County Commissioners of Belmont County, Ohio, met in on the	Regular session t the office of The Commissioners
with the following members present:	
	A. J. Sargus
	C. A. Linch
	R. E. Olexo
Mr. Linch	oved the adoption of the following Resolution:
Novem	ber , 19 79, the time heretofore fixed for view of the
proposed improvement, we, the Board of County Commissioners having jurisal and made personal view of the proposed route and termini thereof, and after pertaining thereto; therefore, be it RESOLVED, That we do find and consider said improvement of sufficient survey and plat of the same, and furnish an accurate and detailed description lines thereof.	r full investigation and due consideration of all the facts and conditions ent public importance to instruct the County Engineer to make an accurate
Said County Engineer shall also furnish an accurate and detailed description the event the proposed improvement be made, together with the name of e	ption of each tract of land which he believes will be necessary to be taken each owner.
Said County Engineer shall also, at the time of making such survey, set such termini, and at sufficient other points on the right of way lines so that a owners and other interested persons; and be it further	stakes at the termini of each right of way line and at all angles between the bounds of the proposed improvement may be discernible to property
RESOLVED, That the said County Engineer be and he is hereby directed	d to make a report in writing to this Board, on or before the
day of November, 1979, the date fixed for the improvement, and the width to which said improvement shall be opened, whi said plat and detailed and accurate descriptions, and filed with the County Con	final hearing, setting forth his opinion either for or against said proposed ich shall not be less than thirty feet; said report shall be acompanied by
Mr. Olexo se	conded the Resolution and the roll being called upon its adoption, the vote
•	
Mr. Sargus	, Yes
Mr. Sargus Mr. Linch	l'es.
Mr $O/e \times O$, Ves
Adopted the 5 th Nove	mber , 19 79
	Mary Kapolka

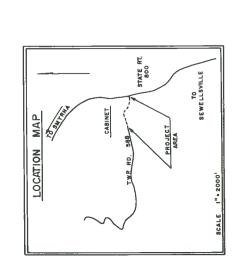
Wm. Lilienthal & Sons, Cambridge, O.—89964-D SP	
REPORT OF COUNTY ENGINEE IMP. No. 823	CR .
IMP. NO. 823 Rev. Code, Sec. 5553.06	County Engineer's Office,
Vacation & dedication of Twp. Rd. #588	Belmont County, Ohio
Known as Hibbstown Road	Nov. 7 1979
Public Road.	, 19.79.
To the Board of County Commissioners of Belmont County, Ohio:	
The undersigned in obedience to your order dated	, 19.79, proceeded on the 67h
day of November, 1979, to make an accurate survey and plants	at of the Public Road proposed to be improved, and
respectfully submits the following report:	
In the opinion of the undersigned the proposed improvement should be gra	nted.
The width to which said improvement should be opened is 51xty (60) feet.	
	doubiel de anderies d'Orante Fraire de l'arres d'
An accurate survey and plat, and an accurate and detailed description of each tract of lan	
be necessary to be taken in the event the proposed improvement be made, together with the name	e of each owner, accompany this report and are made
a part hereof.	
An accurate and detailed description of the proposed improvement describing therein the co	
(see attached plat)	//
	.00
	v.
	2.
The undersigned recommends the following changes in the proposed improvement which in	his judgment should be made in the event the proposed
improvement be granted, to-wit:	

And 7 Benett

TOWNSHIP ROAD Nº. 588 **VACATION OF**

KIRKWOOD TOWNSHIP SECTION Nº.36 FRED BENNETT, COUNTY ENGINEER TOWNSHIP 9N, RANGE 6W BELMONT COUNTY, OHIO





1979 OF DAY MIL THIS THE

" Gater !

COUNTY COMMISSIONERS:

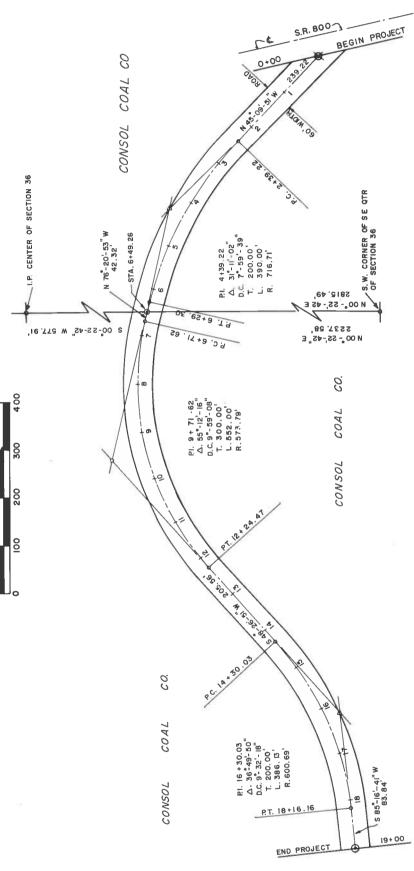
ENGINEER_

B

TOWNSHIP ROAD Nº. 588 **DEDICATION OF**

KIRKWOOD TOWNSHIP SECTION Nº.36 TOWNSHIP 9N; RANGE 6W BELMONT COUNTY, OHIO





KNOW ALL MEN BY THESE PRESENTS THAT CONSOL COAL CO. BY THEIR LEGAL AGENTS THE UNDERSIGNED AND PROPERTY OWNERS HEREON DO GIVE GRANT, AND FOREVER DEDICATE TO THE BELMONT COUNTY COMMISSIONERS AND THEIR SUCCESSORS IN OFFICE THE HEREIN PLATTED TRACT OF LAND FOR ROAD PURPOSES. SECT. 5553.31 OHIO REVISED CODE.

I, HEREBY CERTIFY THAT THIS IS PLAT OF A TRUE AND CORRECT SURVEY MADE BY ME ON OR ABOUT

AUGUST

170 DAVID M. JAMISON SURVEYOR Nº 6497

LOCATION MAP

WITNESSES STATE OF OHIO: COUNTY OF BELMONT: SIGNERS

BEFORE ME, A NOTATY IN AND FOR SAID COUNTY AND STATE, PERSONALLY APPEARED CECIL DELLOMA OF CONSOL COAL CO. WHICH DEDICATED SAID ROAD AND WHO ACKNOWLEDGED THAT THE SEAL AFFIXED TO SAID PLAT IS THE CORPORATE SEAL OF SAID CORPORATION, AND THAT SAID PLAT IS THEIR FREE ACT AND DEED INDIVIDUALLY AND AS SUCH CECIL DELLOMA, AND CONSOL COAL CO. IN TESTIMONY WHEREOF I HAVE SET MY HAND AND OFFICIAL SEAL. THIS THE STATE OF OWN WOTARY PUBLI HATTER COM MARTHA 1 BE V Commission Expert. 19-02

NOTARY PUBLIC

R DAY 774 THIS THE

COMMISSIONERS


COUNTY

ENGINEER

COUNTY

APPROVED

1979.



RESOLUTION—GRANTING PROPOSED IMPROVEMENT

ordering record, etc. IMP. NO. 823

IN THE MATTER OF THE	Office of County Commissioners,
Vacation & Dedication of T-588	Belmont County, Ohio
Kirkwood Twp. Known as Hibbstown Road	
Public Road.	
The Board of County Commissioners of Belmont County, Ohio, met in	Regular
on the day of November with the following members present:	, 1912., at the office of'!! C
	A. J. Sargus
	C. A. Linch
and and	
	······
Mr. Linch WHEREAS, This day this matter came on to be heard on the report, sur	oved the adoption of the following Resolution:
Engineer, and said report having been read in open session, the Board proces	eded with the hearing of testimony bearing upon the necessity of the said
improvement for the public convenience or welfare and offered either for or a sons; and	igainst going forward with the proposed improvement by interested per-
WHEREAS, Said Board has considered said report and all the testimony fore, be it	offered, and all the facts and conditions pertaining to said matter; there
RESOLVED, That said Board of County Commissioners do find said impr	ovement will serve the public convenience and welfare; and be it further
	and her grant the part to the foregoing over the suggest the same part and the part of the same of the same of The same of the
and the later of t	and the state of t
RESOLVED, That said improvement as set forth and defined in said repo	
County Engineer be and the same is hereby granted and said road is hereby o	
County Engineer be and the same is hereby granted and said road is hereby of feet in width: and he it further	rdered Sixty (60)
County Engineer be and the same is hereby granted and said road is hereby of feet in width; and be it further RESOLVED and determined to proceed with said improvement and the	ame is hereby granted and said road is ordered opened a
County Engineer be and the same is hereby granted and said road is hereby of feet in width; and be it further RESOLVED and determined to proceed with said improvement and the	ame is hereby granted and said road is ordered opened a
County Engineer be and the same is hereby granted and said road is hereby of feet in width; and be it further RESOLVED and determined to proceed with said improvement and the	ame is hereby granted and said road is ordered opened a
County Engineer be and the same is hereby granted and said road is hereby of feet in width; and be it further RESOLVED and determined to proceed with said improvement and the	ame is hereby granted and said road is ordered opened a
County Engineer be and the same is hereby granted and said road is hereby of feet in width; and be it further RESOLVED and determined to proceed with said improvement and the	ame is hereby granted and said road is ordered opened a
County Engineer be and the same is hereby granted and said road is hereby of feet in width; and be it further RESOLVED and determined to proceed with said improvement and the	ame is hereby granted and said road is ordered opened a
County Engineer be and the same is hereby granted and said road is hereby of feet in width; and be it further RESOLVED and determined to proceed with said improvement and the	ame is hereby granted and said road is ordered opened a
County Engineer be and the same is hereby granted and said road is hereby of feet in width; and be it further RESOLVED and determined to proceed with said improvement and the	ame is hereby granted and said road is ordered opened a
County Engineer be and the same is hereby granted and said road is hereby of feet in width; and be it further RESOLVED and determined to proceed with said improvement and the said improvement and	ame is hereby granted and said road is ordered opened a
County Engineer be and the same is hereby granted and said road is hereby of feet in width; and be it further RESOLVED and determined to proceed with said improvement and the said improvement and	ame is hereby granted and said road is ordered opened a strin width,
County Engineer be and the same is hereby granted and said road is hereby of feet in width; and be it further RESOLVED and determined to proceed with said improvement and the said improvement and	ame is hereby granted and said road is ordered opened a in width, ause a record of the proceedings, including the survey and plat and accurate
County Engineer be and the same is hereby granted and said road is hereby of feet in width; and be it further RESOLVED and determined to proceed with said improvement and the same is hereby of the said improvement and the same is hereby directed to said improvement and the said improvement and	ame is hereby granted and said road is ordered opened a in width, ause a record of the proceedings, including the survey and plat and accurate
County Engineer be and the same is hereby granted and said road is hereby of feet in width; and be it further RESOLVED and determined to proceed with said improvement and the said improvement and	ame is hereby granted and said road is ordered opened a in width, ause a record of the proceedings, including the survey and plat and accurate in the proper road records of said County; and be it further
County Engineer be and the same is hereby granted and said road is hereby of feet in width; and be it further RESOLVED and determined to proceed with said improvement and the said improvement and	ame is hereby granted and said road is ordered opened a in width, ause a record of the proceedings, including the survey and plat and accurate in the proper road records of said County; and be it further
County Engineer be and the same is hereby granted and said road is hereby of feet in width; and be it further RESOLVED and determined to proceed with said improvement and the same is hereby of the said improvement and the same is hereby directed to grant and be it further RESOLVED, That the County Engineer be and he is hereby directed to grant detailed description of said proposed improvement, to be forthwith entered and detailed as follows:	ame is hereby granted and said road is ordered
County Engineer be and the same is hereby granted and said road is hereby of feet in width; and be it further RESOLVED and determined to proceed with said improvement and the said improvement and	ame is hereby granted and said road is ordered opened a in width, ause a record of the proceedings, including the survey and plat and accurated in the proper road records of said County; and be it further conded the Resolution and the roll being called upon its adoption the vote year.
County Engineer be and the same is hereby granted and said road is hereby of feet in width; and be it further RESOLVED and determined to proceed with said improvement and the said improvement and	ame is hereby granted and said road is ordered
County Engineer be and the same is hereby granted and said road is hereby of feet in width; and be it further RESOLVED and determined to proceed with said improvement and the said improvement and	ame is hereby granted and said road is ordered
County Engineer be and the same is hereby granted and said road is hereby of feet in width; and be it further RESOLVED and determined to proceed with said improvement and the same is hereby of the said improvement and the same is hereby directed to and be it further RESOLVED, That the County Engineer be and he is hereby directed to and detailed description of said proposed improvement, to be forthwith entered and detailed as follows: Mr. Sargus seresulted as follows: Mr. Sargus Mr. Linch Mr. Adopted the 74h day of No	ame is hereby granted and said road is ordered opened a in width, it in width, ausse a record of the proceedings, including the survey and plat and accurate in the proper road records of said County; and be it further conded the Resolution and the roll being called upon its adoption the vote year. Yes Yes Yes
County Engineer be and the same is hereby granted and said road is hereby of feet in width; and be it further RESOLVED and determined to proceed with said improvement and the same is hereby of the said improvement and the same is hereby directed to and be it further RESOLVED, That the County Engineer be and he is hereby directed to and detailed description of said proposed improvement, to be forthwith entered and detailed as follows: Mr. Sargus seresulted as follows: Mr. Sargus Mr. Linch Mr. Adopted the 7 the day of No	ame is hereby granted and said road is ordered

RESOLUTION—ORDER TO Close & Pedicate ROAD Sec. 5563.01 R.C. IMP. NO. 823

Vacation & Dedication	Office of County Commissioners,
	Belmont County, Ohio
T-588, Hibbstown Road	}
Public Road.	
	Belmont County, Ohio, met
in Regular session on the 19th	Movember , 19 79,
at the office of the Commissioners	with the following members present:
	A. J. Sargus
	C. A. Linch
	R.E. Olexo
Mr. Olexo	
ivir.	moved the adoption of the following Resolution:
WHEREAS, At least ten days have elapsed since the final order of the	e board in the matter of this improvement, and
WHEREAS, No person, firm or corporation interested, has effected therefore, be it	an appeal from our orders in the matter of the above named improvement,
RESOLVED, That it is hereby ordered that the proceedings be record	ded as provided by law, and that said road be 1 Vacated & dedicated
, as order heretofore, n	nade on our journal of the date of November 19, 1979,
and a copy of this resolution be forwarded to the	Kwood Township Trustees
	Township Trustees.
Mr. Lineh	seconded the Resolution and the roll being called upon its adoption the vote
1717	seconded the Resolution and the roll being called upon its adoption the vote.
resulted as follows:	
resulted as follows:	
resulted as follows: Mr. Sargus	, Yes
resulted as follows:	
resulted as follows: Mr. Sargus	, Yes
resulted as follows: Mr. Sargus Mr. Linch Mr. Olexo	, Yes , Yes
resulted as follows: Mr. Sargus Mr. Linch Mr. Olexo	, Yes , Yes
resulted as follows: Mr. Sargus Mr. Linch	, Yes , Yes , Yes
resulted as follows: Mr. Sargus Mr. Linch Mr. Olexo	, Yes , Yes , Yes

Be/most County, Ohio