	PUB	LIC ROAD PETITION 7	EMP. NO. 8	321		
	St.	Clairsville	, Ohio,	August	21	, <sub>19</sub> <i>79</i>
To the Honorable Board of County Commissioners of	Belmo	nt County, Ohio:				
The undersigned petitioners, freeholders of said Cour represent that the public convenience and welfare requi						
of <u>2 - Alleys</u> application to you to institute and order proper proceed	dings in	a P	ublic Road on t Vac	he line hereinafter o a <b>tío</b> n	described,	and make
such road, the same not being a road on the State High						

GOFT

14 ALCEP

STREET

The following is the general route and termini of said road:

Beginning at

Wm. Lilienthal & Sons, Cambridge, O.-89964-/

## SEE ATTACHED DESCRIPTION

Edison L. Dudley Engineer and Surveyor 4855 Jefferson Street Bellaire Ohio, 43906 August 11. 1979

Ohta Country of Balmont Edison L. Dudley Engineer and Surveyor 4855 Jefferson Street Bellaire, Ohio 43906 August 11, 1979

Situated in the State of Ohio, County of Belmont, Township of Colerain, Section 31, Township 7, Range 3, being a part of Fathermac, recorded in Cabinet " B", Slide 291 of the Belmont County Records of Plats, also being a part of a 5.86 acre tract conveyed to Andy Garczyk and Helen Garozyk by John Kovach and recorded in Vol. 397 at page 446 of the Belmont County Record of Deeds on May 26, 1951, the tract being described is a 14. foot alley on the north end of the above Fathermac tract and more fully described as follows;

Beginning at a point on the right of way line of the Norfolk and Western R.R., said beginning point bears the following three courses from the northeast corner of Lot No. 66 of the said Fathermac; N. 10 30' W. 14.00 feet; N. 8° 15' W. 300.00 feet; S. 64° 00' W. 112.60 feet; The bearing on the east line of said lot No. 66 being H. 1° 30' W.

Thence from said beginning point and with said right of way line N. 8° 15' W. 14.61 feet; thence leaving said line and with the north line of said 14. foot alley N. 64° 00' E. 1363.90 feet to a stone; thence leaving said line and with the east line of a 10. foot alley S. 21° 45' W. 20.82 feet; Thence leaving said line and with the south line of said 14. foot alley S. 64° 00' W. 1352.98 feet to the place of beginning contain-

229

CH

ing 0.437 acres. Prior references Vol. 397 at page 446 and Cabinet "B" Slide 291. This description was prepared by Edison L. Dudley P.E. 19142 and P.S. 4024 and surveyed on July 17, 1979.

Edison L. Dudley 1979. Edism Z. Wudley Edison L. Dudley Richard Shrieve 11 11 Frank Fintem 11 11 Ħ Helen Fiutem 11 Rose Chuckery 11 // Tom Cullen 11 11

Wm. Lilienthal & Sons, Cambridge, O89964.B SP	
RESOLUTION—FIXING TIME AND PLACE OF NOTICE THEREOF ON PUP IMP. No. 2	BLIC ROAD PETITION
IN THE MATTER OF THE	Office of County Commissioners,
Vacation of an Alley and Street,	Belmont County, Ohio
Fathermac, Coleratin Tup. Public Road.	
Petitioned for by Andrew J. Garczyk, , and others.	
The Board of County Commissioners of Belmont County, Ohio, met in	Regular session
on the 22nd day of August ,1975	at the office of the Commissioners
with the following members present:	
	A. J. Sargus
	C. A. Linch
Mr. Linch mon	ved the adoption of the following Resolution:
WHEREAS, A Petition signed by at least twelve freeholders of the Cour	aty residing in the vicinity of the proposed improvement has been pre-
sented to this Board of County Commissioners requesting said Board to	cate an Alley and Street, in Fathermac
	ribed therein; therefore, be it
RESOLVED, That the 24 th day of September	, 19.79, at 1=30 o'clock P.M., be fixed as the date when
we will view the proposed improvement, on which date we will meet at	Site
and go over the line of said proposed improvement; and be it further	
RESOLVED, That the 1st. day of October	, 19.79, at 10:00 o'clock A.M., be fixed as the date for
a final hearing thereof, which hearing will be at the office of the Board; and be	e it further
RESOLVED, That the Clerk of this Board be and	ted to give notice of the time and place for both such view and hearing
by publication once a week for two consecutive weeks in the Times	-Leader

published and having general circulation in the County, which said notice shall also state briefly the character of said proposed improvement. Sargus seconded the Resolution and the roll being called upon its adoption, the vote Mr. resulted as follows: Mr. Sargus Ves Mr. Linch , Ves Mr...., Adopted the 22nd day of August 1979 M Kanall

Wm. Lilienthal & Sons, Cambridge, Q.—89964-C SP	: :
<b>RESOLUTION—UPON VIEW</b>	OF PROPOSED IMPROVEMENT
Gen'l Code	OUNTY ENGINEER Sec. 6865 P. NO. 821
IN THE MATTER OF THE Vacation of an Alley and Street,	Office of County Commissioners,
Known as Fathermac Public Road.	Belmont County, Ohio
The Board of County Commissioners of Belmont County, Ohio, met	t inRegularsess
on the 24 Th day of September 19.1	19, at the office of the Commissioners
with the following members present:	
	$A$ , $T$ $\delta$
	A. J. Sargus
	R.E. Olexo
Mr	moved the adoption of the following Resolution:
WHEBEAS On the 28th day of Sept.	ember , 19.79, the time heretofore fixed for view of
proposed improvement, we, the Board of County Commissioners having	jurisdiction in said matter, went upon the line of said proposed improvem d after full investigation and due consideration of all the facts and conditi
	rufficient public importance to instruct the County Engineer to make an accur ption of the proposed improvement describing the center line and right of u
Said County Engineer shall also furnish an accurate and detailed a in the event the proposed improvement be made, together with the name	description of each tract of land which he believes will be necessary to be ta ne of each owner.
	y, set stakes at the termini of each right of way line and at all angles betw that the bounds of the proposed improvement may be discernible to prope
RESOLVED That the said County Engineer he and he is hereby d	lirected to make a report in writing to this Board, on or before the

231


day of..... improvement, and the width to which said improvement shall be opened, which shall not be less than thirty feet; said report shall be acompanied by said plat and detailed and accurate descriptions, and filed with the County Commissioners, and this cause is continued until said date. resulted as follows: Mr. Sargus , Ves Ves Mr. Olexo Mr....., Adopted the 24 th day of September , 19.79 Mary Kapolka

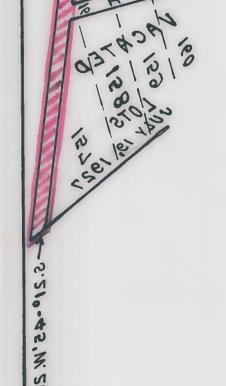
232	
Wm. Lilienthal & Sons, Cambridge, O89964-D	SP
Wm, Lilienthal & Sons, Cambridge, O89964-D	SP SP

REPORT OF COUNTY ENGINEE	R
IN THE MATTER OF THE Rev. Code, Sec. 5553.06	Country Theories Office
Vacation of an Alley an Street, Known	County Engineer's Office,
	Belmont County, Ohio
as Fathermac, Colerain Township Public Road.	October 1 , 19.79
To the Board of County Commissioners of Belmont County, Ohio:	
The undersigned in obedience to your order dated	19.79, proceeded on the
day of	t of the Public Road proposed to be improved, and
respectfully submits the following report:	
In the opinion of the undersigned the proposed improvement should be gran	nted
In the opinion of the undersigned the proposed improvement should	
An accurate and detailed description of the proposed improvement describing therein the ce	nter line and right of way lines follows:
"See attached plat"	
The undersigned recommends the following changes in the proposed improvement which in h	
improvement be granted, to-wit: The portion of the alley within the right-of-way of Colerain Township Road No. 454 s	hould not be vacated.

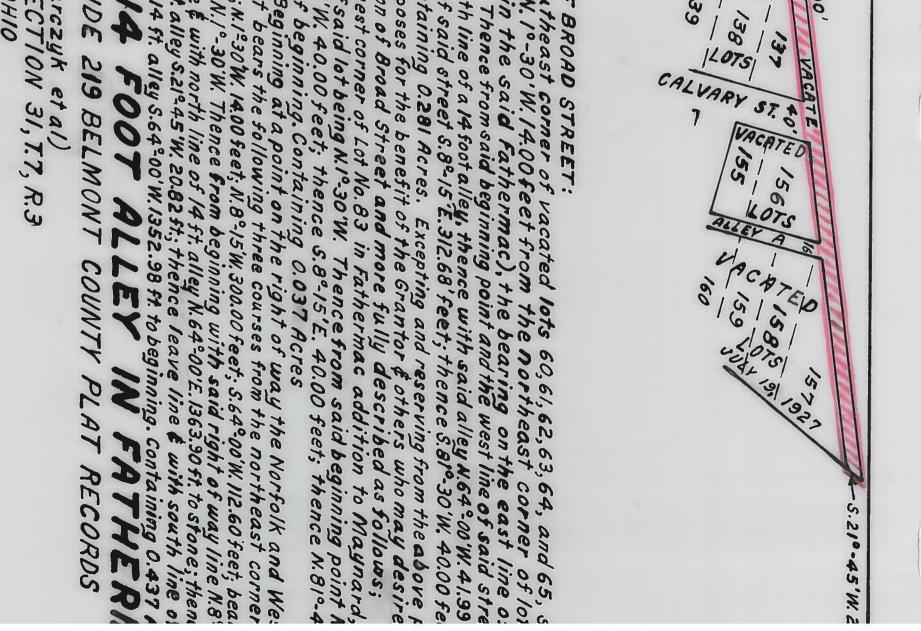
7. 11 Pro # DE

JACATION OF & DEAT OF N.8-12.W co. Co. Co. Comm. TE / SINT Co. 5 50 50 PB 35 276.00 Engineer Comm. Comm. W.81-30.E. P VACATED LOTS 60 to 65 K. S. FISHER, RECORDER **JULY 19**, 1927 101.42 PR 145.58 VACATION NOTE: N.810-42.E 0 BROAD Carczyk to veb AS RECORDED APPROVED Cara 0.84. 52 80-15 60 40 00.00E.W 50. VACATE 50 500 COUNTY ENGINEER'S Report. 40 Foot Kept open on Alley for T-454 8-15 116.40° US W. 00. 89.516 0 Andy & Helen Garczyk VACATED LOTS 84 83 5 00 BY E-51erer to 89 ALLE Carcsak Andy & Helen JAV IN PLAT 02 ED 96 07 1 000 N 20 ACAT 17001 . 19. 2 LIOTS MIAM STREET 401.50.55 800X 2 40. ED A1182: COLERAIN TOWNSHIP ころい 1125 182 FRED F. BENNET 5 oto Petitioned For By Andy J. Garczyk etal) PAIN TOWNSHIP -00.E 45A BRORD 09 PG. 74 & CABINET 5151270 Atens 40 1 454 1325.2 19.61, the new level of the first with north line of 14 ft. alley N. 64°00'E. 1360'E. 14 ft. of the stand first of 10 ft. alley 5.21° 45'N. 20.05' ft. alley 5.45' for the stand of the stand of the standard ft. 10.60'E. 130'E. 14'E. 10'E. 10 a right of way for road purposes for the benefit of the Grantor & others who may desire the same, being an extension of to not tos tos tos to not and a found to not the printing of the northwest corner of to 10 bearing on the west line of said lot being M.1°-30'N. Thence from said beginning point A 40.00 feet; thence S.81°-45'N. 40.00 feet; thence S.8°-15'E. 40.00 feet; thence M.81°-4 40.00 feet to the place of beginning. Containing 0.037 Acres ACOO feet to the place of beginning at a point on the right of way the Mortolk and Wes ALSO A 14 FOOT ALLEY: Beginning at a point on the right of way the Northeast corner R. R., said beginning point bears the following three courses from the northeast corner No.66 of the said Fathermac; N.1º30'N. 14.00 feet; N.8º15'N.300.00 feet; S.64º00'N. 112.60 feet; bear the east line of lot 66 being N.1º-30'N. Thence From beginning with said right of way line N.8º -15° W. 300.00° feet to the south line of a 14 foot alley, thence with said alley N.64° 00° W. 41.39° -15° W. 300.00° feet of 80° 15° E. 312.68° feet; thence 5.8° -30° W. 40.00 feet thence with the east line of said street 5.8° 15° E. 312.68° feet; thence 5.8° -30° W. 40.00 feet thence with the east line of said street 5.8° 15° E. 312.68° feet; thence 5.8° -30° W. 40.00 feet the place of beginning. Containing 0.281 Acres. 150 2040 VACATION OF A PART OF BROAD STREET: BETWONT 20 AIICH 3×19 100 57.6 SCALE IN FEET Pozock W. et .- 00,E. 037 3 9 32 CONNEX 500 w **G**<sup>±</sup>**O** 06.6361 SLIDE 300 037 130 OHIO COUNTY ENGINEER we 3 12075 219 BELMONT CALVARY 400 57. \*0. VACATED 122 izero 5.2 6





50 Co. *co*. ·0-50 is. 60 W. Comm. Comm. 276.00 Comm. N.81-30'E. Engineer 5 CATION OF A PART OF VACATED LOYS 60 to 65 K. S. FISHER, RECORDER JULY 19, 1927 00 101.47 145.58 NOTE: See County Engineer's Report. 40 Foot Kept open an Alley for T-454 VACATION BROAD N.8/0-45'E.164.75 day of Garczyk AS RECORDED IN PLAT BOOK 5 APPROVED Gary 57. N. 8º-15' W. 300.00 50 VACATE N.8º-15 W. 312.68 50 50 00 Andy & Helen Garczyk VACATED LOTS 84 to 89 83 116.40' G Total 128.95 あく 1979 Garczyk Andy ACATED 507 1 96 | 1 0 0 LY 19/27 95 € Helen 83 20 19. 6 CAI OTS MAIN STREET 40 CR1169 (Petitioned For By Andy J. Garczyk et al. COLERAIN TOWNSHIP SECTION 31, ED 1150 FRED F. BENNETT 185 6 54 BRO PG. 74 & 7-454 40.00 feet to the place of beginning. Containing 0.037 Acres ALSO A 14 FOOT ALLEY: Beginning at a point on the right of the solution to Maynard, No.66 of the solution of bears the color of the right of the solution of the line E w. ALSO A 14 FOOT ALLEY: Beginning at a point on the right of way the Norfolk and We R. R., said beginning point bears the following three courses from the northeast corner No.66 of the said Fathermac; N.1º30 W. 14.00 feet; N.8º-15W. 300.00 feet; S.64º.00 W. 112.60 feet; bea. the east. a right of way for road purposes for the benefit of the Grantor & others who may desire the same, being an extension of Broad Street and more fully described as follows; Beginning at the southeast corner of vacated lots 60,61,62,63,64, and 65, s beginning point bears N. 1°-30'W. 14.00feet from the northeast corner of lot (the above lots being in the said Fathermac), the bearing on the east line of lot 66 being N. 1°-30'W. Thence from said beginning point and the west line of said stre LOTS the place of beginning. Containing 0.281 Acres. Excepting and reserving from the above p VACATION OF A PART OF BROAD STREET BELMONT COUNTY, OHIO 4.61 ft; ) John 15"W.300.00" feet to the south line of a 14 foot alley, thence with said alley N.64°-00"W. 41.99 "hence with the east line of said street S.8°-15"E.312.68" feet; thence S.81°-30"W. 40.00 fe 20 H O PIKE CABINET 00 57.0 TMP. VACATED 136 SCALE IN FEE thence leave said line & with north line of 14 ft. alley N. 64°-00'E. 1363.90 ft. to stone; then heast line line of 10 ft. alley S.21°45 W. 20.82 ft.; thence leave line & with south line of MP. NO. 821 14 ft. alley S.64°00'W 1352.98 ft to begin in fortaining for any line of lot 66 being N. S Posock N. 64°-00'E 200 Đ, 1363.90 SLIDE IVAC SECTION 31, 1.7, R.3 300 COUNTY ENGINEER 139 138 219 BELMONT 400 CALVARY ST. 40' 7 VACATED 5675



RESOLUTION—GRANTING PROPOSED IMPROVEMENT ORDERING RECORD, ETC. IMP. NO. 82/			
IN THE MATTER OF THE	1	Office of County Com	nissioners,
Vacating of an Alley an.	Street	Belmont County,	Ohio
Known as Fathermac	(		
Public Road.	(		
Coleraín Tounship Ro	ad		12 <sup>1</sup> n
The Board of County Commissioners of Belmont Cou	unty, Ohio, met in	regular	Si
on the day of Octo with the following members present:		0	
		A. J. Sargus	
	ə	C. A. Linch	
		R. E. Olexo	
Engineer, and said report having been read in open sess improvement for the public convenience or welfare and o sons; and WHEREAS, Said Board has considered said report of fore, be it RESOLVED, That said Board of County Commission	offered either for or against go and all the testimony offered, o	ing forward with the proposed in and all the facts and conditions p	nprovement by interested ertaining to said matter;
RESOLVED and determined to proceed with said in as this Board may deem reasonable and just be paid by t	aprovement only upon the con the landowners owning lands t	dition that the compensation and vithin the vicinity who will be b	damages or such part th
as this Board may deem reasonable and just be paid by t	the landowners owning lands of	within the vicinity who will be b and be it further	damages or such part the benefited by the improve
RESOLVED and determined to proceed with said im as this Board may deem reasonable and just be paid by a RESOLVED, That said improvement as set forth and County Engineer be and the same is hereby granted and so and be it further	the landowners owning lands of defined in said report, survey	within the vicinity who will be b and be it further plat and detailed and accurate	damages or such part the benefited by the improve

			ings, including the survey and plat and accurate
and detailed description of	f said proposed improvement, to be forthu	Concerning on the State of Sta	and the second second second second second second
Mr resulted as follows:	E	seconded the Resolution and a	the roll being called upon its adoption the vote $Yes$
Mr Mr	Linch		Yes
Mr	OleXO st. day of	October	Ves
Adopted the	<i>day</i> of	Mary	Kapolka

Wm. Lilienthai & Sons, Cambridge, O89964-F SP	
RESOLUTION	ORDER TO Close ROAD
IN THE MATTER OF THE Vacation of a part of Broad st & a 14 ft. alley in Fathermac Public Road.	<i>T</i>
The Board of County Commissioners of	Belmont County, Ohio, m
in Regular session on the	10 th October , 19.7.
at the office of the Commissioners	
	A. J. Sargus
	C. A. Linch
	R.E. Olexo
Mr Linch	moved the adoption of the following Resolution:
WHEREAS, At least ten days have elapsed since the final ord	ler of the board in the matter of this improvement, and
WHEREAS, No person, firm or corporation interested, has e therefore, be it	effected an appeal from our orders in the matter of the above named improvemen
RESOLVED, That it is hereby ordered that the proceedings	be recorded as provided by law, and that said road be 1. Vacated
, as order here	tofore, made on our journal of the date of October 1, 19.7-
	Colerain Township Trustees.
and a copy of this resolution be forwarded to the	
and a copy of this resolution be forwarded to the	
and a copy of this resolution be forwarded to the	
and a copy of this resolution be forwarded to the	

seconded the Resolution and the roll being called upon its adoption the vote

resulted as follows:

Yes Mr. Sargus Mr. Linch Yes Ves Mr.....Ólexo Adopted the 10th day of October ,1979 Mary Kapolka Clerk, Board of County Commissioners. Belmont County, Ohio