
SP A

IMP # 816

*** A Public Road on the line hereinafter described, known as the County Highway 3. *** County Highway 3. *** The following is the general route and termini of said Road: *** Note: The following is the general route and termini of said Road: *** Note: The following is the general route and termini of said Road: *** Note: The following is the general route and termini of said Road: *** Note: The following is the general route and termini of said Road: *** Note: The following is the general route and termini of said Road: *** Note: The following is the general route and termini of said Road: *** Note: The following is the general route and termini of said Road: *** Note: The following is the general route and termini of said Road: *** Note: The following is the general route and termini of said Road: *** Note: The following is the general route and termini of said Road: *** Note: The following is the general route and termini of said Road: *** Note: The following is the general route and termini of said Road: *** Note: The following is the general route and termini of said Road: *** Note: The following is the general route and termini of said Road: *** Note: The following is the general route and termini of said Road: *** Note: The following is the general route and termini of said Road: *** Note: The following is the general route and termini of said Road: *** Note: The following is the general route and termini of said Road: *** Note: The following is the general route and termini of said Road: *** Note: The following is the general route and termini of said Road: *** Note: The following is the general route and termini of said Road: *** Note: The following is the general route and termini of said Road: *** Note: The following is the general route and termini of said Road: *** Note: The following is the general route and termini of said Road: *** Note: The following is the general route and termini of said Road: *** Note: The following is the general route and termini of said Road:		1.	
AND FIXING TIME OF VIEW AND FINAL HEARING The low feet was the limit of the Board of County Commissioners, Belmont County, Ohio, met in Regular session on the 29th day of the Commissioners Session on the 29th day of the Commissioners with the following members present: A. J. Sargus	5-30-1. Heor	Ptg. Co., Cols., O.	Form 8503
AND FIXING TIME OF VIEW AND FINAL HEARING Greet Looks, Proces, West, 2014. IMPH816	RE	SOLUTION	Committee of the state of the s
Office of the Board of County Commissioners, Belmont County, Ohio, met in Regular session on the 29th day of January 19.79, at the office of the Commissioners with the following members present: A. J. Sargus C. A. Linch R. E. Olexo Mr. Olexo moved the adoption of the following Resolution: WHEREAS, This Board of County Commissioners is of the opinion that it will be for the public convenience or welfare to * Alter and Vacate a portion of * A Public Road on the line hereinafter described, known as MAX. County Highway 3 WAXX; the same not being a road on the State Highway System. The following is the general route and termini of said Road: ** Alteration * Beginning on County Highway 3 in from of lot 6 in plat of Loomis in Section 6, T. 7, R. S., Goshen Township, Belmont County, Ohio, thence swinging in a south- westerly direction a distance of approximately 450 feet and rejoining County Highway 3. Vacation ** Being that portion of County Highway 3 no longer needed due too the alteratio Said portion being vacated lies all or partly in front of lots 7, 8, \$, 10, and 11, in said plat of Loomis.			ON
Office of the Board of County Commissioners, Belmont County, Ohio, met in Regular session on the 29th day of January 19.79, at the office of the Commissioners The Commissioners with the following members present: A. J. Sargus C. A. Linch R. E. Olexo Mr. Olexo moved the adoption of the following Resolution: WHEREAS, This Board of County Commissioners is of the opinion that it will be for the public convenience or welfare to aller and Vacate a portion of as MAX. County Highway 3 MAXE; the same not being a road on the State Highway System. The following is the general route and termini of said Road: ***********************************			
Regular session on the 29th day of January ,19 79, at the office of the Commissioners with the following members present: A. J. Sargus C. A. Linch R. E. Olexo Mr. Olexo moved the adoption of the following Resolution: WHEREAS, This Board of County Commissioners is of the opinion that it will be for the public convenience or welfare to 2. Alter and Vacate a portion of 2. A Public Road on the line hereinafter described, known as MAX. County Highway 3. MAXX; the same not being a road on the State Highway System. The following is the general route and termini of said Road: NAXI	tien 1	IMP#816	
The Board of County Commissioners of Belmont County, Ohio, met in Regular session on the 29th day of January 19.79, at the office of the Commissioners with the following members present: A. J. Sargus C. A. Linch R. E. Olexo Mr. Olexo moved the adoption of the following Resolution: WHEREAS, This Board of County Commissioners is of the opinion that it will be for the public convenience or welfare to alter and Vacate a portion of as MWX County, Highway 3 MWXX; the same not being a road on the State Highway System. The following is the general route and termini of said Road: ***********************************			•
The Board of County Commissioners of Belmont County, Ohio, met in Regular session on the 29th day of January 19.79, at the office of the Commissioners with the following members present: A. J. Sargus C. A. Linch R. E. Olexo Mr. Olexo moved the adoption of the following Resolution: WHEREAS, This Board of County Commissioners is of the opinion that it will be for the public convenience or welfare to alter and Vacate a portion of as MWX County, Highway 3 MWXX; the same not being a road on the State Highway System. The following is the general route and termini of said Road: ***********************************	9 8	Belmont	County, Ohio.
the Commissioners with the following members present: A. J. Sargus C. A. Linch R. E. Olexo Mr. Olexo moved the adoption of the following Resolution: WHEREAS, This Board of County Commissioners is of the opinion that it will be for the public convenience or welfare to *. Alter and Yacate a portion of	The Board of County Commissione	ers ofBelmontCounty,	, Ohio, met in
A. J. Sargus C. A. Linch R. E. Olexo Mr. Olexo moved the adoption of the following Resolution: WHEREAS, This Board of County Commissioners is of the opinion that it will be for the public convenience or welfare to *. Alter and Vacate a portion of *. a Public Road on the line hereinafter described, known as the County Highway 3 mode in the state Highway System. The following is the general route and termini of said Road: ***********************************	Regular session on the 29th	day of, 19, 19, 19, a	t the office of
C. A. Linch R. E. Olexo Mr. Olexo moved the adoption of the following Resolution: WHEREAS, This Board of County Commissioners is of the opinion that it will be for the public convenience or welfare to ' Alter and Vacate a portion of	the Commissioners wit	h the following members present:	
R. E. Olexo Mr. Olexo moved the adoption of the following Resolution: WHEREAS, This Board of County Commissioners is of the opinion that it will be for the public convenience or welfare to ' Alter and Vacate a portion of		A. J. Sargus	
Mr	<i>a</i>	C. A. Linch	
Mr. Dlexo moved the adoption of the following Resolution: WHEREAS, This Board of County Commissioners is of the opinion that it will be for the public convenience or welfare to a later and Vacate a portion of a Public Road on the line hereinafter described, known as MAX County Highway 3 Months; the same not being a road on the State Highway System. The following is the general route and termini of said Road: ***********************************	2 1		1
WHEREAS, This Board of County Commissioners is of the opinion that it will be for the public convenience or welfare to 2. Alter and Vacate a portion of 4. Alter and Vacate a portion of 4. Alter and Vacate a portion of 5. Alter and 4. Alter and 4. Alter and 4. Alter and 5. Alter and 5. Alter and 6. Alter and	Olexo		
for the public convenience or welfare to and Vacate a portion of a Public Road on the line hereinafter described, known as MAX County Highway 3	Mr	roved the adoption of the following	
**	WHEREAS, This Board of County	y Commissioners is of the opinion w	that it will be
As #XX County Highway 3	for the public convenience or welfare to	² Alter and Vacate a portion of	•
Highway System. The following is the general route and termini of said Road: ***********************************	³ a Public R	coad on the line hereinafter descr	ribed, known
Highway System. The following is the general route and termini of said Road: ***********************************	as #XX County Highway 3	. Nowa; the same 'not being a road	l on the State
Alteration Beginning on County Highway 3 in from of lot 6 in plat of Loomis in Section 6, T. 7, R.5, Goshen Township, Belmont County, Ohio, thence swinging in a south- westerly direction a distance of approximately 450 feet and rejoining County Highway 3. Vacation Being that portion of County Highway 3 no longer needed due too the alteration Said portion being vacated lies all or partly in front of lots 7, 8, 4, 14, and 11, in said plat of Loomis.	Highway System.	e a a	
Beginning on County Highway 3 in from of lot 6 in plat of Loomis in Section 6, T. 7, R.5, Goshen Township, Belmont County, Ohio, thence swinging in a south-westerly direction a distance of approximately 450 feet and rejoining County Highway 3. Vacation Being that portion of County Highway 3 no longer needed due too the alteration Said portion being vacated lies all or partly in front of lots 7, 8, 6, 10, and 11, in said plat of Loomis.	The following is the general route	and termini of said Road:	
Beginning on County Highway 3 in from of lot 6 in plat of Loomis in Section 6, T. 7, R.5, Goshen Township, Belmont County, Ohio, thence swinging in a south-westerly direction a distance of approximately 450 feet and rejoining County Highway 3. Vacation Being that portion of County Highway 3 no longer needed due too the alteration Said portion being vacated lies all or partly in front of lots 7, 8, 6, 10, and 11, in said plat of Loomis.	ৣ% %%%%%%%%%%%%%%%%%%%%%%%%%%%%%%%%%%%	ration .	7.
6, T. 7, R.5, Goshen Township, Belmont County, Ohio, thence swinging in a south- westerly direction a distance of approximately 450 feet and rejoining County Highway 3. Vacation Being that portion of County Highway 3 no longer needed due too the alteration Said portion being vacated lies all or partly in front of lots 7, 8, 4, 14, and 11, in said plat of Loomis.	Beginning on County Highway 3 i		
westerly direction a distance of approximately 450 feet and rejoining County Highway 3. Vacation Being that portion of County Highway 3 no longer needed due too the alteration Said portion being vacated lies all or partly in front of lots 7, 8, 4, 14, and 11, in said plat of Loomis.	40		
Vacation Being that portion of County Highway 3 no longer needed due too the alteration Said portion being vacated lies all or partly in front of lots 7, 8, 0, 10, and 11, in said plat of Loomis.	(a)		
Vacation Being that portion of County Highway 3 no longer needed due too the alteration Said portion being vacated lies all or partly in front of lots 7, 8, ♠, 1♠, and 11, in said plat of Loomis.	2		
Being that portion of County Highway 3 no longer needed due too the alteration Said portion being vacated lies all or partly in front of lots 7, 8, 4, 14, and 11, in said plat of Loomis.	¥	1.9	***************************************
Said portion being vacated lies all or partly in front of lots 7, 8, 9, 19, and 11, in said plat of Loomis.		,	
in said plat of Loomis.	Being that portion of County Hi	ghway 3 no longer needed due too	the alteratio
	Said portion being vacated lies all or	partly in front of lots 7, 8, 🧖	, 1 0 , and 11,
	in said plat of Loomis.	v 5	
		9 B	
		<u> </u>	
		20	***************************************
	1	y ⁹	
	(IC)		30
	r		
			•••••••••••••••••••••••••••••••••••••••
Table 1		22.8	





therefore, be it RESOLVED, That the 21st day of February , 1979, at 230 o'clock which date we will meet at.... the site and go over the line of said proposed improvement; and be it further RESOLVED, That the 26th day of February , 19.79, at. 11:00, clock AM., be fixed as the date for a final hearing thereof, which hearing will be at the office of the Board; and be it further th the fo RESOLVED, That the Clerk of this Board be andhe is hereby directed to give notice of the time and place for both such view and hearing by publication once a week for two consecutive weeks in the ______ Times Leader a newspaper published and having general circulation in the County, which said notice shall also state briefly the character of said proposed improvement. Mr. Linch seconded the Resolution and the roll being called upon its adoption the vote resulted as follows: Mr. Sargus Yes $\mathcal{M}r$. Linch Yes Mr. Olexo Yes Adopted the 29th day of January 1979 Clerk, Board of County Commissioners of RESO. BelmontCounty, Ohio. 1. "locating," "establishing," "altering," "widening," "straightening," "vacating," or "changing the direction of."
2. "locate," "establish," "alter," "widen," "straighten," "vacate," or "change the direction of."
3. Insert "a part of," if so.
4. Strike out the word "not" if the proposed improvement is on the State Highway System, in which case the approval of the Director of Highways shall be had before proceeding further. See Sec. 6560 G. C.
5. Here set forth the general route and termini of the Road, or part thereof, to be located, established, or vacated, or the general manner in which such Road is to be altered, widened, straightened, or the direction thereof changed. RESO a final hea RESO. publica IN THE MATTER OF THE WITHOUT PETITION, AND FIX TIME OF VIEW AND FINAL HEAI County, ... PUBLIC RESOLUTION Heer Ptg. Co., Cols., O. Journal No. Adopted.

session

en p

e when

late for

hearing

nproje-

he vote

RESOLUTION—UPON VIEW OF PROPOSED IMPROVEMENT

order to county engineer Gen'l. Code, Sec. 6865 IMP. No. 816

IN THE MATTER OF THE Altering and vacating a	Office of County Commissioners,	
portion of County Highway 3 Public Road.	Belmont County, Ohio	
The Board of County Commissioner's of Belmont County, Ohio, met in	regular session	
on the 21st. day of February 1979,	at the office of the Commissioners	
with the following members present:		
•	A. J. Sargus	
	C.A. Linch	
	R.E. Olexo	
Mr. Olexo	moved the adoption of the following Resolution:	
Mr		
resulted as follows:	Ves	
Mr. Linch	Ves	
Mr. Olexo		
Mr. Oreno Mr. Adopted the 21st. day of Februar		
Adopted theday of	Mary Kapolka	

Wm. Littenthat & Sons, Cambridge, O.-89964-D

REPORT OF COUNTY ENGINEER IMP. No. 816

and

IN THE MATTER OF THE	Rev. Code, Sec. 5653.08	County Engineer's Office,	· · · · · · · · · · · · · · · · · · ·
Altering and Vacating a portio	n of	Belmont County, Ohio	
County Highway 3 (Belmont-La		February	26 1979
Public Road.			
		2 8	
To the Board of County Commissioners of Belmont Co	unty, Ohio:		= 5
The undersigned in obedience to your order dated	Feb. 21	, 19 79, proceeded on the	2nd
day of February , 1979	., to make an accurate survey and	plat of the Public Road proposed to	be improved, and
respectfully submits the following report:			
In the opinion of the undersigned the proposed impro	vement should be g	granted.	
The width to which said improvement should be open	ned is SIXTY (60) feet	· ·	

An accurate survey and plat, and an accurate and detailed description of each tract of land which the undersigned County Engineer believes will be necessary to be taken in the event the proposed improvement be made, together with the name of each owner, accompany this report and are made a part hereof.

An accurate and detailed description of the proposed improvement describing therein the center line and right of way lines follows:

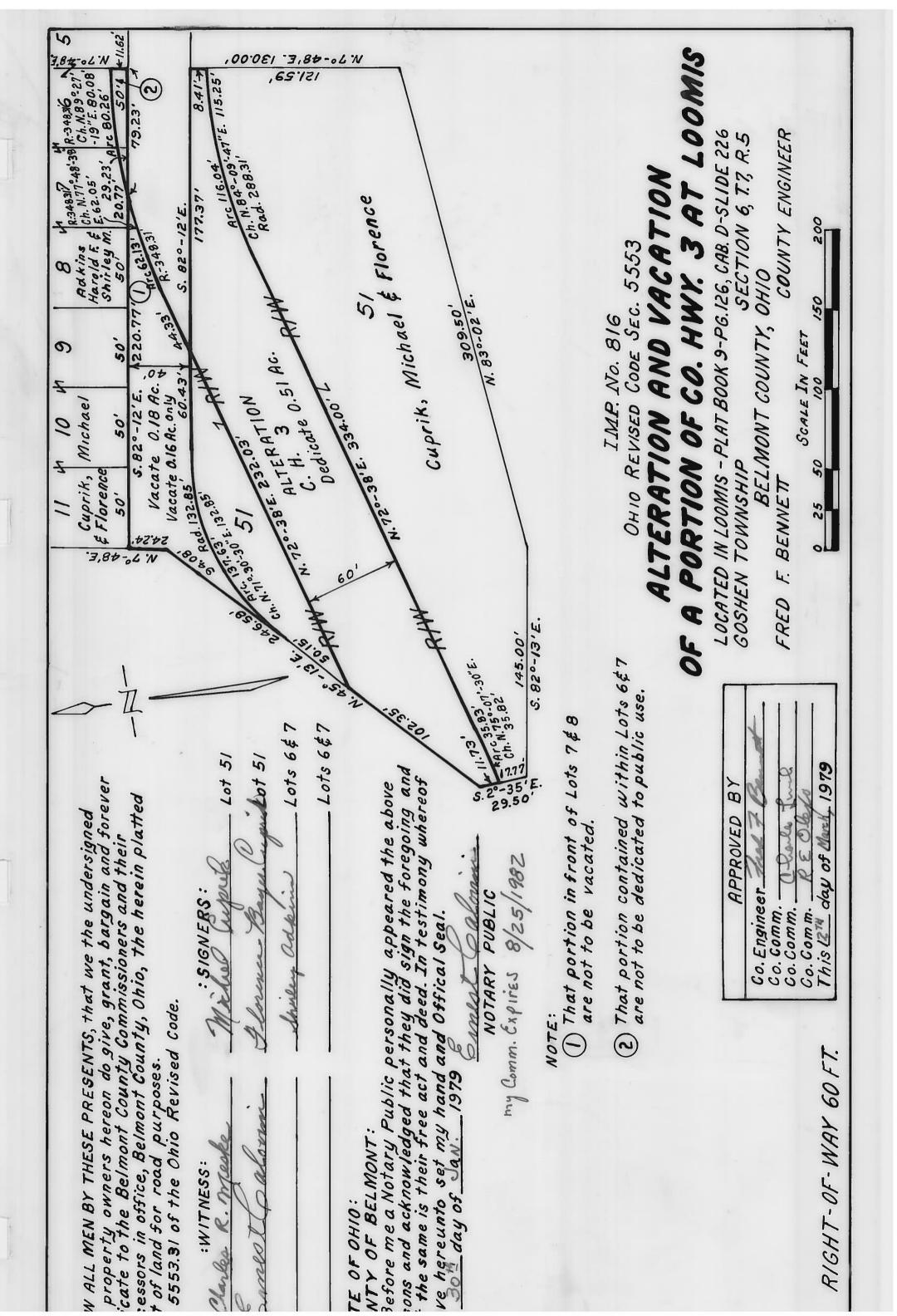
"See attached Plat"

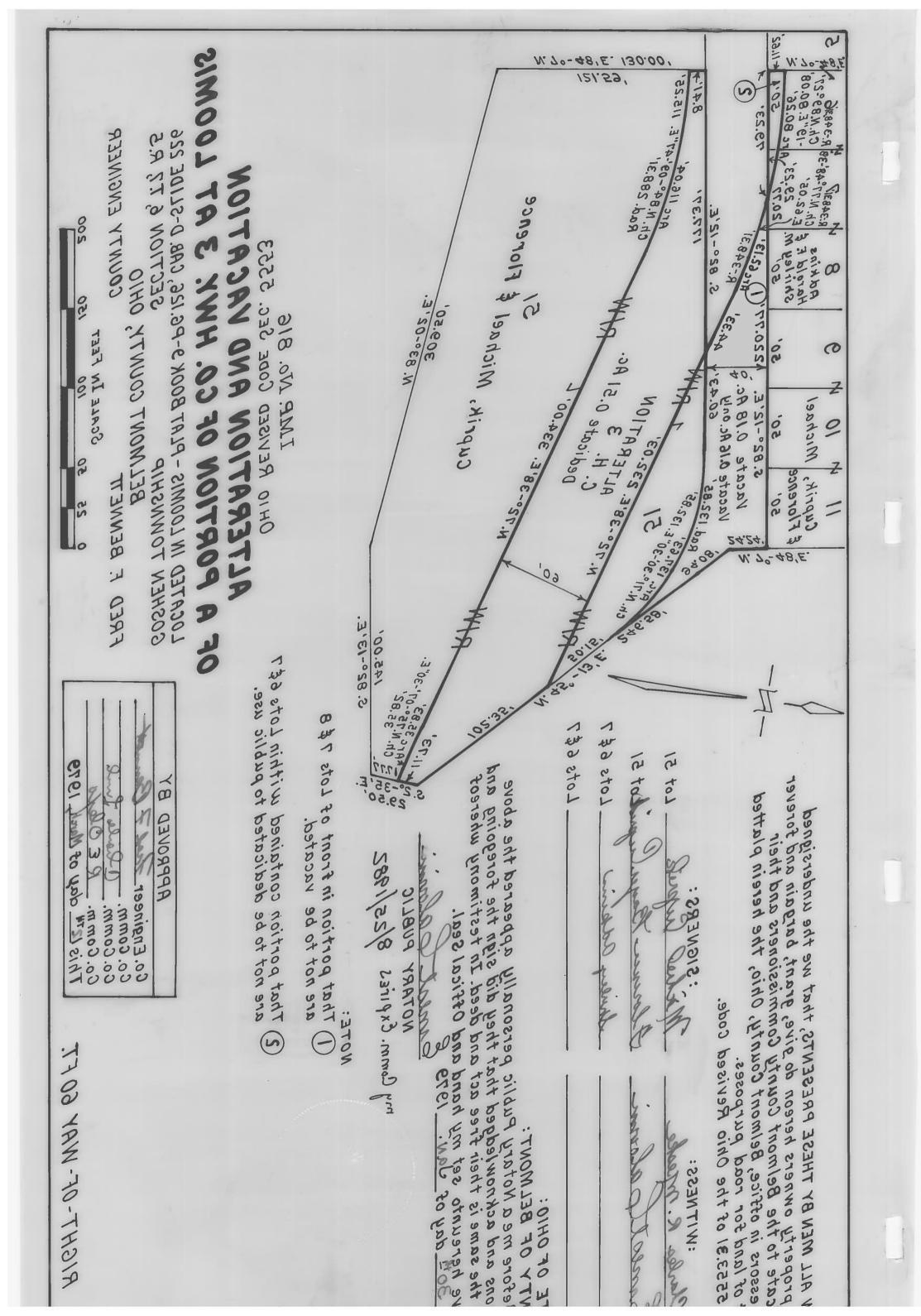
The undersigned recommends the following changes in the proposed improvement which in his judgment should be made in the event the proposed improvement be granted, to-wit:

- (1) That portion in front of Lots 7 \$ 8 are not to be vacated.
- (2) That portion contained within Lots 6 \$7 are not to be dedicated to public use.

Hearing Continued to March 12, 1979

Fred 7 Bennost





Adopted the 12 th day of March

RESOLUTION—GRANTING PROPOSED IMPROVEMENT ORDERING RECORD, ETC. IMP. No. 816		
IN THE MATTER OF	Office of County Commissioners,	
Altering & Vacating a portion of	Belmont County, Ohio	
C.H. #3 Known as	Belliont county, only	
Public Road. Belmont - Lamira		
DCIMONI - LWINIPA		
The Board of County Commissioners of Belmont County, Ohio, met in	Regular	
on the 12 th day of March	, 1979, at the office of The Commissioners	
with the following members present:		
	C. A. Linch	
	R.E. Olexo	
Mr $Olexo$	moved the adoption of the following Resolution:	
1717	rurvey, plat and detailed and accurate description as filed by the Count acceeded with the hearing of testimony bearing upon the necessity of the sai	
	ny offered, and all the facts and conditions pertaining to said matter; ther	
	provement will serve the public convenience and welfare; and be it furthe	
RESOLVED and determined to proceed with said improvement only u	pon the condition that the compensation and damages or such part thereo	
as this Board may deem reasonable and just be paid by the landowners ow	ning lands within the vicinity who will be benefited by the improvement	
and be it further	Altered A	
, ,	e same is hereby granted and said road is ordered. Altered \$	
termini which in our judgment the public convenience and welfare require, a	feet in width, with the following modifications and changes in the route and and it is hereby ordered that an accurate and detailed description of suc	
modifications and changes be entered on our Journal;	•	
1. That portion in Front of lots 7\$8 are		
2. That portion contained within lots	6 \$ 7 are not to be dedicated to publicuse	
and ha it further		
and be it further		
RESOLVED, That the County Engineer be and he is hereby directed t and detailed description of said proposed improvement, to be forthwith ente	to cause a record of the proceedings, including the survey and plat and accurate ared in the proper road records of said County;	
	seconded the Resolution and the roll being called upon its adoption the vot	
resulted as follows:	Absent	
Mr. Sargus Mr. Linch	Vaa	
174/	Yes Voc	
Mr. Olexo	Yes	

, ₁₉ **79**

Mary Kapolka

SP 💮

Sec. 5563.01 R.C. IMP. No. 816

IN THE MATTER OF THE	Office of County Commissioners,
1 Altering and Vacating a portion	Belmont County, Ohio
1 Altering and Vacating a portion 65 C.H. #3-Loomis, Goshen Tup. Public Road.	
The Board of County Commissioners of	
in Regular session on the 26 Th	day of
at the office ofwi	ith the following members present:
••••	A. J. Sargus
	C.A. Linch
	R. E. Olexo
Mr. Olexo m	oved the adoption of the following Resolution:
WHEREAS, At least ten days have elapsed since the final order of the bo	oard in the matter of this improvement, and
Williams, in teast ten days have etapsed since the fitted order of the of	sara in the matter of this improvement, and
WHEREAS, No person, firm or corporation interested, has effected an therefore, be it	appeal from our orders in the matter of the above named improvement,
RESOLVED, That it is hereby ordered that the proceedings be recorded	as provided by law, and that said road be 1 Alterel and
	le on our journal of the date of March 14, 1979,
and a copy of this resolution be forwarded to the Goshe	20 Township Trustees
,,,,,,,,,,,,,,,,,,,,,,,,,,,,,,,,,,,,,,,	2 500 100 100 100 100 100 100 100 100 100
Linch	
	conded the Resolution and the roll being called upon its adoption the vote
resulted as follows:	1,
Mr. Sargus	
Mr. Linch	Yes
MrOlexo	. Yes
Adopted the 26 th day of March	
	Mary Kapolka
	Clerk, Board of County Commissioners.
	Belmont County, Ohio