
	89964-A SP			
	PUBLIC ROAD PI	TUTION		
	ST, CLAIRSVILLE			17
	ST, CLAIRSVILLE	, Ohio,	NOVEMBER	, 19
To the Honorable Board of	County Commissioners of Belmont County, Ohio:			
	ners, freeholders of said County residing in the vicinity			
	nvenience and welfare require the $VACATI$			
	Y TWP,	20 B		
	ate and order proper proceedings in the premises, for .	VHCHJING		
	ng a road on the State Highway System.			
	eneral route and termini of said road:			
Beginning at				
His	hway System.	and the second	and the second second	
	The following is the general route and ter	mini of said Road.	Mr.m.	
	Beginning at ⁵ County Highway No. 46 i	ntersection with S. F	A 7 and then	
	terly along County Highway No. 46 a dista	IN HE	and the second	
	Hairy Kepp Lice			
A state	t word of			
	2 Cuesdays	i - ditës te inavez Nitionali - te inavez	dv.Times-Leader	
		"SEE	MAP"	



452 IMP. 772.

Wm. Lilienthal & Sons, Cambridge, O.-89964-B

SP

RESOLUTION—FIXING TIME AND PLACE OF VIEW AND OF FINAL HEARING AND NOTICE THEREOF ON PUBLIC ROAD PETITION

IN THE MATTER OF THE	Office of County Commissioners,		
VACATING A PART OF A	Belmont County, Ohio		
KNOWN AS NEW CUT ROAD PULTNEY TWP. Public Road.	>		
Petitioned for by STATE OF OHIO WITHOUT PETITION, and others.			
The Board of County Commissioners of Belmont County, Ohio, met in	REGULAR session		
on the 17 TH day of NOVEMBER, 19.	75, at the office of THE COMMISSIONERS		
with the following members present:			
	A. J. SARGUS		
لم.	F. GIFFEN		
	C.A. LINCH		
Mr. GIFFEN m	oved the adoption of the following Resolution:		
WHEREAS, A Petition signed by at least twelve freeholders of the Cou	unty residing in the vicinity of the proposed improvement has been pre-		
sented to this Board of County Commissioners requesting said Board to	ACATE A PART OF		
	cribed therein; therefore, be it		
RESOLVED, That the 17th day of DECEMBER	, 19.75, at 2:30 o'clock P.M., be fixed as the date when		
we will view the proposed improvement, on which date we will meet at <u>THE</u> 51TE			
and go over the line of said proposed improvement; and be it further			
RESOLVED, That the 22 ^{NP} day of DECEMBER	R., 19.75, at 10:00 o'clock A.M., be fixed as the date for		
a final hearing thereof, which hearing will be at the office of the Board; and	be it further		
RESOLVED, That the Clerk of this Board be and	cted to give notice of the time and place for both such view and hearing		
by publication once a week for two consecutive weeks in the TIME	5 LEADER		

a newspaper published and having general circulation in the County, which said notice shall also state briefly the character of said proposed improve-

ment.

Mr. LINCH seconded the Resolution and the roll being called upon its adoption, the vote

resulted as follows:

Mr. SARGUS YES

Mr. GIFFEN YES

Mr. LINCH YES

Adopted the 17TH day of NOVEMBER , 19.75

MADU VADALIA

	IMP. 772 453
Wm. Lilienthal & Sons, Cambridge, O89964:C SP	•
RESOLUTION	ROPOSED IMPROVEMENT
ORDER TO COUNTY	
IN THE MATTER OF THE	Office of County Commissioners,
VACATING A PART OF A	Belmont County, Ohio
<u>Public Road.</u> KNOWN AS NEW CUT ROAD PULTNEY TWP.	
TWP,	
	RECUIND.
The Board of County Commissioners of Belmont County, Ohio, met in	
on the 17 TH day of DECEMBER, 1975, at the	office of THE COMMISSIONERS
with the following members present:	
\mathcal{A}	. J. SARGUS
	A. LINCH
	H GIFFEN
Mr. LINCH moved	l the adoption of the following Resolution:
WHEREAS, On the 17th day of DECEMBER	75
proposed improvement, we, the Board of County Commissioners having jurisdicti	
and made personal view of the proposed route and termini thereof, and after fu	
pertaining thereto; therefore, be it	
RESOLVED, That we do find and consider said improvement of sufficient survey and plat of the same, and furnish an accurate and detailed description of t	
survey and plat of the same, and furnish an accurate and detailed description of t lines thereof.	ne proposed iniprovement descriving the center time and right of w
Said County Engineer shall also furnish an accurate and detailed description	n of each tract of land which he believes will be necessary to be tak
in the event the proposed improvement be made, together with the name of each	owner.
Said County Engineer shall also, at the time of making such survey, set sta	kes at the termini of each right of way line and at all angles betwee
such termini, and at sufficient other points on the right of way lines so that the	
owners and other interested persons; and be it further	· · · · · · · · ·

RESOLVED, That the said County Engineer be and he is hereby directed to make a report in writing to this Board, on or before the 22 20

day of DECEMBER, 19.75, the date fixed for the final hearing, setting forth his opinion either for or against said proposed improvement, and the width to which said improvement shall be opened, which shall not be less than thirty feet; said report shall be acompanied by said plat and detailed and accurate descriptions, and filed with the County Commissioners, and this cause is continued until said date.

Mr. <u>*CIFFEN</u>* resulted as follows:</u>

Mr. SARGUS, YES

Mr. GIFFEN YES

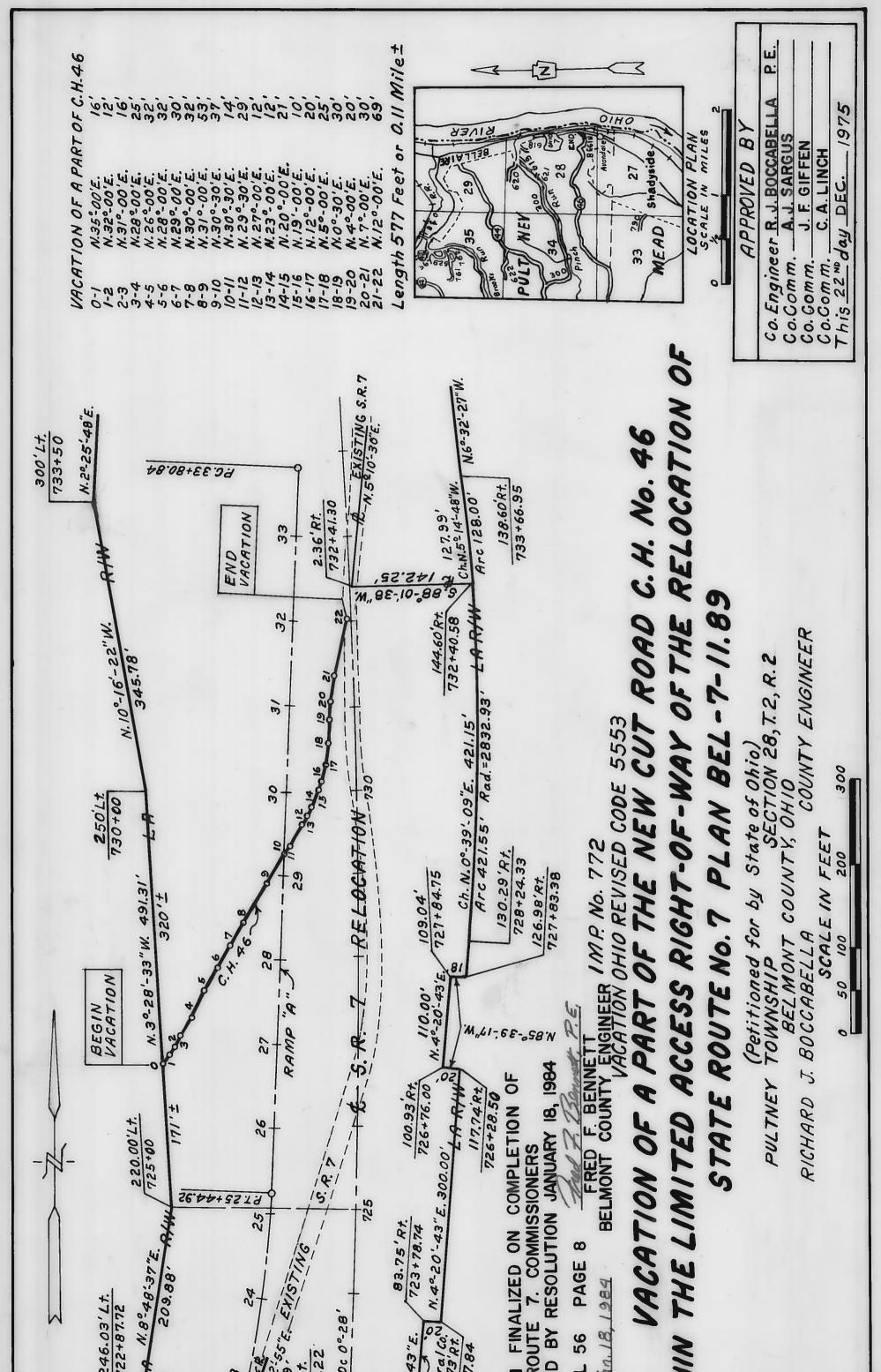
Mr. LINCH YES

Adopted the 17TH day of DECEMBER , 1975

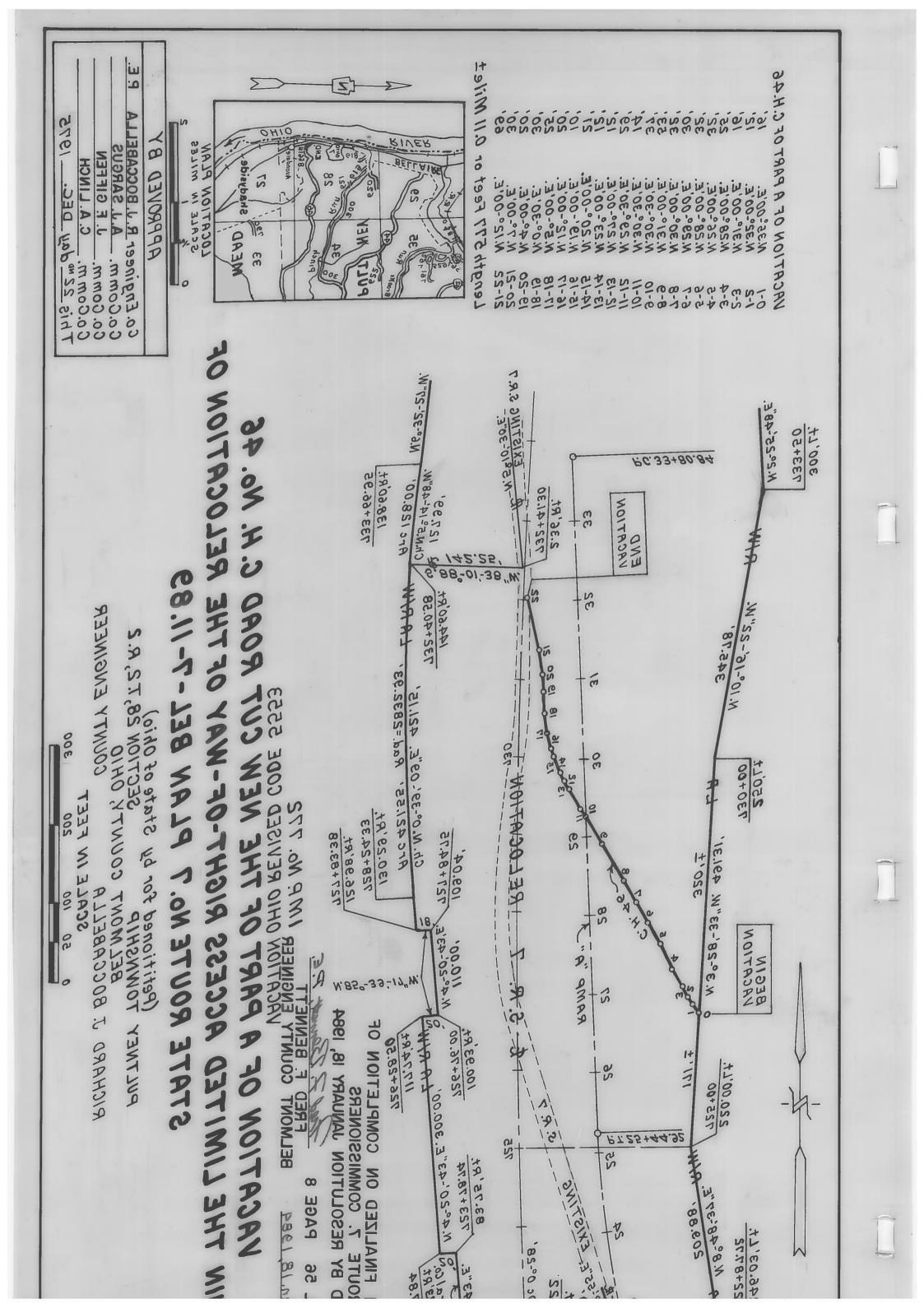
MARY KAPOLKA

1						
		REPORT OF COUNT	TY ENGINEER			
VACATING	IN THE MATTER OF THE <u>A PART OF</u>	1	 7	County Engineer's Of Belmont County, Oh		16
KNOWN AS	Public Road. NEW LUT, PUL		- <u>-</u> -	ZESE (1DEIS	, 19.7.	<u></u>
The undersigned	nty Commissioners of Belmo	lated DECEME	BER 17T	4 , 19.75, proceeded	on the 18 TH	/
lay of DECEM	BER ,	19.1.2., to make an accurat	te survey and plat o	of the Public Road proj	posed to be improved, a	und
	the undersigned the proposed	improvement should	be granted	1.		
	dia in a second through the					
	and the second state of th	and deside down	and it act of land a	the state of the s	and the second	
		, and dealed from it is a provident of the second	and it was of the 14			
e in the	n in the second is	and dealling through the g			1	
An accurate and			ing therein the cente	er line and right of way	lines follows:	
An accurate and	detailed description of the pro	oposed improvement describ		third has been and right of way	· lines follows:	
An accurate and		oposed improvement describ	ing therein the center	third the design of the second s	· lines follows:	
An accurate and		oposed improvement describ		third is a second s	, Li repart de la composition de la compositio	
An accurate and		oposed improvement describ		third leaders in the second	· lines follows:	
An accurate and		oposed improvement describ		third is a second s	lines follows:	
An accurate and		oposed improvement describ		third is the initial of way	· lines follows:	
An accurate and		oposed improvement describ		er line and right of way	lines follows:	
An accurate and		oposed improvement describ		er line and right of way	· lines follows:	
An accurate and		oposed improvement describ		third is in the indicate	· lines follows:	
An accurate and		oposed improvement describ		third less lessing in the lessing of the second sec	· lines follows:	
An accurate and		oposed improvement describ		third is indicated	· lines follows:	
An accurate and		oposed improvement describ		third is a serie of way	· lines follows:	

RICUARD BOLCAREILA



RAMP + F- - 3. R. 27 N.4 VACATION OF A PA RICHARD J. BO D BY RESOLUTION JANUARY 18, 1984 02 FINALIZED ON COMPLETION OF 100.93 Rt. 726+76.00 N. 4-20'-43"E. 300.00' LA RIN 117.74'8+ 726+28.50 220.00'27. 26 171 14:15 52.44+25.79 725 25 83.75'Rt. 723+78.74 FING PAGE 8 N.8°48'37"E. 209.88' 1984 24 246.03' Lt. 22+87.72 Dc 0°-28 7.84 11.18. L 56 '55"E. 22



Wm. Lilienthal & Sons, Cambridge, O89964-E SP	
	G PROPOSED IMPROVEMENT RECORD, ETC.
ORDERING	RECORD, EIC.
IN THE MATTER OF THE	Office of County Commissioners,
IACATING A PART OF A	Belmont County, Ohio
	>
Public Road.	
KNOWN AS NEW CUT PULTNEY TW	<u><u><u></u><u></u><u></u><u></u><u></u><u></u><u></u><u></u><u></u><u></u><u></u><u></u><u></u><u></u><u></u><u></u><u></u><u></u></u></u>
The Board of County Commissioners of Balmont County Obio met	in REGULAR session
n the	, 1975, at the office of THE COMMISSIONERS
	A. J. SARGUS
	J. F. GIFFEN
	C.A. LINCH
WHEREAS, This day this matter came on to be heard on the report ingineer, and said report having been read in open session, the Board p inprovement for the public convenience or welfare and offered either for ons; and WHEREAS, Said Board has considered said report and all the testin ore, be it	moved the adoption of the following Resolution: t, survey, plat and detailed and accurate description as filed by the County proceeded with the hearing of testimony bearing upon the necessity of the said r or against going forward with the proposed improvement by interested per- mony offered, and all the facts and conditions pertaining to said matter; there
	improvement will serve the public convenience and welfare; and be it further upon the condition that the compensation and damages or such part thereof
	upon the condition that the compensation and damages or such part thereof with the contract of the contract of the compensation and damages or such part thereof the contract of the contract
in production of production of pro- state in the solar later me	
the share of the second s	
and the first the second	and the second of the second o
the said in the second se	r apon the condition of a the compared of the mode of the mode particular of
the fact to the country of the Country Trouster, it had getter	print of the Board of County Commissioners that the interrovement is not of
officiant in providence in comparation, and it is a possible public	page of the County, Trouster, Or. printer of each benefited londered on page
and a second state of the	
and the set of the set of the proposed improvement be abandoned	It is further and real that there be included in this order and made a part of the
f and a million of the million of an internet of an	of make part of and hand, and he is farther
RESULVED. That said improvement as set forth and defined in said	report, survey, plat and detailed and accurate descriptions as filed by the
County Engineer be and the same is hereby granted and said road is here eet in width; and be it further	eby ordered

modifications and changes be entered on our Journal;

and be it further

RESOLVED, That the County Engineer be and he is hereby directed to cause a record of the proceedings, including the survey and plat and accurate and detailed description of said proposed improvement, to be forthwith entered in the proper road records of said County; and be it further RESOLVED, That the County Engineer proceed to acquire the accurate right of way in accordance with Sections 163.01 to 163.32 inclusive of the Revised Code.

Mr. <u>LINCH</u> seconded the Resolution and the roll being called upon its adoption the vote resulted as follows:

Mr. SARGUS YES Mr. GIFFEN YES Mr. & LINCH YES Adopted the 22ND day of DECEMBER, 1975 MARY KAPOLKA

IMP, 772		IMP. 772
Wm. Lilienthal & Sons, Cambridge, O.—89964-F SP		
RESOLUTION—ORDER Sec. 5563.01 R.C.	TO CLOSE ROAD	
IN THE MATTER OF THE	Office of County Commissioners,	
VACATING A PART OF NEW CUT (CH 46)	Belmont County, Ohio	
PULTNEY TWP. SEC. 28 TZ, R 2 Public Road.		
The Board of County Commissioners of BELMONT	County,	Ohio, met
REGULAR session on the	day of JANUARY	., 19 <u>84</u> ,
t the office of JHE COMMISSIONERS wi	ith the following members present:	
1	MR. SARGUS	
1	1R LINCH	
	MR. OLEXO	
A LOWINGHIP RUADS UN LUMPIFIION OF	NAL 56 PAGE B ARY 18, 1984	
Mr. Linch moved; Mr. Olexo seconded the adoption o	of the following resolution:	
RESOLUTION	a ** a **	rovement,
WHEREAS in <u>1971</u> Commissioners Journal Volume <u>44</u> Pa Vacate all and portions of Township Roads and Streets necessi state Route 470 through Richland, Pease and Pultney Townships	tated for the construction of Inter-	
WHEREAS said vacations were to become effective on 470, and		
WHEREAS, said I-470 has been completed and opened Township Roads and Streets Involved:	to traffic on November 18, 1983.	., 19,
Portion of Rich. Twp. T-315, Sec. 21, T.6, R.3 Portion of Pult. Twp. T-326, Sec. 20 & 26, T.3 R.2 All of Pult. Twp. T-328, Sec 20 & 26, T.3, R.2		
All of Pult. Twp. High St., 2nd St., 3rd St., Riverside Add., Portion of Pease & Pult. Twp. T-317, Sec 14 & 15, T.6, R.3 NOW THEREFORE BE IT RESOLVED this Board, today her		
completed and finalized and direct the County Engineer to mak Records.		
Upon roll Call:		
	Mr. Sargus Yes Mr. Linch Yes	
Passed this 18th day of January, 1984.	Mr. Olexo Yes	
	adoptio	n the vote

IN THE MATTER OF FINALIZATION OF VACATION PROCEEDINGS OF COUNTY HIGHWAY ON COMPLETION OF CONSTRUCTION OF STATE ROUTE 7, PULTNEY TOWNSHIP

JMP. 772

', Ohio

La Trans

Mr. Linch moved; Mr. Olexo seconded the adoption of the following resolution:

RESOLUTION

WHEREAS in 1975 Commissioners Journal Volume 47 Page 564 proceedings were had to Vacate a portion of County Highway necessitated for the construction of State Route 7 through Pultney Township, and

> WHEREAS said vacation was to become effective on completion of State Route 7, and WHEREAS, said S.R. 7 has been completed and opened to traffic on December 23, 1983. County Highway Involved:

> > • *

4

Portion of C.H. 46, Pult. Twp., Sec. 23, T.2, R.2

14

NOW THEREFORE BE IT RESOLVED this Board, today hereby declares said vacation is completed and finalized and direct the County Engineer to make the proper entries in the Road Records. Upon Roll Call:

> Mr. Sargus Yes Mr. Linch Mr. Olexo

Yes

and the second

.

•

Passed this 18th day of January, 1984.