PUBLIC ROAD PETITION IMP. #739		
St. Clairsville, Ohio, April 15th, 1974		
To the Honorable Board of County Commissioners of Belmont County, Ohio:		
The undersign petitioners, freeholders of said County residing in the vicinity of the proposed improvement hereinafter described, respectfully represent that the public convenience and welfare require the Vacation (Union Township Road No. 349)		
ofa Public Road on the line hereinafter described, and make		
application to you to institute and order proper proceedings in the premises, for		
such road, the same not being a road on the State Highway System.		

The following is the general route and termini of said road:

Beginning at a point in the centerline of Union Township Road No. 349; said point situated in State of Ohio, County of Belmont, Township of Union, Section No. 36 and referenced as follows: From the south east corner of Section No. 36 West along the south line of said section for a distance of 2,470 feet more or less; thence at a right angle thereto north for a distance off 770 feet more or less, the place of beginning; thence southeasterly for a distance 700 feet more or less; thence easterly for a distance of 1,850 feet more or less; thence southeasterly for a distance of 2,100 feet more or less; thence easterly for a distance of 350 feet more or less to the terminus of the road herein petitioned for vacation; said terminus situated in the State of Ohio, County of Belmont, Township of Union, Section No. 29 and reférenced as follows: From the northwest corner of said section south along the west line for a distance of 1,050 feet more or less; thence at a right angle thereto east for a distance of 1,890 feet more or less to the terminus at the intersection of Union Township Road No. 349 and Belmont County Road No. 104. Total distance overall being 5,000 feet more or less (0,95 Mile),

Consolidation Coal Company, Central Division, states that it is the owner of surface or right to mine coal underlying and adjacent to said road and that the traveling public will not be inconvenienced by said vacation.

Dated this	April	, A. D. 19.74
PETITIONERS' NAMES	TAXIN PE	NG DISTRICT OF COUNTY IN WHICH ETITIONER OWNS REAL ESTATE

Consolidation Coal Company

By: Elmer Loper, Agent Charles L. Smith Gerald A. Gossett John J. Spiga Commissioners Journal Vol. 46 Pg. 455

April 3-74 April 4-74 April 10-74 April 10-74

Wm. Lilienthal & Sons, Cambridge, O64392-8 RESOLUTION—FIXING TIME AND PLACE OF VIEW AND OF FINAL HEARING AND NOTICE THEREOF ON PUBLIC ROAD PETITION IMP. #739		
IN THE MATTER OF THE	Office of County Commissioners,	
Vacation of T-349 Known as	Belmont County, Ohio	
Murphy's Ridge Road Union Township Public Road.	*	
Petitioned for by Consolidation Coal Co.		
Central Division, and others.		
The Board of County Commissioners of Belmont County, Ohio, met in	Regular session	
on the $15\frac{th}{day of}$ April 1975	t, at the office of Belmont County Commissioners	
with the following members present:		
	C. A. Linch	
	A. J. Sargus	
	J.F. Giffen	
Mr. Giffen mou	ped the adoption of the following Resolution:	
WHEREAS, A Petition signed by at least twelve freeholders of the Coun	ty residing in the vicinity of the proposed improvement has been pre-	
sented to this Board of County Commissioners requesting said Board to Vac	ation of T-349 Known as	
Murphy's Ridge a Public Road as descr	ibed therein; therefore, be it	
RESOLVED, That the 8th day of May	, 19.74, at 2:00 o'clock P.M., be fixed as the date when	
we will view the proposed improvement, on which date we will meet at <u>the site</u>		
and go over the line of said proposed improvement; and be it further		
RESOLVED, That the 5th day of June	, 19.74, at 10:30 o'clock A.M., be fixed as the date for	
a final hearing thereof, which hearing will be at the office of the Board; and be it further		
RESOLVED, That the Clerk of this Board be and he is hereby directed to give notice of the time and place for both such view and hearing		
by publication once a week for two consecutive weeks in the Times -	Leader	

a newspaper published and having general circulation in the County, which said notice shall also state briefly the character of said proposed improve-

ment.

Mr. Sargus seconded the Resolution and the roll being called upon its adoption, the vote resulted as follows: Mr. C. A. Linch, VES Mr. A. J. Sargus, VES Mr. J. F. Giffen, NES Mr. Marene, NES Mr. Marene, NES Mr. M. J. Sargus

on the <u><u>Sth</u> day of <u>May</u>, 1974, at the office of <u>Belmont County Commissioners</u> with the following members present: <u><u>Charles A. Linch</u> <u>A. J. Sargus</u> <u>James F. Giffen</u> <u>Mr. <u>J. F. Giffen</u> moved the adoption of the following Resolution: <u>WHEREAS</u>, On the <u><u>8</u><u>th</u> day of <u>May</u>, 1974, the time heretofore fixed for view of the proposed improvement, we, the Board of County Commissioners having jurisdiction in said matter, went upon the line of said proposed improvement and made personal view of the proposed route and termini thereof, and after full investigation and due consideration of all the facts and condition pertaining thereto; therefore, be it <u>RESOLVED</u>, That we do find and consider said improvement of sufficient public importance to instruct the County Engineer to make an accurate survey and plat of the same, and furnish an accurate and detailed description of the proposed improvement describing the center line and right of way lines thereof. Said County Engineer shall also furnish an accurate and detailed description of each tract of land which he believes will be necessary to be taken in the event the proposed improvement be made, together with the name of each owner. Said County Engineer shall also, at the time of making such survey, set stakes at the termini of each right of way line and at all angles between</u></u></u></u>		
IMP, #739 IN THE MATTER OF THE $Vacation of T-349 Known as Murphy's Ridge Read Union Township Public Read. Consolidation County Onumissioners Belmont County, Ohio Consolidation County Commissioners of Belmant County, Ohio, met in Special The Board of County Commissioners of Belmant County, Ohio, met in Special the following members present: Charles A, Linch A, J, Sargus James F, Giffen Mr. J.F. Giffen Mr. J.$	RESOLUTION—UPON VIEW O	F PROPOSED IMPROVEMENT
IN THE MATTER OF THE Vacation of T-349 Known as Murphy's Ridge Read Union Township Public Road Consolidation County Commissioners Balmont County, Ohio, met in Special Division The Board of County Commissioners of Balmont County, Ohio, met in Special / Special / Speci	ORDER TO COUN	NTY ENGINEER
IN THE MATTER OF THE Vacation of T-349 Known as Murphy's Ridge Read Union Township Public Rood Consolidation County Commissioners Public Rood Consolidation County Commissioners of Belmont County, Ohio, met in Special Division The Board of County Commissioners of Belmont County, Ohio, met in Special (service on the <u>Sth</u> day of <u>May</u> , 1974, at the office of <u>Belmont</u> County Commissioners with the following members present: Charles A. Linch A. J. Sargus James F. Giffen Mr. <u>J. F. Giffen</u> moved the adoption of the following Resolution: WHEREAS, On the <u>Sth</u> day of <u>May</u> , 1974, the time heretofore fixed for view of the proposed improvement, use, the Board of County Commissioners having jurisdiction in said matter, went upon the line of said proposed improvement and made personal view of the proposed roate and termini thereol, and after full investigation and due consideration of all the facts and condition pertaining therefore, be it RESOLVED. That we do find and consider said improvement of sufficient public importance to instruct the County Engineer to make an occurate and read of the same, and furnish an accurate and detailed description of each tract of land which he believes will be necessary to be taken Said County Engineer shall also furnish an accurate and detailed description of each tract of land which he believes will be necessary to be taken such termini, and a sufficient other points on the right of way lines to that the bounds of the proposed improvement may be discernible to proposed intervent the proposed improvement be made, together with the name of each owner.		TMP #739
Vacation of T-349 Known as Murphy's Ridge_Read_Union_Township		
$\frac{Vacation of T-349 Known as Murphy's}{Ridge Road Union Township}$ Public Road. Consolidation Coal Company Central Division The Board of County Commissioners of Belmont County, Ohio, met in $\frac{Special}{Special}$ Belmont County. Ohio The Board of County Commissioners of Belmont County, Ohio, met in $\frac{Sth}{day of} May$ $\frac{1974}{1974}, at the office of Belmont County. Commissioners \frac{Sth}{J} day of May \frac{1974}{1974}, at the office of Belmont County. Commissioners \frac{Sth}{J} day of May \frac{1974}{1974}, at the office of Belmont County. Commissioners \frac{Sth}{J} day of May \frac{1974}{1974}, at the office of Belmont County. Commissioners \frac{Sth}{J} day of May \frac{1974}{1974}, the office of County Commissioners \frac{Sth}{J} day of May \frac{1974}{1974}, the time heretofore fized for view of the proposed improvement and made personal view of the proposed of county Commissioners having jurisdiction in suid matter, went upon the line of suid proposed improvement and made personal view of the proposed or use and termini thereof, and effect proposed improvement describing the center line and right of use of interves that of the same, and jurnish an accurate and detailed description of the proposed improvement describing the center line and right of use functions of the proposed improvement description of each tract of lend which he believes will be necessary to be taken in the event the proposed improvement be made, together with the name of each unart. Said County Engineer shall also, at the time of making such survey, set stakes at the termini of each right of use y line and at all angles between such termini, and at sufficient other points on the right of use y lines of the roopsed improvement be made, together with the name of each owner.$	12 S 1	
Ridge Raad Union Township Public Road Dublic Road Consolidation Coal Company Central Division Special sexio Consolidation Coal Company sexio Cantral Division Special sexio on the Std day of May , 1974., at the office of Selmont County, Commissioners of Belmont County, Ohio, met in Special sexio on the Std day of May , 1974., at the office of Selmont County, Commissioners sexio with the following members present: Charles A. Linch A. J. Sargus Mr. J. F. Giffen mowed the adoption of the following Resolution: sexion WHEREAS, On the 8th day of May , 1974., the time heretofore fixed for view of the proposed improvement and made personal view of the proposed more or and made personal view of the proposed more or and made personal view of the proposed route and termini thereof, and after full investigation and due consideration of all the facts and condition pertaining thereicy, therefore, be it NESOLVED, That we do find and consider soid improvement of sufficient public importance to instruct the County Engineer to make an accurate survey and plat of the same, and furnish an accurate and detailed description o		Office of County Commissioners
Public Road. Consolidation Coal Company Contral Division The Board of County Commissioners of Belmont County, Ohio, met in Special The Board of County Commissioners of Belmont County, Ohio, met in Special The Board of County Commissioners of Belmont County, Ohio, met in Special The Board of County Commissioners of Belmont County, Ohio, met in Special The Board of County Commissioners of Belmont County, Ohio, met in Special Contract County Commissioners of Belmont County, Ohio, met in Special County Commissioners of Belmont County, Ohio, met in Special County Commissioners of Belmont County, Ohio, met in Special County Commissioners of Belmont County, Ohio, met in County Commissioners With the following members present: Charles A. Linch A. J. Sargus James F. Giffen Mr. J. F. Giffen Mr. J. F. Giffen Mr. May 1974, the time heretofore fixed for view of the proposed improvement, we, the Board of County Commissioners having jurisdiction in sold matter, went upon the line of soid proposed improvement and made personal view of the proposed route and termini thereof, and after full investigation and due consideration of all the facts and condition pertaining thereto; therefore, be it RESOLVED, That we do find and consider said improvement of sufficient public importance to instruct the County Engineer to make an accurate survey and plat of the same, and furnish an accurate and detailed description of the proposed improvement describing the center line and right of way ilines thereof. Said County Engineer shall also furnish an accurate and detailed description of each tract of land which he believes will be necessary to be taken in the event the proposed improvement be made, together with the name of each owner. Said County Engineer shall also, at the time of making such survey, set stakes at the termini of each right of way line and at all angles between use termini, and at sufficient other points on the right of way lines that the bounds of the proposed improvement may be discervible to properse		
Consolidation Coal Company Central Division The Board of County Commissioners of Belmont County, Ohio, met in <u>Special</u> session on the <u>Sth</u> day of <u>May</u> , 1974, at the office of <u>Belmont County Commissioners</u> with the following members present: <u>Charles A. Linch</u> <u>A. J. Sargus</u> <u>James F. Giffen</u> <u>Mr. J.F. Giffen</u> <u>moved the adoption of the following Resolution</u> : <u>were and made personal view of the proposed route and termini thereof, and after full investigation and due consideration of all the facts and condition pertaining therefore, be it <u>RESOLVED</u>, That we do find and consider said improvement of sufficient public importance to instruct the County Engineer to make an accurate survey and plat of the same, and jurnish an accurate and detailed description of the proposed improvement describing the center line and right of user Said County Engineer shall also furnish an accurate and detailed description of each tract of land which he believes will be necessary to be taker in the event the proposed improvement be made, together with the name of each owner.</u>	Ridge Road Union Jownship	bemont County, Unio
Central Division The Board of County Commissioners of Belmont County, Ohio, met in Special session on the <u>stb</u> day of <u>May</u> , 1974, at the office of <u>Belmont County Commissioners sciencers</u> with the following members present: with the following members present: Charles A. Linch A. J. Sargus James F. Giffen Mr. J.F. Giffen moved the adoption of the following Resolution: WHEREAS, On the <u>6th</u> day of <u>May</u> , 1974, the time heretofore fixed for view of the proposed improvement, we, the Board of County Commissioners having jurisdiction in said matter, went upon the line of said proposed improvement, we, the Board of County Commissioners having jurisdiction and due consideration of all the facts and condition. RESOLVED, That we do find and consider said improvement of sufficient public importance to instruct the County Engineer to make an accurate survey and plat of the same, and jurnish an accurate and detailed description of the proposed improvement describing the center line and right of way inset shere of; Said County Engineer shall also furnish an accurate and detailed description of each tract of land which he believes will be necessary to be taken in the event the proposed improvement be made, together with the name of each owner. Said County Engineer shall also, at the time of making such survey, set stakes at the termini of each right of way line and at all angles between much termini, and at sufficient other points on the right of uary line so that the bounds of the proposed improvement may be discervible to property		
The Board of County Commissioners of Belmont County, Ohio, met in <u>Special</u> session on the <u>Sth</u> day of <u>May</u> , 1974, at the office of <u>Belmont County Commissioners</u> with the following members present: <u>Charles A. Linch</u> <u>A. J. Sargus</u> <u>James F. Giffen</u> <u>Mr. J. F. Giffen</u> moved the adoption of the following Resolution: <u>WHEREAS, On the <u>Sth</u> day of <u>May</u>, 1974, the time heretofore fixed for view of the proposed improvement, we, the Board of County Commissioners having jurisdiction in said matter, went upon the line of said proposed improvement and made personal view of the proposed route and termini thereof, and after full investigation and due consideration of all the facts and condition pertaining thereto; therefore, be it RESOLVED, That we do find and consider said improvement of sufficient public importance to instruct the County Engineer to make an accurate survey and plat of the same, and furnish an accurate and detailed description of the proposed improvement describing the center line and right of way lines thereof. Said County Engineer shall also, at the time of making such survey, set stakes at the termini of each right of way line and at all angles between much terminin, and at sufficient other points on the right of way lines so that the bounds of the proposed improvement may be discernible to proposed</u>	Central Division	
on the <u>8th</u> day of <u>May</u> , 1974, at the office of <u>Belmont</u> County Commissioners with the following members present: <u>Charles A. Linch</u> <u>A. J. Sargus</u> <u>James F. Giffen</u> <u>Mr. <u>J. F. Giffen</u> <u>moved the adoption of the following Resolution:</u> <u>WHEREAS, On the <u>8th</u> day of <u>May</u>, 1974, the time heretofore fixed for view of the proposed improvement, we, the Board of County Commissioners having jurisdiction in said matter, went upon the line of said proposed improvement and made personal view of the proposed route and termini thereof, and after full investigation and due consideration of all the facts and conditions pertaining thereto; therefore, be it <u>RESOLVED</u>, That we do find and consider said improvement of sufficient public importance to instruct the County Engineer to make an accurate survey and plat of the same, and furnish an accurate and detailed description of the proposed improvement describing the center line and right of way lines thereof. <u>Said County Engineer shall also furnish an accurate and detailed description of each tract of land which he believes will be necessary to be taken in the event the proposed improvement be made, together with the name of each owner. <u>Said County Engineer shall also, at the time of making such survey</u>, set stakes at the termini of each right of way line and at all angles between such termini, and at sufficient other points on the right of way lines so that the bounds of the proposed improvement may be discernible to property</u></u></u>	Central Division	
on the <u>8th</u> day of <u>May</u> , 1974, at the office of <u>Belmont</u> <u>County</u> <u>Commissioners</u> with the following members present: <u>Charles A. Linch</u> <u>A. J. Sargus</u> <u>James F. Giffen</u> <u>Mr. <u>J. F. Giffen</u> <u>moved the adoption of the following Resolution:</u> <u>WHEREAS</u>, On the <u>8th</u> day of <u>May</u>, 1974, the time heretofore fixed for view of the proposed improvement, we, the Board of County Commissioners having jurisdiction in said matter, went upon the line of said proposed improvement and made personal view of the proposed route and termini thereof, and after full investigation and due consideration of all the facts and conditions pertaining thereto; therefore, be it <u>RESOLVED</u>, That we do find and consider said improvement of sufficient public importance to instruct the County Engineer to make an accurate survey and plat of the same, and furnish an accurate and detailed description of the proposed improvement describing the center line and right of way lines thereof. <u>Said County Engineer shall also furnish an accurate and detailed description of each tract of land which he believes will be necessary to be taken in the event the proposed improvement be made, together with the name of each owner</u>.</u>		Sector 1
with the following members present:	The Board of County Commissioners of Belmont County, Ohio, met in	Special sessio
with the following members present:	on the <u>8th</u> day of May 1974	at the office of Belmont County Commissioners
Charles A. Linch A. J. Sargus James F. Giffen Mr. J.F. Giffen WHEREAS, On the $\theta^{\underline{th}}$ day of May Improvement, we, the Board of County Commissioners having jurisdiction in said matter, went upon the line of said proposed improvement, we, the Board of County Commissioners having jurisdiction in said matter, went upon the line of said proposed improvement and made personal view of the proposed route and termini thereof, and after full investigation and due consideration of all the facts and conditions pertaining thereto; therefore, be it RESOLVED, That we do find and consider said improvement of sufficient public importance to instruct the County Engineer to make an accurate survey and plat of the same, and furnish an accurate and detailed description of the proposed improvement describing the center line and right of way lines thereof. Said County Engineer shall also furnish an accurate and detailed description of each tract of land which he believes will be necessary to be taken in the event the proposed improvement be made, together with the name of each owner. Said County Engineer shall also, at the time of making such survey, set stakes at the termini of each right of way line and at all angles between such termini, and at sufficient other points on the right of way lines so that the bounds of the proposed improvement may be discernible to property		
A. J. Sargus James F. Giffen Mr. J.F.Giffen WHEREAS, On the <u>adv</u> of <u>may</u> , 1974, the time heretofore fixed for view of the proposed improvement, we, the Board of County Commissioners having jurisdiction in said matter, went upon the line of said proposed improvement and made personal view of the proposed route and termini thereof, and after full investigation and due consideration of all the facts and conditions pertaining thereto; therefore, be it RESOLVED, That we do find and consider said improvement of sufficient public importance to instruct the County Engineer to make an accurate survey and plat of the same, and furnish an accurate and detailed description of the proposed improvement describing the center line and right of way lines thereof. Said County Engineer shall also furnish an accurate and detailed description of each tract of land which he believes will be necessary to be taken in the event the proposed improvement be made, together with the name of each owner. Said County Engineer shall also, at the time of making such survey, set stakes at the termini of each right of way line and at all angles between such termini, and at sufficient other points on the right of way lines so that the bounds of the proposed improvement may be discernible to property	with the following members present:	
A. J. Sargus James F. Giffen Mr. J.F.Giffen MHEREAS, On the <u>adv</u> <u>at the</u> day of <u>May</u> , 1974, the time heretofore fixed for view of the proposed improvement, we, the Board of County Commissioners having jurisdiction in said matter, went upon the line of said proposed improvement and made personal view of the proposed route and termini thereof, and after full investigation and due consideration of all the facts and conditions pertaining thereto; therefore, be it RESOLVED, That we do find and consider said improvement of sufficient public importance to instruct the County Engineer to make an accurate survey and plat of the same, and furnish an accurate and detailed description of the proposed improvement describing the center line and right of way lines thereof. Said County Engineer shall also furnish an accurate and detailed description of each tract of land which he believes will be necessary to be taken in the event the proposed improvement be made, together with the name of each owner. Said County Engineer shall also, at the time of making such survey, set stakes at the termini of each right of way line and at all angles between such termini, and at sufficient other points on the right of way lines so that the bounds of the proposed improvement may be discernible to property		Charles A. Linch
James F. Giffen Mr. J.F. Giffen MHEREAS, On the 8 th day of May proposed improvement, we, the Board of County Commissioners having jurisdiction in said matter, went upon the line of said proposed improvement and made personal view of the proposed route and termini thereof, and after full investigation and due consideration of all the facts and condition pertaining thereto; therefore, be it RESOLVED, That we do find and consider said improvement of sufficient public importance to instruct the County Engineer to make an accurate survey and plat of the same, and furnish an accurate and detailed description of the proposed improvement describing the center line and right of way lines thereof. Said County Engineer shall also furnish an accurate and detailed description of each tract of land which he believes will be necessary to be taken in the event the proposed improvement be made, together with the name of each owner. Said County Engineer shall also, at the time of making such survey, set stakes at the termini of each right of way line and at all angles between such termini, and at sufficient other points on the right of way lines so that the bounds of the proposed improvement may be discernible to property		
Mr. J.F.Giffen moved the adoption of the following Resolution: WHEREAS, On the <u>g th</u> day of <u>May</u> , 1974, the time heretofore fixed for view of the proposed improvement, we, the Board of County Commissioners having jurisdiction in said matter, went upon the line of said proposed improvement and made personal view of the proposed route and termini thereof, and after full investigation and due consideration of all the facts and condition pertaining thereto; therefore, be it RESOLVED, That we do find and consider said improvement of sufficient public importance to instruct the County Engineer to make an accurate survey and plat of the same, and furnish an accurate and detailed description of the proposed improvement describing the center line and right of way lines thereof. Said County Engineer shall also furnish an accurate and detailed description of each tract of land which he believes will be necessary to be taken in the event the proposed improvement be made, together with the name of each owner. Said County Engineer shall also, at the time of making such survey, set stakes at the termini of each right of way line and at all angles between such termini, and at sufficient other points on the right of way lines so that the bounds of the proposed improvement may be discernible to property		A. J. Sargus
Mr. J.F.Giffen moved the adoption of the following Resolution: WHEREAS, On the <u>gth</u> day of <u>May</u> , 1974, the time heretofore fixed for view of the proposed improvement, we, the Board of County Commissioners having jurisdiction in said matter, went upon the line of said proposed improvement and made personal view of the proposed route and termini thereof, and after full investigation and due consideration of all the facts and conditions pertaining thereto; therefore, be it RESOLVED, That we do find and consider said improvement of sufficient public importance to instruct the County Engineer to make an accurate survey and plat of the same, and furnish an accurate and detailed description of the proposed improvement describing the center line and right of way lines thereof. Said County Engineer shall also furnish an accurate and detailed description of each tract of land which he believes will be necessary to be taken in the event the proposed improvement be made, together with the name of each owner. Said County Engineer shall also, at the time of making such survey, set stakes at the termini of each right of way line and at all angles between such termini, and at sufficient other points on the right of way lines so that the bounds of the proposed improvement may be discernible to property		James E Cifford
WHEREAS, On the <u>bard</u> day of <u>May</u> , <u>1974</u> , the time heretofore fixed for view of the proposed improvement, we, the Board of County Commissioners having jurisdiction in said matter, went upon the line of said proposed improvement and made personal view of the proposed route and termini thereof, and after full investigation and due consideration of all the facts and conditions pertaining thereto; therefore, be it RESOLVED, That we do find and consider said improvement of sufficient public importance to instruct the County Engineer to make an accurate survey and plat of the same, and furnish an accurate and detailed description of the proposed improvement describing the center line and right of way lines thereof. Said County Engineer shall also furnish an accurate and detailed description of each tract of land which he believes will be necessary to be taken in the event the proposed improvement be made, together with the name of each owner. Said County Engineer shall also, at the time of making such survey, set stakes at the termini of each right of way line and at all angles between such termini, and at sufficient other points on the right of way lines so that the bounds of the proposed improvement may be discernible to property		oames 7. GTJJEn
WHEREAS, On the day of day of May, 1974, the time heretofore fixed for view of the proposed improvement, we, the Board of County Commissioners having jurisdiction in said matter, went upon the line of said proposed improvement, and made personal view of the proposed route and termini thereof, and after full investigation and due consideration of all the facts and conditions pertaining thereto; therefore, be it RESOLVED, That we do find and consider said improvement of sufficient public importance to instruct the County Engineer to make an accurate survey and plat of the same, and furnish an accurate and detailed description of the proposed improvement describing the center line and right of way lines thereof. Said County Engineer shall also furnish an accurate and detailed description of each tract of land which he believes will be necessary to be taken in the event the proposed improvement be made, together with the name of each owner. Said County Engineer shall also, at the time of making such survey, set stakes at the termini of each right of way line and at all angles between such termini, and at sufficient other points on the right of way lines so that the bounds of the proposed improvement may be discernible to property	Mr. J.F. Gíffen	noved the adoption of the following Resolution:
proposed improvement, we, the Board of County Commissioners having jurisdiction in said matter, went upon the line of said proposed improvement and made personal view of the proposed route and termini thereof, and after full investigation and due consideration of all the facts and conditions pertaining thereto; therefore, be it RESOLVED, That we do find and consider said improvement of sufficient public importance to instruct the County Engineer to make an accurate survey and plat of the same, and furnish an accurate and detailed description of the proposed improvement describing the center line and right of way lines thereof. Said County Engineer shall also furnish an accurate and detailed description of each tract of land which he believes will be necessary to be taken in the event the proposed improvement be made, together with the name of each owner. Said County Engineer shall also, at the time of making such survey, set stakes at the termini of each right of way line and at all angles between such termini, and at sufficient other points on the right of way lines so that the bounds of the proposed improvement may be discernible to property		
and made personal view of the proposed route and termini thereof, and after full investigation and due consideration of all the facts and conditions pertaining thereto; therefore, be it RESOLVED, That we do find and consider said improvement of sufficient public importance to instruct the County Engineer to make an accurate survey and plat of the same, and furnish an accurate and detailed description of the proposed improvement describing the center line and right of way lines thereof. Said County Engineer shall also furnish an accurate and detailed description of each tract of land which he believes will be necessary to be taken in the event the proposed improvement be made, together with the name of each owner. Said County Engineer shall also, at the time of making such survey, set stakes at the termini of each right of way line and at all angles between such termini, and at sufficient other points on the right of way lines so that the bounds of the proposed improvement may be discernible to property	WHEREAS, On the day of	1974, the time heretofore fixed for view of the
pertaining thereto; therefore, be it RESOLVED, That we do find and consider said improvement of sufficient public importance to instruct the County Engineer to make an accurate survey and plat of the same, and furnish an accurate and detailed description of the proposed improvement describing the center line and right of way lines thereof. Said County Engineer shall also furnish an accurate and detailed description of each tract of land which he believes will be necessary to be taken in the event the proposed improvement be made, together with the name of each owner. Said County Engineer shall also, at the time of making such survey, set stakes at the termini of each right of way line and at all angles between such termini, and at sufficient other points on the right of way lines so that the bounds of the proposed improvement may be discernible to property	proposed improvement, we, the Board of County Commissioners having juris	diction in said matter, went upon the line of said proposed improvement
RESOLVED, That we do find and consider said improvement of sufficient public importance to instruct the County Engineer to make an accurate survey and plat of the same, and furnish an accurate and detailed description of the proposed improvement describing the center line and right of way lines thereof. Said County Engineer shall also furnish an accurate and detailed description of each tract of land which he believes will be necessary to be taken in the event the proposed improvement be made, together with the name of each owner. Said County Engineer shall also, at the time of making such survey, set stakes at the termini of each right of way line and at all angles between such termini, and at sufficient other points on the right of way lines so that the bounds of the proposed improvement may be discernible to property		er full investigation and due consideration of all the facts and condition.
survey and plat of the same, and furnish an accurate and detailed description of the proposed improvement describing the center line and right of way lines thereof. Said County Engineer shall also furnish an accurate and detailed description of each tract of land which he believes will be necessary to be taken in the event the proposed improvement be made, together with the name of each owner. Said County Engineer shall also, at the time of making such survey, set stakes at the termini of each right of way line and at all angles between such termini, and at sufficient other points on the right of way lines so that the bounds of the proposed improvement may be discernible to property		
lines thereof. Said County Engineer shall also furnish an accurate and detailed description of each tract of land which he believes will be necessary to be taken in the event the proposed improvement be made, together with the name of each owner. Said County Engineer shall also, at the time of making such survey, set stakes at the termini of each right of way line and at all angles between such termini, and at sufficient other points on the right of way lines so that the bounds of the proposed improvement may be discernible to property	RESOLVED, That we do find and consider said improvement of sufficient	ent public importance to instruct the County Engineer to make an accurate
Said County Engineer shall also furnish an accurate and detailed description of each tract of land which he believes will be necessary to be taken in the event the proposed improvement be made, together with the name of each owner. Said County Engineer shall also, at the time of making such survey, set stakes at the termini of each right of way line and at all angles between such termini, and at sufficient other points on the right of way lines so that the bounds of the proposed improvement may be discernible to property	survey and plat of the same, and furnish an accurate and detailed description	of the proposed improvement describing the center line and right of way
in the event the proposed improvement be made, together with the name of each owner. Said County Engineer shall also, at the time of making such survey, set stakes at the termini of each right of way line and at all angles between such termini, and at sufficient other points on the right of way lines so that the bounds of the proposed improvement may be discernible to property	lines thereof.	
in the event the proposed improvement be made, together with the name of each owner. Said County Engineer shall also, at the time of making such survey, set stakes at the termini of each right of way line and at all angles between such termini, and at sufficient other points on the right of way lines so that the bounds of the proposed improvement may be discernible to property	Said County Engineer shall also furnish an accurate and detailed description	ntion of each tract of land which he half in the
Said County Engineer shall also, at the time of making such survey, set stakes at the termini of each right of way line and at all angles between such termini, and at sufficient other points on the right of way lines so that the bounds of the proposed improvement may be discernible to property	in the event the proposed improvement be made, together with the name of e	each owner.
such termini, and at sufficient other points on the right of way lines so that the bounds of the proposed improvement may be discernible to property	Term .	
such termini, and at sufficient other points on the right of way lines so that the bounds of the proposed improvement may be discernible to property	Said County Engineer shall also, at the time of making such survey, set	stakes at the termini of each right of way line and at all angles between
owners and other interested persons; and be it further	such termini, and at sufficient other points on the right of way lines so that a	the bounds of the proposed improvement may be discernible to property
	switers and other interested persons; and be it further	

329

improvement, and the width to which said improvement shall be opened, which shall not be less than thirty feet; said report shall be acompanied by said plat and detailed and accurate descriptions, and filed with the County Commissioners, and this cause is continued until said date. A. J. Sargus seconded the Resolution and the roll being called upon its adoption, the vote *Mr*. resulted as follows: Mr. C.A. Linch YES Mr. A. J. Sargus YES Mr. J.F. Giffen YES Adopted the Sth day of May , 1974. Jeanne P. Harris 01 I T I I C

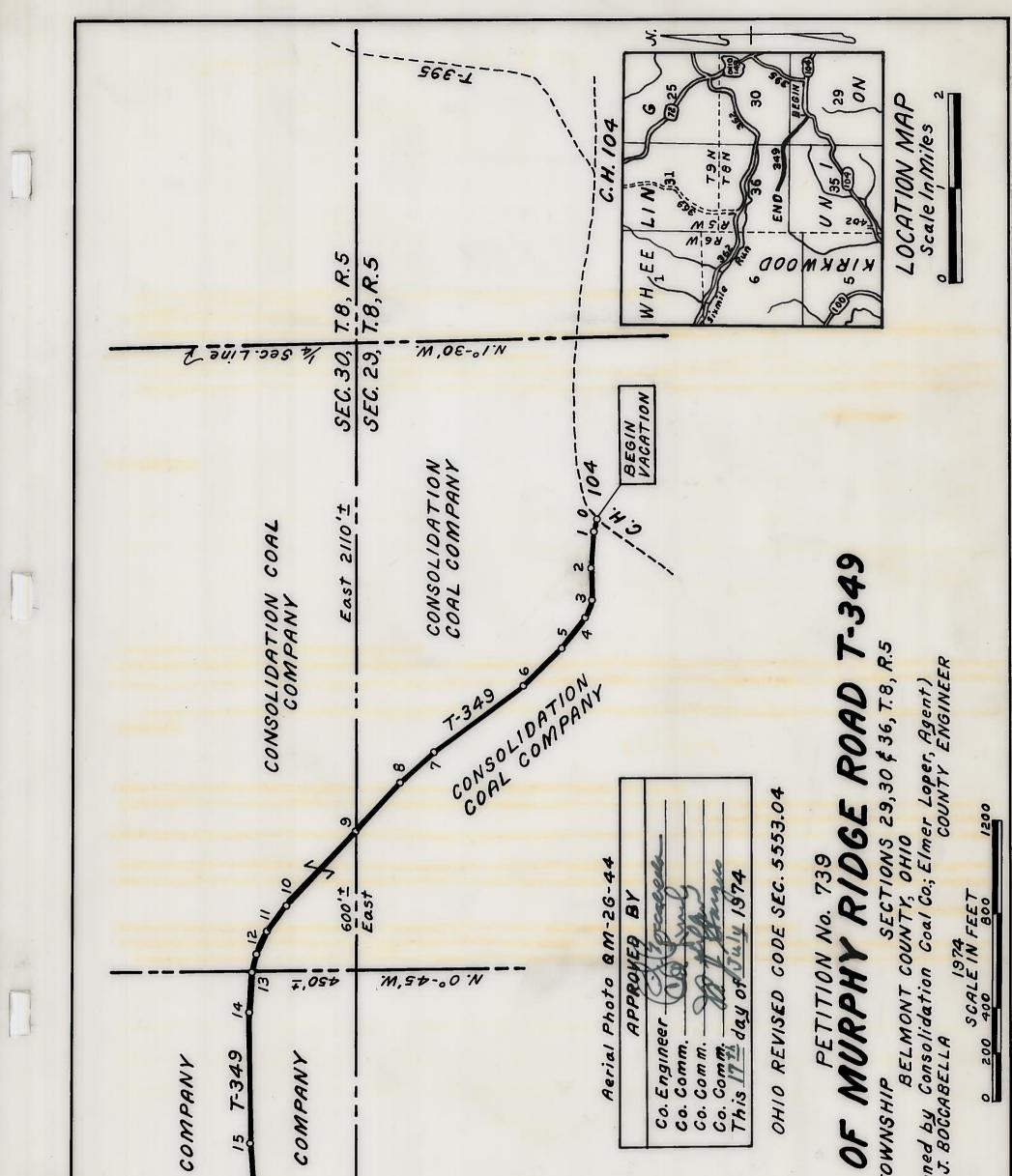
	ENGINEER
	IMP # 739
IN THE MATTER OF THE	County Engineer's Office,
Vacation of T-349 Known as	Belmont County, Ohio.
Murphy's Ridge Road Union Township Public Board	May 15, 1974
	here and
to the Board of County Commissioners of Belmont County, Ohio:	na e th
The undersigned in obedience to your order dated	May 0, 1974, proceeded on the
lay of	rvey and plat of the Public Road proposed to be improved, and
espectfully submits the following report:	
In the opinion of the undersigned the proposed improvement should	be granted.
The which origination and proposed on the opened of	
In the second plat, and an accurate and detailed data iptics of each	
a need way to be taken in the court the proposed improvement be made, together to	ith the name of each gumer, accompany this report and a second
per the cost.	
An accurate and detailed description of the proposed improvement describing the	herein the center line and right of way lines follows:
n i a	
"See attach.	ed plat"

Commissioners Journal Vol. 46 Pg. 512 June 5 1974 Linch-Sargus-Gissen Hearing Continued

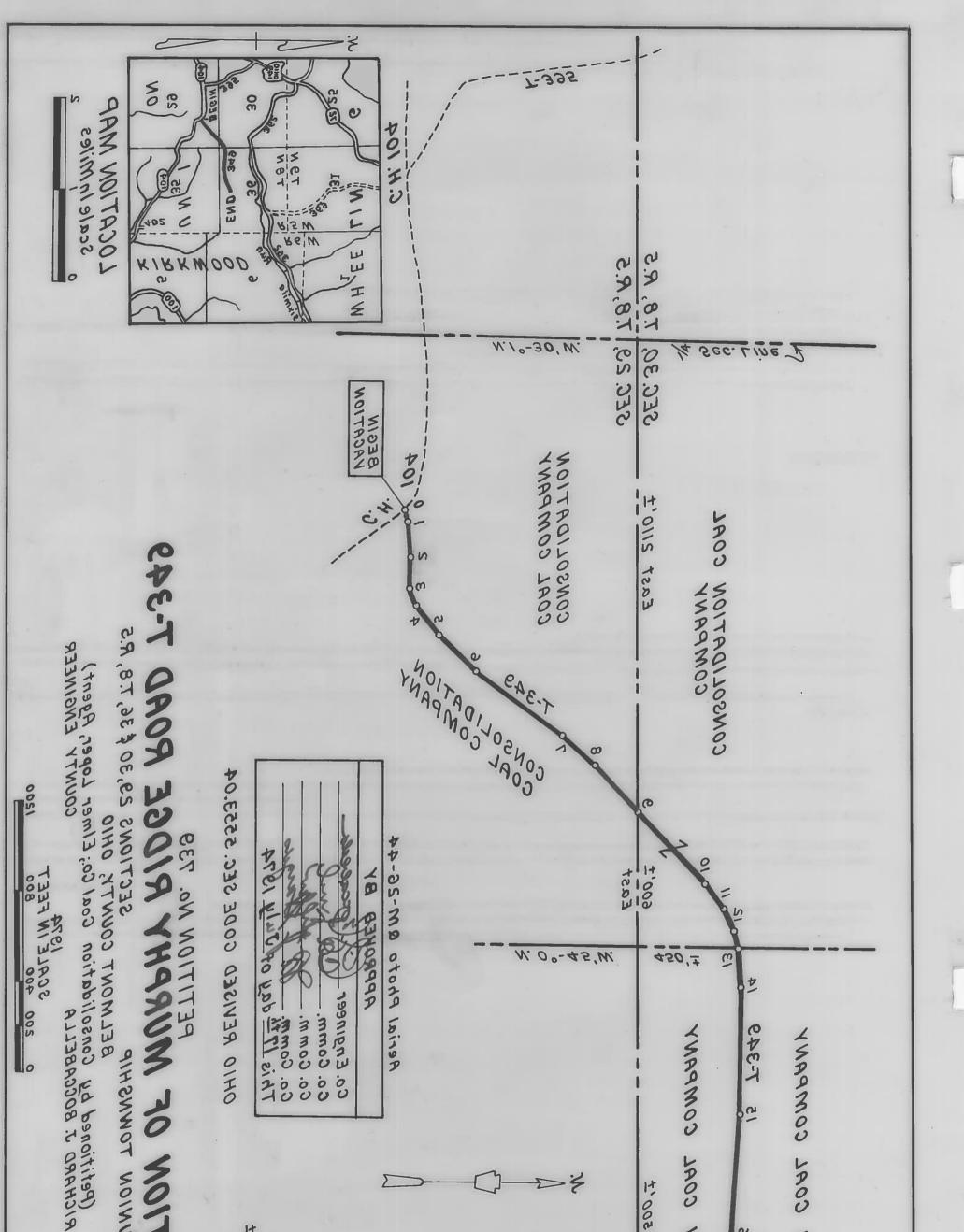
Commissioners Journal Vol. 46 Pg. 540 - June 26, 1974 Hearing Continued to Wed. July 3, 1974 Linch - Siffen - Sargus Ju

Commissioners Journal Vol. 46 Pg. 550 July 3, 1974 Hearing Continued to Wed. July 17, 1974 Linch-Gisten - Sargus

Alogonaron




UNION TOWNSHIP 0 50 (Petitioned RICHARD J. BU CONSOLIDATION COAL COAL VACATION 34 건 2500 CONSOLIDATION 90 + mile East 61 7-349 0.97 18 N. 72°-00 W. N. 72°-00 W. N. 55°-00 W. N. 45°-00 W. N. 45°-00 W. N. 45°-30 W. N. 45°-30 W. N. 55°-30 W. N. 55°-30 W. N. 55°-30 W. N. 86°-00 W. N. 86°-00 W. N. 86°-00 W. N. 65°-30 W. N. 65°-30 W. N. 65°-30 W. N. 63°-00 W. N. 63°-00 W. N. 57°-30 W. 0 5 0 14 00 ND CATION 5115 T. 8, R.5 202 7.8, R. 5 416



AIHENMOT NOINN 20 00 50 NOLTROPU LPOU LPOU О 1.005S 17 NOITROILOENOD NOITROILOENOD 89 slim re.0 East 5 -949 8 W. E2 - 30 W. W. E2 - 30 W. W. E 2 - 00 W. W. 10 17 0 30 2112 NONTRO NOITACH 2.9 8.5 1.8, 8,5 20 8, 8, 2 5 NTP muio consertan

Wr	m. Lilienthal & Sons, Cambridge, O64392-E	
	RESOLUTION—GRANTING P	ROPOSED IMPROVEMENT
	ORDERING RE	CORD, ETC. #
		IMP. #739
	IN THE MATTER OF THE	Office of County Commissioners,
Va	acation of T-349 Known as	
		Belmont County, Ohio
	Murphy's Ridge Road Union Township Public Road.	
2	The Board of County Commissioners of Belmont County, Ohio, met in.	sessi
		19 at the office of Belmont County Commissioner
with	the following members present:	
		A.,
V Engin impro	WHERSAS, This day this matter came on to be heard on the report, su neer, and said report having been read in open session, the Board proc ovement for the public convenience or welfare and offered either for or	reeded with the hearing of testimony bearing upon the necessity of the sa
V Engin impro sons; e V fore, b	WHERSAS, This day this matter came on to be heard on the report, su neer, and said report having been read in open session, the Board proc ovement for the public convenience or welfare and offered either for or and WHEREAS, Said Board has considered said report and all the testimon be it RESOLVED. That said Board of County Commissioners do find said imp	provement will serve the public convenience and welfare and heit f.
Engin impro sons; c fore, b	WHERSAS, This day this matter came on to be heard on the report, su neer, and said report having been read in open session, the Board proc ovement for the public convenience or welfare and offered either for or and WHEREAS, Said Board has considered said report and all the testimon be it RESOLVED, That said Board of County Commissioners do find said impor- tion of the proceed with which imports in the second determined to proceed with which imports in the proceed with which imports in the second with which impor- ted the second of the proceed with which imports in the proceed with the proceed with which imports in the second with	arvey, plat and detailed and accurate descriptions as filed by the Coun- seeded with the hearing of testimony bearing upon the necessity of the sa- against going forward with the proposed impovement by interested per by offered, and all the facts and conditions pertaining to said matter; the rovement will serve the public convenience and welfare; and be it further by the opinion of this Bach of Court Convenience that the interest burg the opinion of this Bach of Court Court is the second second to the second
Engin impro sons; c fore, b	WHERSAS, This day this matter came on to be heard on the report, su neer, and said report having been read in open session, the Board proc povement for the public convenience or welfare and offered either for or and WHEREAS, Said Board has considered said report and all the testimon be it RESOLVED, That said Board of County Commissioners do find said impo- ted to proceed with said improvement only use RESOLVED and determined to proceed with said improvement only use	arvey, plat and detailed and accurate descriptions as filed by the Coun- beeded with the hearing of testimony bearing upon the necessity of the sa against going forward with the proposed impovement by interested per by offered, and all the facts and conditions pertaining to said matter; the rovement will serve the public convenience and welfare; and be it further the opinion of this Board of Capital Sources that the interest datages account the of the begin is the per-
Engin impro sons; e fore, b fore, b fore, b fore, b fore, b fore, b fore, b fore, b fore, b	WHERSAS, This day this matter came on to be heard on the report, su neer, and said report having been read in open session, the Board proc overnent for the public convenience or welfare and offered either for or and WHEREAS, Said Board has considered said report and all the testimon be it RESOLVED, That said Board of County Commissioners do find said imple- tion of the public to proceed with said improvement only up is Board may deem reasonable and just be paid by the landowners own	arvey, plat and detailed and accurate descriptions as filed by the Coun- seeded with the hearing of testimony bearing upon the necessity of the sa- against going forward with the proposed impovement by interested per by offered, and all the facts and conditions pertaining to said matter; the rovement will serve the public convenience and welfare; and be it further the opinion of this Back of County Countiescones that the impo- danting count the set of the period of the per- danting count the set of the period of the per- many of the condition that the compensation and damages
Engin impro sons; e fore, b fore, b fore, b fore, b fore, b fore, b fore, b fore, b fore, b	WHERSAS, This day this matter came on to be heard on the report, su neer, and said report having been read in open session, the Board proc povement for the public convenience or welfare and offered either for or and WHEREAS, Said Board has considered said report and all the testimon be it RESOLVED, That said Board of County Commissioners do find said impo- ted to proceed with said improvement only use RESOLVED and determined to proceed with said improvement only use	arvey, plat and detailed and accurate descriptions as filed by the Coun- seeded with the hearing of testimony bearing upon the necessity of the sa- against going forward with the proposed impovement by interested per by offered, and all the facts and conditions pertaining to said matter; the rovement will serve the public convenience and welfare; and be it further the opinion of this Back of County Countiescones that the impo- danting count the set of the period of the per- danting count the set of the period of the per- many of the condition that the compensation and damages
Engin impro sons; a fore, b fore, b fore, b R as this	WHERSAS, This day this matter came on to be heard on the report, su neer, and said report having been read in open session, the Board proc powement for the public convenience or welfare and offered either for or and WHEREAS, Said Board has considered said report and all the testimon be it RESOLVED, That said Board of County Commissioners do find said imp and determined to proceed with said improvement only up RESOLVED and determined to proceed with said improvement only up is Board may deem reasonable and just be paid by the landowners own.	arvey, plat and detailed and accurate descriptions as filed by the Coun- beeded with the hearing of testimony bearing upon the necessity of the sa against going forward with the proposed impovement by interested per by offered, and all the facts and conditions pertaining to said matter; the rovement will serve the public convenience and welfare; and be it further the opinion of this Back of County County Sources that the improve damages and the facts of the best of the perturbation of the improvement ing lands within the vicinity who will be benefited by the improvement ing ands within the vicinity who will be benefited by the improvement
Engin impro sons; e V fore, b fore, b R as this fore t is he	WHERSAS, This day this matter came on to be heard on the report, sur- neer, and said report having been read in open session, the Board proc overnent for the public convenience or welfare and offered either for or and WHEREAS, Said Board has considered said report and all the testimon be it RESOLVED, That said Board of County Commissioners do find said imple- tion of and determined to proceed with said improvement only upon s Board may deem reasonable and just be paid by the landowners own, as a source of the public of the paid by the landowners own, and the said may deem reasonable and just be paid by the landowners own, and the said proposed improvement be abandoned. It is fully a state of that said proposed improvement be abandoned. It is fully	arvey, plat and detailed and accurate descriptions as filed by the Count reeded with the hearing of testimony bearing upon the necessity of the sa against going forward with the proposed impovement by interested per by offered, and all the facts and conditions pertaining to said matter; then rovement will serve the public convenience and welfare; and be it further by the opinion of this Back of County Sourceivisioners the there is the same of the public convenience and welfare; and be it further build ges and the facts of the period of the period of the second build ges and the compensation and damages and the improvement ing lands within the vicinity who will be benefited by the improvement with four of the provent of the period of the period of the period of the same of the condition that the compensation and damages and the period ing lands within the vicinity who will be benefited by the improvement is the four of the period of the period ing lands within the vicinity who will be benefited by the improvement is four of the period of
Engin impro sons; e V fore, b fore, b fore, b R as this fore, b fore,	WHERSAS, This day this matter came on to be heard on the report, sur- neer, and said report having been read in open session, the Board proc overnent for the public convenience or welfare and offered either for or and WHEREAS, Said Board has considered said report and all the testimon be it RESOLVED, That said Board of County Commissioners do find said imple- tion of the public to proceed with said improvement only upon s Board may deem reasonable and just be paid by the landowners own is soard may deem reasonable and just be paid by the landowners own is soard may deem reasonable and just be paid by the landowners own is soard may deem reasonable and just be paid by the landowners own is soard may deem reasonable and just be paid by the landowners own is soard may deem reasonable and just be paid by the landowners own is soard may deem reasonable and just be paid by the landowners own is soard may deem reasonable and just be paid by the landowners own is soard may deem reasonable and just be paid by the landowners own is soard may deem reasonable and just be paid by the landowners own is soard may deem reasonable and just be paid by the landowners own is soard may deem reasonable and just be paid by the landowners own is soard may deem feasing for the the source of more ment be abandoned. It is fu	arvey, plat and detailed and accurate descriptions as filed by the Countereded with the hearing of testimony bearing upon the necessity of the sate against going forward with the proposed impovement by interested per by offered, and all the facts and conditions pertaining to said matter; the provement will serve the public convenience and welfare; and be it further by the opinion of this Back of County Source is sources the day interest of the set of the perturbative thereto a submatter of the vicinity who will be benefited by the improvement is a submatter. On faile of the benefited by the improvement of the vicinity who will be benefited by the improvement is a submatter of the perturbative of the perturbative of the vicinity who will be benefited by the improvement is a submatter of the vicinity who will be benefited by the improvement is a submatter of the vicinity who will be benefited by the improvement is a submatter of the vicinity who will be benefited by the improvement is a submatter of the vicinity who will be benefited by the improvement is a submatter of the vicinity who will be benefited by the improvement is a submatter of the vicinity who will be benefited by the improvement is a submatter of the vicinity who will be benefited by the improvement is a submatter of the vicinity who will be benefited by the improvement is a submatter of the vicinity who will be benefited by the improvement is a submatter of the vicinity who will be benefited by the improvement is a submatter of the vicinity who will be benefited by the improvement is a submatter of the vicinity who will be benefited by the improvement is a submatter of the vicinity who will be benefited by the improvement is a submatter of the vicinity who will be benefited by the improvement is a submatter of the vicinity who will be benefited by the improvement is a submatter of the vicinity who will be benefited by the improvement is a submatter of the vicinity who will be benefited by the improvement is a submatter of the vicinity who will be
Engin impro sons; a V fore, b fore, b R as this it is have t is have R R	WHERSAS, This day this matter came on to be heard on the report, sumer, and said report having been read in open session, the Board procession of the public convenience or welfare and offered either for or and WHEREAS, Said Board has considered said report and all the testimon be it RESOLVED, That said Board of County Commissioners do find said imposed in the public sector of payment of by the landowners own is Board may deem reasonable and just be paid by the landowners own is solved by the landowners own is board may deem reasonable and just be paid by the landowners own is board may deem reasonable and just be paid by the landowners own is board may deem reasonable and just be paid by the landowners own is board when each offered by the landowners own is board when each offered by the landowners own is board may deem reasonable and just be paid by the landowners own is board when each offered by the landowners own is board when each offered by the landowners own is board when each offered by the landowners own is board may deem reasonable and just be paid by the landowners own is board when each offered by the landowners own is board when each offered by the landowners own is board when each offered by the landowners own is board may deem reasonable and just be paid by the landowners own is board when each offered by the landowners own is board when each offered by the landowners own is board may deem reasonable and just be paid by the landowners own is board may deem reasonable and just be paid by the landowners own is board may deem reasonable and just be paid by the landowner by the landowner own is board may deem reasonable and just be paid by the landowner by the landow	arvey, plat and detailed and accurate descriptions as filed by the Count meeded with the hearing of testimony bearing upon the necessity of the sa- against going forward with the proposed impovement by interested per- try offered, and all the facts and conditions pertaining to said matter; the rovement will serve the public convenience and welfare; and be it further is the opinion of this Back of County County County interested the improv- ment will serve the public convenience and welfare; and be it further is the opinion of this Back of County County County interest the the improv- ment will serve the public convenience and damages on the condition that the compensation and damages County Heart is the ing lands within the vicinity who will be benefited by the improvement is the fact of the back of the back of the back of the the provement of that the compensation and damages County County of the improvement is the fact of the back of the back of the back of the the provement of the the vicinity who will be benefited by the improvement is the fact of the back of the back of the the the provement of the there is the fact of the the there is the provement of the there is the the there is the there is the provement of the there is the there is the there is the provement of the there is the there is the there is the there is the provement of the there is the there is the there is the provement of the there is t
Engin impro sons; a V fore, b fore, b R as this it is ha R County	WHERSAS, This day this matter came on to be heard on the report, sume neer, and said report having been read in open session, the Board proce- owement for the public convenience or welfare and offered either for or and WHEREAS, Said Board has considered said report and all the testimon be it RESOLVED, That said Board of County Commissioners do find said imply the public convenience of welfare and improvement only up and the testimon of the proceed with said improvement only up a Board may deem reasonable and just be paid by the landowners own is Board may deem reasonable and just be paid by the landowners own a standard that said propos d improvement be abandoned. It is fur the provide that said propos d improvement be abandoned. It is fur the provide that said improvement as set forth and defined in said report of ESOLVED, That said improvement as set forth and defined in said report of ESOLVED, That said improvement as set forth and defined in said report of ESOLVED, That said improvement as set forth and defined in said report of ESOLVED, That said improvement as set forth and defined in said report of ESOLVED, That said improvement as set forth and defined in said report of ESOLVED, That said improvement as set forth and defined in said report of ESOLVED, That said improvement as set forth and defined in said report of ESOLVED, That said improvement as set forth and defined in said report of ESOLVED, That said improvement as set forth and defined in said report of ESOLVED, That said improvement as set forth and defined in said report of ESOLVED, That said improvement as set forth and defined in said report of ESOLVED, That said improvement as set forth and defined in said report of ESOLVED, That said improvement as set forth and defined in said report of ESOLVED, That said improvement as set forth and defined in said report of ESOLVED, That said improvement as set forth and defined in said report of ESOLVED, The said improvement as set forth and defined in said report of ESOLVED and the same is hereby grant	arvey, plat and detailed and accurate descriptions as filed by the Count meeded with the hearing of testimony bearing upon the necessity of the sa- against going forward with the proposed impovement by interested pe- by offered, and all the facts and conditions pertaining to said matter; then rovement will serve the public convenience and welfare; and be it further is the opinion of this Back of County County Source that the improve- ment will serve the public convenience and welfare; and be it further is the opinion of this Back of County County Source that the improve- ment will serve the public convenience and damages and the thereto and any offered that the compensation and damages are the server ing lands within the vicinity who will be benefited by the improvement is the fact of the back of the back of the back of the test of the condition that the compensation and damages are the server ing lands within the vicinity who will be benefited by the improvement is the fact of the fact of the back of the test of the test of the test of the fact of the fact of the fact of the test
Engin impro sons; a V fore, b fore, b R as this it is ha R County	WHERSAS, This day this matter came on to be heard on the report, sumer, and said report having been read in open session, the Board procession of the public convenience or welfare and offered either for or and WHEREAS, Said Board has considered said report and all the testimon be it RESOLVED, That said Board of County Commissioners do find said imposed in the public sector of payment of by the landowners own is Board may deem reasonable and just be paid by the landowners own is solved by the landowners own is board may deem reasonable and just be paid by the landowners own is board may deem reasonable and just be paid by the landowners own is board may deem reasonable and just be paid by the landowners own is board when each offered by the landowners own is board when each offered by the landowners own is board may deem reasonable and just be paid by the landowners own is board when each offered by the landowners own is board when each offered by the landowners own is board when each offered by the landowners own is board may deem reasonable and just be paid by the landowners own is board when each offered by the landowners own is board when each offered by the landowners own is board when each offered by the landowners own is board may deem reasonable and just be paid by the landowners own is board when each offered by the landowners own is board when each offered by the landowners own is board may deem reasonable and just be paid by the landowners own is board may deem reasonable and just be paid by the landowners own is board may deem reasonable and just be paid by the landowner by the landowner own is board may deem reasonable and just be paid by the landowner by the landow	arvey, plat and detailed and accurate descriptions as filed by the Coun- teeded with the hearing of testimony bearing upon the necessity of the sa- against going forward with the proposed impovement by interested pe- by offered, and all the facts and conditions pertaining to said matter; the rovement will serve the public convenience and welfare; and be it further is the opinion of this Back of Council for the per- sent of the serve the public convenience and welfare; and be it further is the opinion of this Back of Council for the per- sent of the serve the public convenience and damages and the thereto a and the condition that the compensation and damages are be the server ing lands within the vicinity who will be benefited by the improvement is the fact of the back of the back of the benefited by the improvement is the fact of the back of the back of the back of the the area of the serve of the server of the server of the the server on the condition that the compensation and damages are be the server of the server of the server of the server of the server of the server of the server of the server of the server of the server of the server of the server of the server area of the server of the server of the server of the server area of the server of the se
Engin impro sons; a V fore, b fore, b R as this it is ha R County	WHERSAS, This day this matter came on to be heard on the report, sume neer, and said report having been read in open session, the Board proce- owement for the public convenience or welfare and offered either for or and WHEREAS, Said Board has considered said report and all the testimon be it RESOLVED, That said Board of County Commissioners do find said imply the public convenience of welfare and improvement only up and the testimon of the proceed with said improvement only up a Board may deem reasonable and just be paid by the landowners own is Board may deem reasonable and just be paid by the landowners own a standard that said propos d improvement be abandoned. It is fur the provide that said propos d improvement be abandoned. It is fur the provide that said improvement as set forth and defined in said report of ESOLVED, That said improvement as set forth and defined in said report of ESOLVED, That said improvement as set forth and defined in said report of ESOLVED, That said improvement as set forth and defined in said report of ESOLVED, That said improvement as set forth and defined in said report of ESOLVED, That said improvement as set forth and defined in said report of ESOLVED, That said improvement as set forth and defined in said report of ESOLVED, That said improvement as set forth and defined in said report of ESOLVED, That said improvement as set forth and defined in said report of ESOLVED, That said improvement as set forth and defined in said report of ESOLVED, That said improvement as set forth and defined in said report of ESOLVED, That said improvement as set forth and defined in said report of ESOLVED, That said improvement as set forth and defined in said report of ESOLVED, That said improvement as set forth and defined in said report of ESOLVED, That said improvement as set forth and defined in said report of ESOLVED, That said improvement as set forth and defined in said report of ESOLVED, The said improvement as set forth and defined in said report of ESOLVED and the same is hereby grant	arvey, plat and detailed and accurate descriptions as filed by the Coun- teeded with the hearing of testimony bearing upon the necessity of the sa- against going forward with the proposed impovement by interested pe- by offered, and all the facts and conditions pertaining to said matter; the rovement will serve the public convenience and welfare; and be it further is the opinion of this Back of Council for the per- sent of the serve the public convenience and welfare; and be it further is the opinion of this Back of Council for the per- sent of the serve the public convenience and damages and the thereto a and the condition that the compensation and damages are be the server ing lands within the vicinity who will be benefited by the improvement is the fact of the back of the back of the benefited by the improvement is the fact of the back of the back of the back of the the area of the serve of the server of the server of the the server on the condition that the compensation and damages are be the server of the server of the server of the server of the server of the server of the server of the server of the server of the server of the server of the server of the server area of the server of the server of the server of the server area of the server of the se
Engin impro sons; a V fore, b fore, b R as this it is ha R County	WHERSAS, This day this matter came on to be heard on the report, sume neer, and said report having been read in open session, the Board proce- owement for the public convenience or welfare and offered either for or and WHEREAS, Said Board has considered said report and all the testimon be it RESOLVED, That said Board of County Commissioners do find said imply the public convenience of welfare and improvement only up and the testimon of the proceed with said improvement only up a Board may deem reasonable and just be paid by the landowners own is Board may deem reasonable and just be paid by the landowners own a standard that said propos d improvement be abandoned. It is fur the provide that said propos d improvement be abandoned. It is fur the provide that said improvement as set forth and defined in said report of ESOLVED, That said improvement as set forth and defined in said report of ESOLVED, That said improvement as set forth and defined in said report of ESOLVED, That said improvement as set forth and defined in said report of ESOLVED, That said improvement as set forth and defined in said report of ESOLVED, That said improvement as set forth and defined in said report of ESOLVED, That said improvement as set forth and defined in said report of ESOLVED, That said improvement as set forth and defined in said report of ESOLVED, That said improvement as set forth and defined in said report of ESOLVED, That said improvement as set forth and defined in said report of ESOLVED, That said improvement as set forth and defined in said report of ESOLVED, That said improvement as set forth and defined in said report of ESOLVED, That said improvement as set forth and defined in said report of ESOLVED, That said improvement as set forth and defined in said report of ESOLVED, That said improvement as set forth and defined in said report of ESOLVED, That said improvement as set forth and defined in said report of ESOLVED, The said improvement as set forth and defined in said report of ESOLVED and the same is hereby grant	arvey, plat and detailed and accurate descriptions as filed by the Count meeded with the hearing of testimony bearing upon the necessity of the sa- against going forward with the proposed impovement by interested pe- by offered, and all the facts and conditions pertaining to said matter; then rovement will serve the public convenience and welfare; and be it further is the opinion of this Back of County County Source that the improve- ment will serve the public convenience and welfare; and be it further is the opinion of this Back of County County Source that the improve- ment will serve the public convenience and damages and the thereto and any offered that the compensation and damages are the server ing lands within the vicinity who will be benefited by the improvement is the fact of the back of the back of the back of the test of the condition that the compensation and damages are the server ing lands within the vicinity who will be benefited by the improvement is the fact of the fact of the back of the test of the test of the test of the fact of the fact of the fact of the test
Engin impro sons; a V fore, b fore, b R as this it is ha R County	WHERSAS, This day this matter came on to be heard on the report, sume neer, and said report having been read in open session, the Board proce- owement for the public convenience or welfare and offered either for or and WHEREAS, Said Board has considered said report and all the testimon be it RESOLVED, That said Board of County Commissioners do find said imply the public convenience of welfare and improvement only up and the testimon of the proceed with said improvement only up a Board may deem reasonable and just be paid by the landowners own is Board may deem reasonable and just be paid by the landowners own a standard that said propos d improvement be abandoned. It is fur the provide that said propos d improvement be abandoned. It is fur the provide that said improvement as set forth and defined in said report of ESOLVED, That said improvement as set forth and defined in said report of ESOLVED, That said improvement as set forth and defined in said report of ESOLVED, That said improvement as set forth and defined in said report of ESOLVED, That said improvement as set forth and defined in said report of ESOLVED, That said improvement as set forth and defined in said report of ESOLVED, That said improvement as set forth and defined in said report of ESOLVED, That said improvement as set forth and defined in said report of ESOLVED, That said improvement as set forth and defined in said report of ESOLVED, That said improvement as set forth and defined in said report of ESOLVED, That said improvement as set forth and defined in said report of ESOLVED, That said improvement as set forth and defined in said report of ESOLVED, That said improvement as set forth and defined in said report of ESOLVED, That said improvement as set forth and defined in said report of ESOLVED, That said improvement as set forth and defined in said report of ESOLVED, That said improvement as set forth and defined in said report of ESOLVED, The said improvement as set forth and defined in said report of ESOLVED and the same is hereby grant	arvey, plat and detailed and accurate descriptions as filed by the Count meeded with the hearing of testimony bearing upon the necessity of the sa- against going forward with the proposed impovement by interested pe- by offered, and all the facts and conditions pertaining to said matter; then rovement will serve the public convenience and welfare; and be it further is the opinion of this Back of County Countrisions that the improve- ment will serve the public convenience and welfare; and be it further is the opinion of this Back of County Countrisions that the improve- ment will serve the public convenience and damages and the thereis of any offered that the compensation and damages are the server ing lands within the vicinity who will be benefited by the improvement is a factor of that the compensation and damages are the server is a factor of the server of the server of the server is a factor of the server of the server of the server is a factor of the server of the server of the server is a factor of the server of the server of the server ing lands within the vicinity who will be benefited by the improvement is a factor of the server of the server of the server is a factor of the server of the server of the server is a factor of the server of the server of the server is a factor of the server of the server of the server is a factor of the server of the server of the server is a factor of the server of the server of the server is a factor of the server of the server of the server is a factor of the server of the server of the server is a factor of the server of the server of the server is a factor of the server of the server of the server is a factor of the server of the server of the server is a factor of the server of the server of the server of the server is a factor of the server of th
Engin impro sons; a V fore, b fore, b R as this it is ha R County	WHERSAS, This day this matter came on to be heard on the report, sume neer, and said report having been read in open session, the Board proce- owement for the public convenience or welfare and offered either for or and WHEREAS, Said Board has considered said report and all the testimon be it RESOLVED, That said Board of County Commissioners do find said imply the public convenience of welfare and improvement only up and the testimon of the proceed with said improvement only up a Board may deem reasonable and just be paid by the landowners own is Board may deem reasonable and just be paid by the landowners own a standard that said propos d improvement be abandoned. It is fur the provide that said propos d improvement be abandoned. It is fur the provide that said improvement as set forth and defined in said report of ESOLVED, That said improvement as set forth and defined in said report of ESOLVED, That said improvement as set forth and defined in said report of ESOLVED, That said improvement as set forth and defined in said report of ESOLVED, That said improvement as set forth and defined in said report of ESOLVED, That said improvement as set forth and defined in said report of ESOLVED, That said improvement as set forth and defined in said report of ESOLVED, That said improvement as set forth and defined in said report of ESOLVED, That said improvement as set forth and defined in said report of ESOLVED, That said improvement as set forth and defined in said report of ESOLVED, That said improvement as set forth and defined in said report of ESOLVED, That said improvement as set forth and defined in said report of ESOLVED, That said improvement as set forth and defined in said report of ESOLVED, That said improvement as set forth and defined in said report of ESOLVED, That said improvement as set forth and defined in said report of ESOLVED, That said improvement as set forth and defined in said report of ESOLVED, The said improvement as set forth and defined in said report of ESOLVED and the same is hereby grant	arvey, plat and detailed and accurate descriptions as filed by the Count meeded with the hearing of testimony bearing upon the necessity of the same against going forward with the proposed impovement by interested per- try offered, and all the facts and conditions pertaining to said matter; then rovement will serve the public convenience and welfare; and be it further against going forward by the same of the perturbation of the improvement in the opinion of this Back of the perturbation of the improvement on the condition that the compensation and damages Constituted thereto on and swithin the vicinity who will be benefited by the improvement in the ordered that the compensation and damages Constituted thereto on and the provement of the same of the perturbation of the improvement is a statement of the same of the same of the perturbation of the improvement is a statement of the same of the perturbation of the improvement is a statement of the same of the statement of the s



332	
-----	--

Wm. Lilienthal & Sons, Cambridge, C.—64392-1	
RESOLUTION	COMPANY AND A DAMAGES
<u> </u>	NP. #739
IN THE MATTER OF THE	Office of County Commissioners,
Vacation of T-349, Known as Murph	
Ridge Road, Union Township. Public Road.	
• Public Roaa.	
The Part County Commissioners of Polymont County, Ohio a	met in Regular session
	1974, at the office of Belmont County Commissioners
Ů	
with the following members present:	Linch
	Sargus
	Giffen
Mr. Sargus	moved the adoption of the following Resolution:
	damages to landowners through & upon whose tantis said improvement is located,
	place of this having has been given to all such eathers as provided by last and en
	iter and harmen filed herein, and considered all chains of minors and there under
le le competencia de la compe	
tegar anonomines, and grant and all at commentation and dom	nges, in any unit as held to be just and equitable to the following landowner, to
	ave elapsed since our order vacating
T-349, Known as Murphy's Ridge	Road in Union Township, and it appears
that no appeals have been subm	Road in Union Township, and it appears nitted from our order in the matter of
Said Vacation;	
THEREFORE BE IT RESOLVED, TH	the Clerk of this Board be and she the Belmont County Engineer a copy of the plat of said vacation.
is bereby ordered to Sorward to	the Belmont County Engineer a copy of
this journal entry and a copy of t	he plat of said Vacation.
and be it further	
	get is poid to the survers, as herein ordered, or the amount thereof a allo ed by
Stie Bourd is depended with the Products Courts upon an append being	perfected, for the use of the appellants, soid improvement described as follows:
T do hereby certify the	foregoing to be a true and correct copy

of Journal Entry of August 5, 1974, as recorded in Vol. 46, Page 584 of the County Formation 1 T

the County Commissioners' Journal, be and the same is hereby estimated. Va cated Linch seconded the Resolution and the roll being called upon its adoption, the vote Mr. resulted as follows: YES Mr. Linch YES Mr. Sargus YES Mr. Giffen Adopted the 5-th day of August , 1974 Jeanne P. Harris



Office of the COMMISSIONERS CHARLES A. LINCH President A. J. SARGUS JAMES F. GIFFEN

Ms. JEANNE P. HARRIS Clerk

St. Clairsville, Ohio August 5, 1974

In the Matter of the Vacation of T-349, known as Murphy's Ridge Road, Union Township.

IMP. #739

"Order to County Engineer"

Mr. Sargus moved the adoption of the following resolution:

WHEREAS, Ten days or more have elapsed since our order vacating T-349, known as Murphy's Ridge Road in Union Township, and it appears that no appeals have been submitted from our order in the matter of said vacation;

THEREFORE BE IT RESOLVED, That the Clerk of this Board be and she is hereby ordered to forward to the Belmont County Engineer a copy of this journal entry and a copy of the plat of said vacation.

Mr. Linch seconded the motion and upon roll call the vote was as follows:

Mr.	Linch	YES
Mr.	Sargus	YES
Mr.	Giffen	YES

I do hereby certify the foregoing to be a true and correct copy of Journal Entry of August 5, 1974, as recorded in Vol. 46, Page 584 of the County Commissioners' Journal.

feanne P. Harris, Clerk

	<pre>control to the second of the second field of the interview of the control to the second of the second field of the interview of the interview control the second of the interview of the second of the interview of the control to the second of the interview of the second of the interview of the control to the second of the interview of the second of the interview of the control to the second of the interview of the second of the interview of the control to the second of the second of the second of the interview of the control to the second of the control to the second of the control to the second of the control to the second of the seco</pre>	
at and	<pre>nv lateraty_nummer = 1 () a lineratylight () [n = 1 firste minit constants n/ mg "Guter all Subary () () - 1 (1 first fill) () = 2 (200%) = 2 (200\%)</pre>	
5	And Survey of Contract of Annual and	
-		