

| To the Heer Ptg. Co., Cols., O. Form 2502 respectively and EURAL INFADING  |              | PUBLIC ROAD PETITION#7/7  |          |  |  |
|--|--------------|---|----------|--|--|
| To the       New Yes Co. Odd. 0.       New EVE         Image: A set of the set                                     |              |   |          |  |  |
| Image Procession       Image Procession <td< th=""><th>, 19</th><th></th><th>100 - A1</th></td<>  | , 19         |   | 100 - A1 |  |  |
| repres   |              | - 5-36-1. Heer Ptg. Co., Cols., O. Form 2395                    |          |  |  |
| Image: Strike of VIEW AND FINAL HEARING       Image: Strike of VIEW AND FINAL HEARING         applic       Image: Strike of VIEW AND FINAL HEARING         applic       Image: Strike of VIEW AND FINAL HEARING         applic       Image: Strike of the Board of County Commissioners,         Belmont       County, Okio, met in         Belmont       County, Okio, met in         Regular       Image: Strike of the John of the office of         Board of Commissioners       with the following members present:         Sargus       Giffen         Linch       Linch         Mr.       Giffen         Linch       Mr.         WHERE.AS, This Board of County Commissioners is of the opinion that it will be         for the public convenience or welfare to *       Nacate         * part of       a Public Road on the line hereinafter described, known         as the       Old Wegee       Road; the same 'not being a road on the State         Highway System.       The following is the general route and termini of said Road:         Reginning at *       a point in the right-of-way line of the present Megee Road;         thence in a easterly route through the lands of Steve Krupa for a distance of         approximately 0.25 miles.       Said vacation being located in Section 2, Toemship 5,         Range 3 Meed Tempship <td>respectfully</td> <td>RESOLUTION</td> <td></td>   | respectfully | RESOLUTION  |          |  |  |
| The Decentry County Commissioners,  The Decard of County Commissioners of  |              | FUBLIC ROAD WITHOUT FEITION                                     |          |  |  |
| uch       Image: Second s | , and make   | Gen'l Code, Sccs. 6562,-3,                                      |          |  |  |
| Image: Second y, County Commissioners of   |              | Office of the Board of County Commissioners.                    |          |  |  |
| B       Regular  |              |   | uch      |  |  |
| Regular  |              | The Board of County Commissioners ofBelmontCounty, Ohio, met in |          |  |  |
| Board of Commissioners       with the following members present:         Sargus       Giffen         Linch   |              |   | -        |  |  |
| Sargus<br>Giffen<br>Linch<br>MrGiffen  |              |   |          |  |  |
| Giffen<br>Linch<br>MrGiffen moved the adoption of the following Resolution:<br>WHEREAS, This Board of County Commissioners is of the opinion that it will be<br>for the public convenience or welfare to <sup>2</sup> Vacate<br><sup>a</sup> part of a Public Road on the line hereinafter described, known<br>as theOld Wegee Road; the same 'not being a road on the State<br>Highway System.<br>The following is the general route and termini of said Road:<br>Beginning at <sup>a</sup> a point in the right-of-way line of the present. Wegee Road;<br>thence in a easterly route through the lands of Steve Krupa for a distance of<br>approximately 0.25 miles. Said vacation being located in Section 2, Township 5,  |              |   |          |  |  |
| Linch<br>MrGiffenmoved the adoption of the following Resolution:<br>WHEREAS, This Board of County Commissioners is of the opinion that it will be<br>for the public convenience or welfare to <sup>2</sup> Vacate<br><sup>9</sup> part ofa Public Road on the line hereinafter described, known<br>as theOld WegeeRoad; the same *not being a road on the State<br>Highway System.<br>The following is the general route and termini of said Road:<br>Reginning at <sup>9</sup> a point in the right-of-way line of the present Wegee Road;<br>thence in a easterly route through the lands of Steve Krupa for a distance of<br>approximately 0.25 miles. Said vacation being located in Section 2, Township 5,<br>Range 3 Meed Township   |              |   |          |  |  |
| MrGiffen moved the adoption of the following Resolution:<br>WHEREAS, This Board of County Commissioners is of the opinion that it will be<br>for the public convenience or welfare to <sup>2</sup> Vacate<br>* part of a Public Road on the line hereinafter described, known<br>as the Old Wegee Road; the same 'not being a road on the State<br>Highway System.<br>The following is the general route and termini of said Road:<br>Beginning at <sup>s</sup> a point in the right-of-way line of the present Wegee Road;<br>thence in a easterly route through the lands of Steve Krupa for a distance of<br>approximately 0.25 miles. Said vacation being located in Section 2, Township 5,<br>Rance 3 Meed Township   |              |   |          |  |  |
| WHEREAS, This Board of County Commissioners is of the opinion that it will be<br>for the public convenience or welfare to <sup>2</sup> Vacate<br><sup>9</sup> .part of   |              |   |          |  |  |
| for the public convenience or welfare to <sup>2</sup>  |              |   |          |  |  |
| <ul> <li>part of a Public Road on the line hereinafter described, known as theOld Wegee Road; the same 'not being a road on the State Highway System.</li> <li>The following is the general route and termini of said Road: Beginning at ' a point in the right-of-way line of the present Wegee Road;</li></ul>   |              |   |          |  |  |
| as theOld Wegee Road; the same *not being a road on the State<br>Highway System.<br>The following is the general route and termini of said Road:<br>Beginning at * a point in the right-of-way line of the present Wegee Road;<br>thence in a easterly route through the lands of Steve Krupa for a distance of<br>approximately 0.25 miles. Said vacation being located in Section 2, Township 5,<br>Range 3 Mead Township  |              |   |          |  |  |
| Highway System.<br>The following is the general route and termini of said Road:<br>Beginning at <sup>s</sup> a point in the right-of-way line of the present Wegee Road;<br>thence in a easterly route through the lands of Steve Krupa for a distance of<br>approximately 0.25 miles. Said vacation being located in Section 2, Township 5,<br>Range 3 Mead Township  |              |   |          |  |  |
| The following is the general route and termini of said Road:<br>Beginning at <sup>a</sup> a point in the right-of-way line of the present Wegee Road;<br>thence in a easterly route through the lands of Steve Krupa for a distance of<br>approximately 0.25 miles. Said vacation being located in Section 2, Township 5,<br>Range 3 Mead Township   |              |   |          |  |  |
| Beginning at <sup>s</sup> a point in the right-of-way line of the present Wegee Road;<br>thence in a easterly route through the lands of Steve Krupa for a distance of<br>approximately 0.25 miles. Said vacation being located in Section 2, Township 5,<br>Bange 3 Mead Township   |              |   |          |  |  |
| thence in a easterly route through the lands of Steve Krupa for a distance of approximately 0.25 miles. Said vacation being located in Section 2, Township 5, Range 3 Mead Township  |              |   |          |  |  |
| approximately 0.25 miles. Said vacation being located in Section 2, Township 5,  |              |   |          |  |  |
| Range 3 Mead Township  |              |   |          |  |  |
| Range 3, Mead Township.  |              |   |          |  |  |
|  |              | Range 3, Mead Township.   |          |  |  |
|  |              |   |          |  |  |
|  |              |   |          |  |  |
|  |              |   |          |  |  |
|  |              |   |          |  |  |
|  |              |   |          |  |  |



255-A

| 1            |   |
|--------------|---|
|              |   |
| ·            |   |
| ethioned fo  | RESOLVED, That the 19th day of June , 1972, at 9:00 o'clock   |
|              | o .AM., be fixed as the date when said Board will view the proposed improvement, on   |
|              | which date we will meet at the site   |
| The Boi      | and go over the line of said proposed improvement; and be it further  |
| Ne           | RESOLVED, That the 21st day of June , 1972, at 11:00, clock   |
| ith the foll | A.M., be fixed as the date for a final hearing thereof, which hearing will be at the  |
|              | office of the Board; and be it further  |
|              | RESOLVED, That the Clerk of this Board be and S. he is hereby directed to give  |
|              | notice of the time and place for both such view and hearing by publication once a   |
| XI.          | week for two consecutive weeks in the   |
| Mar          | a newspaper published and having general circulation in the County, which said  |
| WHER         | notice shall also state briefly the character of said proposed improvement.<br>Mr. Linch seconded the Resolution and the roll   |
|              | being called upon its adoption the vote resulted as follows:  |
| nted to thi  | Mr. Sargus Yes  |
|              | Mr. Giffen Yes  |
| RESOL        | Mr. Linch Yes when  |
| -17          | Adopted the 22nd day of May 19 72   |
| e will vieu  | Clerk, Board of County Commissioners of   |
| d go over    | Belmont County, Ohio.   |
| RESOL        | <ol> <li>"locating," "establishing," "altering," "widening," "straightening," "vacating," or "changing the direction of."</li> <li>"locate," "establish," "alter," "widen," "straighten," "vacate," or "change the direction of."</li> <li>Insert "a part of," if so.</li> <li>Strike out the word "not" if the proposed improvement is on the State Highway System, in which case the approval of the Director of</li> </ol> |
| final hear   | Highways shall be had before proceeding further. See Sec. 6850 G. C.<br>5. Here set forth the general route and termini of the Road, or part thereof, to be located, established, or vacated, or the general manner in<br>which such Road is to be altered, widened, straightened, or the direction thereof changed.  |
|              |   |
| RESOL        | aring   |
| publicati    |   |
| newspape     | I srave-  |
| ent.         | Oltio.<br>19.<br>19.  |
|              |   |
| <i>Mr</i>    |   |
| sulted as f  | P. D.   |
|              | D. M.A.T.T.E.<br>Public Resolut<br>Resolut  |
|              |   |
|              | N<br>IN TH.<br>Noted<br>Journal No  |

| Wm. Lilienthal & Sons, Cambridge, O.—64392-A             |               |          |                     |                        |
|--|---------------|----------|---------------------|------------------------|
|  | PUBLIC ROAD P | ETITION  |                     |                        |
|  |               |          |                     | A                      |
| ~  |               | , Ohie   | D,                  | , 19                   |
| To the Henorable Board of County Commissioners of I      |               | $\frown$ | / \                 |                        |
| The undersign petitioners, freeholders of said Count     |               |          |                     | described, respectfull |
| represent that the public convenience and welfare requir |               | \ \ \    | /                   | <i>[</i>               |
| of   |               |          |                     | er described, and mak  |
| application to you to institute and order proper proceed |               |          |                     |                        |
| such road, the same not being a road on the State Highw  | $\frown$      |          | 51                  |                        |
| The following is the general route and termini of said   | road:         |          |                     |                        |
| Beginning at   |               |          |                     |                        |
|  |               |          |                     |                        |
|  |               |          |                     |                        |
| X  |               |          |                     |                        |
|  | $\backslash$  |          |                     |                        |
|  |               |          |                     |                        |
|  |               |          |                     |                        |
|  | $\searrow$    |          | 5                   |                        |
|  |               |          |                     |                        |
|  |               | )/       |                     |                        |
|  |               | /        |                     |                        |
|  |               |          |                     |                        |
|  |               |          |                     |                        |
|  |               |          |                     |                        |
|  |               |          |                     |                        |
|  | //            |          |                     |                        |
|  | //            |          |                     |                        |
|  |               |          |                     |                        |
|  |               |          |                     |                        |
| Dated this   |               |          | , A. D. 19          |                        |
| PENITIONERS' NAMES                                       |               |          | LICT OF COUNTY IN W |                        |



|   | OF VIEW AND OF FINAL HEARING AND<br>PUBLIC ROAD PETITION # 7/?             |
|---|--|
| IN THE MATTER OF THE  | Office of County Commissioners,  |
| Vacating a Part of Old Wegee Road   | Belmont County, Ohio   |
| C. H. 48-A, Mead Tup.<br>Public Bood  |  |
| etitioned for by  |  |
| , , and others  |  |
| The Board of County Commissioners of Belmont County, Ohio, met in           | Regular session  |
|   | 72, at the office of Belmont County Commissioners                          |
| ith the following members present:  |  |
|   | Caralle  |
|   | Sargus   |
|   | Giffen   |
|   | Linch  |
| Gissen  |  |
| Without   | moved the adoption of the following Resolution:                            |
|   | County residing in the vicinity of the proposed improvement has been pre-  |
| nted to this Board of County Commissioners requesting said Board to         | Vacate   |
|   |  |
| a Public Road as d  |  |
| RESOLVED, That the 19th day of June   | (0.5.7-)<br>19.72, at $9:00$ o'clock $A$ M., be fixed as the date when     |
| e will view the proposed improvement, on which date we will meet at $	au$   | he Site county cont Hange  |
| nd go over the line of said proposed improvement; and be it further         |  |
| RESOLVED, That the 21st. day of June  | $(\rho. 5.7.)$<br>, 19.72, at 11:00 o'clock A.M., be fixed as the date for |
| final hearing thereof, which hearing will be at the office of the Board; an | ad be it further   |
| RESOLVED, That the Clerk of this Board be and                               | rected to give notice of the time and place for both such view and hearing |
|   | s-Leader   |

a newspaper published and having general circulation in the County, which said notice shall also state briefly the character of said proposed improvement. Linch seconded the Resolution and the roll being called upon its adoption, the vote *Mr*. ..... resulted as follows: Mr. Sargus Yes Mr. Giffen Yes Mr. Linch Ves Adopted the 22nd day of May ,1972 Joanno D Harris

| RESOLUTION—OF ON VIEW OF A  | PROPOSED IMPROVEMENT #7/7  |
|---|--|
| ORDER TO COUNTY   | ENGINEER   |
|   |  |
|   |  |
|   |  |
| IN THE MATTER OF THE  | <b>Office of County Commissioners</b>  |
| Vacating a Part of Old Wegee Road   | Belmont County, Ohio   |
|   | Bemont County, Onio  |
| Public Road.  |  |
| <u>E</u>  |  |
| 1   |  |
|   | Rolling  |
| The Board of County Commissioners of Belmont County, Ohio, met in   | Negular sessi  |
| on the 19th day of June , 1972, at 1  | Belmont County Commissioners   |
| on the  | he office of   |
| with the following members present:   |  |
|   | A. J. Sargus   |
|   |  |
|   | J. F. Gíffen   |
|   | C. A. Linch  |
|   | C. A. LINCH  |
| Giffen  | ved the adoption of the following Resolution:  |
| N1r   |  |
| WHEREAS, On the 19th day of June  | 19.72, the time heretofore fixed for view of   |
| proposed improvement, we, the Board of County Commissioners having jurisdi  | iction in said matter, went upon the line of said proposed improvem                  |
| and made personal view of the proposed route and termini thereof, and after   | full investigation and due consideration of all the facts and condition              |
| pertaining thereto; therefore, be it  |  |
| RESOLVED, That we do find and consider said improvement of sufficient   | nt public importance to instruct the County Engineer to make an accu                 |
| survey and plat of the same, and furnish an accurate and detailed description of  | of the proposed improvement describing the center line and right of a                |
| lines thereof.  |  |
|   |  |
|   | tion of each tract of land which he believes will be necessary to be to              |
| Said County Engineer shall also furnish an accurate and detailed descrip  |  |
| Said County Engineer shall also furnish an accurate and detailed descrip<br>in the event the proposed improvement be made, together with the name of ea |  |
| in the event the proposed improvement be made, together with the name of ea   | ach owner.   |
|   | ach owner.<br>stakes at the termini of each right of way line and at all angles betu |

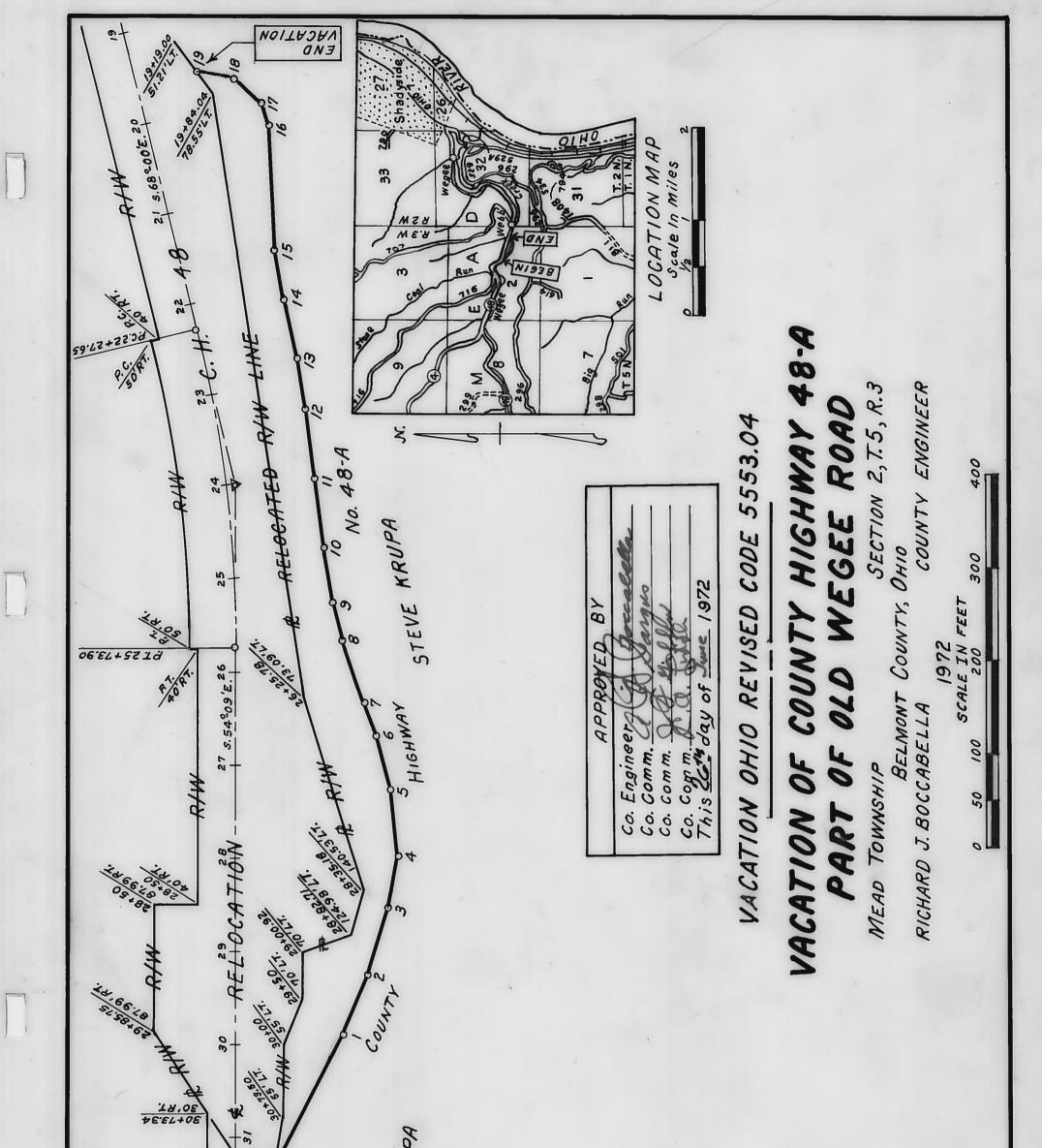
June day of ... improvement, and the width to which said improvement shall be opened, which shall not be less than thirty feet; said report shall be acompanied by said plat and detailed and accurate descriptions, and filed with the County Commissioners, and this cause is continued until said date. Linch seconded the Resolution and the roll being called upon its adoption, the vote *Mr*. ..... resulted as follows: Mr. Sargus Mr. Giffen Mr. Linch Adopted the 19th day of June , 1972 Jeanne P. Harris Clerk Board of County Commissioners.

| Wm. Liliemhal & Sons, Caml   | shuge, 004392-0  |   |   |                                 |      |
|--|--|---|---|---------------------------------|------|
|  |  |   |   |                                 |      |
|  |  | REPORT OF COU   | NTY ENGINEER  |                                 |      |
|  |  | े। क <u></u>  |   |                                 |      |
|  | IN THE MATTER OF T   |   | County Engineer   | r's Office,                     | 1    |
|  |  | 5   | Belmont County,   | Ohio.                           |      |
| The O  | ld Weg   | · · · · · · · · · · · · · · · · · · ·   | Jane  | 20 . 1972                       | 2    |
|  | Public Road.   |   |   | , 20                            |      |
|  | 4  |   |   |                                 |      |
|  | Imp. #717  |   |   |                                 |      |
|  | v<br>nty Commissioners of Be   |   |   |                                 |      |
|  |  | Tu  | ne 19th , 1972, prod  | 19 th                           |      |
|  |  |   |   |                                 |      |
| day of   | Vane   | , 19 72, to make an accure  | te survey and plat of the Public Road   | proposed to be improved, and    | ıd   |
|  |  |   |   |                                 |      |
| respectfully submits the   |  |   |   |                                 |      |
|  | e following report:  |   |   |                                 |      |
|  | e following report:  | osed improvement should   |   |                                 |      |
|  | e following report:<br>the undersigned the propo   |   | be granted.   |                                 |      |
| In the opinion of<br>The width to which  | e following report:<br>the undersigned the propo<br>ch said improvement shou   | ld be opened is   | be granted.<br>feet.  |                                 |      |
| In the opinion of<br>The width to which  | e following report:<br>the undersigned the propo<br>ch said improvement shou   | ld be opened is   | be granted.   | 1 County Engineer, believes wil | in . |
| In the opinion of<br>The width to which<br>An accurate surve   | e following report:<br>the undersigned the propo<br>th said improvement shou<br>ey and plat, and an accu   | ld be opened is   | be granted.<br>feet.  | Den )                           |      |
| In the opinion of<br>The width to which<br>An accurate surve<br>be necessary to be take                    | e following report:<br>the undersigned the propo<br>th said improvement shou<br>ey and plat, and an accu   | ld be opened is   | f each tract of land which the undersigned  | Den )                           |      |
| In the opinion of<br>The width to which<br>An accurate surve<br>be necessary to be take<br>a part hereof.  | e following report:<br>the undersigned the propo<br>th said improvement shou<br>by and plat, and an accur<br>a in the event the propose                                | eld be opened is  | be granted.<br>feet.<br>feet tract of land which the undersigned<br>her with the name of cach owner, accom  | pany this report and are made   |      |
| In the opinion of<br>The width to which<br>An accurate surve<br>be necessary to be take<br>a part hereof.  | e following report:<br>the undersigned the propo<br>th said improvement shou<br>by and plat, and an accur<br>a in the event the propose                                | eld be opened is  | f each tract of land which the undersigned  | pany this report and are made   |      |
| In the opinion of<br>The width to which<br>An accurate surve<br>the necessary to be take<br>a part hereof. | e following report:<br>the undersigned the propo<br>ch said improvement shou<br>ey and plat, and an accur<br>a in the event the propose<br>letailed description of the | eld be opened is<br>rate and detailed description of<br>rate and rate and<br>rate | be granted.<br>feet.<br>feech tract of land which the undersigned<br>her with the name of cach owner, accomp<br>ning therein the center line and right of way | pany this report and are made   |      |
| In the opinion of<br>The width to which<br>An accurate surve<br>the necessary to be take<br>a part hereof. | e following report:<br>the undersigned the propo<br>ch said improvement shou<br>ey and plat, and an accur<br>a in the event the propose<br>letailed description of the | eld be opened is  | be granted.<br>feet.<br>feech tract of land which the undersigned<br>her with the name of cach owner, accomp<br>ning therein the center line and right of way | pany this report and are made   |      |
| In the opinion of<br>The width to which<br>An accurate surve<br>the necessary to be take<br>a part hereof. | e following report:<br>the undersigned the propo<br>ch said improvement shou<br>ey and plat, and an accur<br>a in the event the propose<br>letailed description of the | eld be opened is<br>rate and detailed description of<br>rate and rate and<br>rate | be granted.<br>feet.<br>feech tract of land which the undersigned<br>her with the name of cach owner, accomp<br>ning therein the center line and right of way | pany this report and are made   |      |
| In the opinion of<br>The width to which<br>An accurate surve<br>the necessary to be take<br>a part hereof. | e following report:<br>the undersigned the propo<br>ch said improvement shou<br>ey and plat, and an accur<br>a in the event the propose<br>letailed description of the | eld be opened is<br>rate and detailed description of<br>rate and rate and<br>rate | be granted.<br>feet.<br>feech tract of land which the undersigned<br>her with the name of cach owner, accomp<br>ning therein the center line and right of way | pany this report and are made   |      |
| In the opinion of<br>The width to which<br>An accurate surve<br>the necessary to be take<br>a part hereof. | e following report:<br>the undersigned the propo<br>ch said improvement shou<br>ey and plat, and an accur<br>a in the event the propose<br>letailed description of the | eld be opened is<br>rate and detailed description of<br>rate and rate and<br>rate | be granted.<br>feet.<br>feech tract of land which the undersigned<br>her with the name of cach owner, accomp<br>ning therein the center line and right of way | pany this report and are made   |      |
| In the opinion of<br>The width to which<br>An accurate surve<br>the necessary to be take<br>a part hereof. | e following report:<br>the undersigned the propo<br>ch said improvement shou<br>ey and plat, and an accur<br>a in the event the propose<br>letailed description of the | eld be opened is<br>rate and detailed description of<br>rate and rate and<br>rate | be granted.<br>feet.<br>feech tract of land which the undersigned<br>her with the name of cach owner, accomp<br>ning therein the center line and right of way | pany this report and are made   |      |
| In the opinion of<br>The width to which<br>An accurate surve<br>the necessary to be take<br>a part hereof. | e following report:<br>the undersigned the propo<br>ch said improvement shou<br>ey and plat, and an accur<br>a in the event the propose<br>letailed description of the | eld be opened is<br>rate and detailed description of<br>rate and rate and<br>rate | be granted.<br>feet.<br>feech tract of land which the undersigned<br>her with the name of cach owner, accomp<br>ning therein the center line and right of way | pany this report and are made   |      |
| In the opinion of<br>The width to which<br>An accurate surve<br>the necessary to be take<br>a part hereof. | e following report:<br>the undersigned the propo<br>ch said improvement shou<br>ey and plat, and an accur<br>a in the event the propose<br>letailed description of the | eld be opened is<br>rate and detailed description of<br>rate and rate and<br>rate | be granted.<br>feet.<br>feech tract of land which the undersigned<br>her with the name of cach owner, accomp<br>ning therein the center line and right of way | pany this report and are made   |      |
| In the opinion of<br>The width to which<br>An accurate surve<br>be necessary to be take<br>a part hereof.  | e following report:<br>the undersigned the propo<br>ch said improvement shou<br>ey and plat, and an accur<br>a in the event the propose<br>letailed description of the | eld be opened is<br>rate and detailed description of<br>rate and rate and<br>rate | be granted.<br>feet.<br>feech tract of land which the undersigned<br>her with the name of cach owner, accomp<br>ning therein the center line and right of way | pany this report and are made   |      |
| In the opinion of<br>The width to which<br>An accurate surve<br>be necessary to be take<br>a part hereof.  | e following report:<br>the undersigned the propo<br>ch said improvement shou<br>ey and plat, and an accur<br>a in the event the propose<br>letailed description of the | eld be opened is<br>rate and detailed description of<br>rate and rate and<br>rate | be granted.<br>feet.<br>feech tract of land which the undersigned<br>her with the name of cach owner, accomp<br>ning therein the center line and right of way | pany this report and are made   |      |

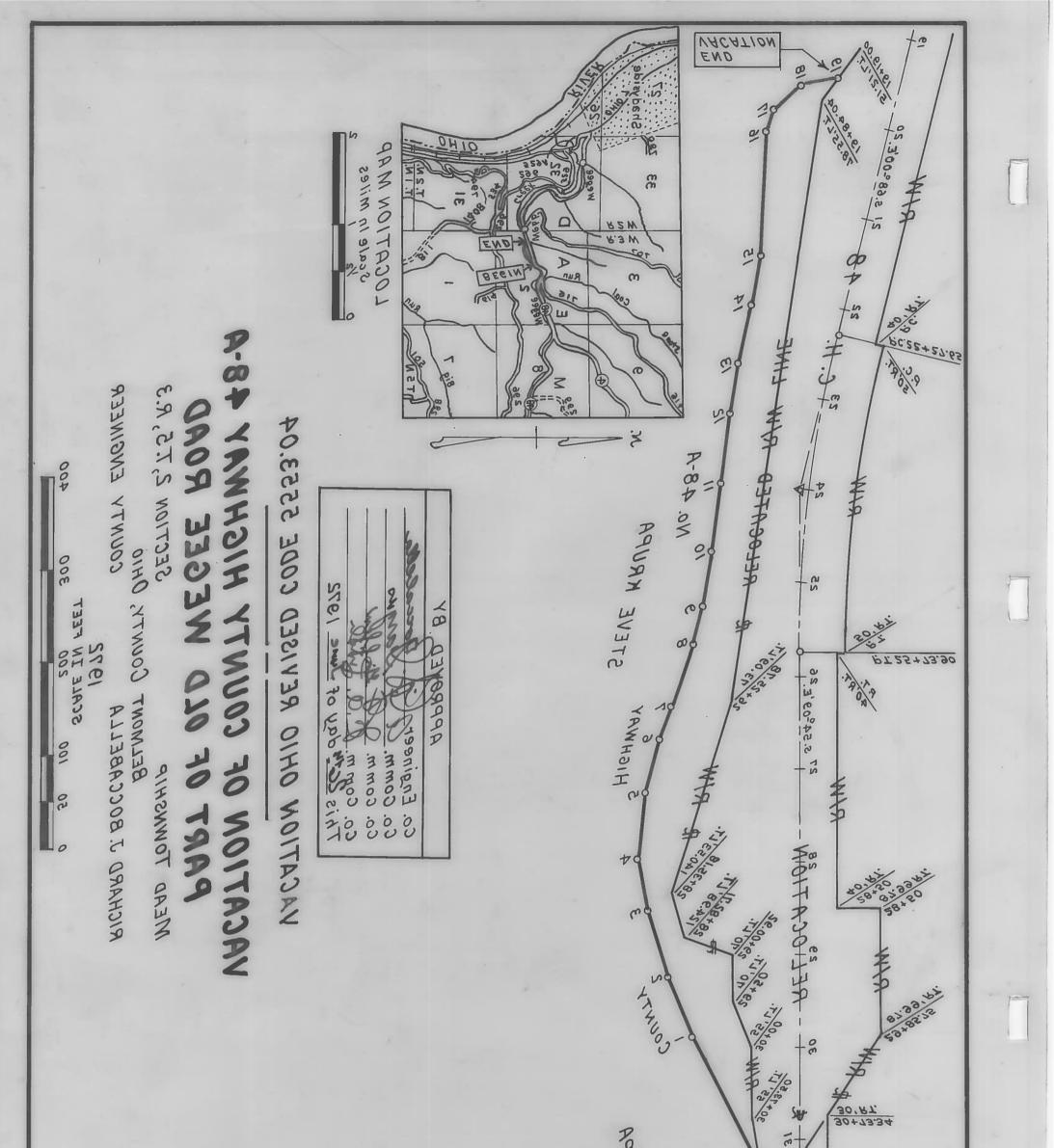
The undersigned recommends the following changes in the proposed improvement which in his judgment should be made in the event the proposed

improvement be granted, to-wit:

· · · · Go



STEVE KRUPA P.C.31+25.97 NUS ALION 400.000 61.35×19.64 NOI D: 254. 31 BEGIN END +1 S er's 0.24 Mile 70.00 75.00 55.00 55.00 75.00 75.00 75.00 75.00 75.00 75.00 75.00 75.00 75.00 75.00 75.00 75.00 40.00 70.00 74.00 58.00 70.00 50.00 38.00 70.00 58.00 98-51×66.3.3 10 P.T. 73+61.00 S. 27°-00'E. S. 33°-30'E. S. 37°-30'E. S. 34°-30'E. S. 69°-30'E. S. 69°-30'E. S. 64°-00'E. S. 64°-00'E. S. 64°-00'E. S. 54°-00'E. S. 54°-00'E. S. 54°-00'E. S. 54°-00'E. S. 54°-00'E. S. 54°-00'E. S. 73°-00'E. Ft. 1266.00 O'W. 1 Cas



AQUAN JUJT2 P.C.31+25.97 ANCATION BEGIN キーの 17105.04 12105.04 35 6135+3024 BECIN END 1+ 100.85 PR.2 0.54 Wile 6.33412:49 10 M. 44 - 30 M. M. 44 - PT. 73+61.00 タの 1500.00 EX 10.1 ·Win

| Nacating a part of Old Wegee<br>Road<br>Public Road.<br>Imp. #717<br>The Board of County Commissioners of Belmont County, Ohio, met in<br>on the 26 <sup>th</sup> day of June, 1972, at the off<br>with the following members present:<br>A. J.  |  |
|--|--|
| Read       Public Road.         Imp.       #717         The Board of County Commissioners of Belmont County, Ohio, met in       Response of the second  | Office of County Commissioners,  |
| Read       Public Road.         Imp.       #717         The Board of County Commissioners of Belmont County, Ohio, met in       Response of the second  | Polmont County Ohio  |
| Public Road.<br><i>Imp.</i> #717<br>The Board of County Commissioners of Belmont County, Ohio, met in<br>on the <u>26<sup>TD</sup></u> day of <u>June</u> , 19.72, at the off<br>with the following members present:<br><i>A. J.</i><br><i>J. F.</i><br><i>C. A.</i><br><i>Mr. GiSSEN</i> moved the adoption of the<br>WHERSAS, This day this matter came on to be heard on the report, survey, plat and detailed<br>Engineer, and said report having been read in open session, the Board proceeded with the hearing<br>improvement for the public convenience or welfare and offered either for or against going forward<br>sons; and<br>WHEREAS, Said Board has considered said report and all the testimony offered, and all the fore, be it<br><u>RESOLVED</u> , That said Board of County Commissioners do find said improvement will serve the<br><i>RESOLVED</i> and determined to proceed with said improvement, it being the opinion of This<br>ment is of Sufficient importance to the public to cause the compensation and damages or accent to<br>of the County Treasury, and such method of payment of compensation and damages or accent to<br>a this Board may deem reasonable and just be paid by the landowners owning lands within the v<br>of the Tokance, if any, be prid-out of the County Treasury, it being the opinion of this Board of County Treasury, the public of cause of board of the proving lands within the v<br>of the Tokance, if any be prid-out of the County Treasury, it being the opinion of this Board of County Treasury, the public of cause of board of the public of cause of the public of the relation of the transformer of the tokance, if any be prid-out of the County Treasury, it being the opinion of this Board of County Treasury. Treasury, the public to cause of the public of the county Treasury for the county Treasury. Treasury the former of the public to cause of the public of the public of the public to cause of the public of the public of the public of the public of the county of the tokance of the public of the county Treasury. Treasury the public of the public of the county Treasury the public of the public of the public of the cou | Belmont County, Ohio   |
| The Board of County Commissioners of Belmont County, Ohio, met in  |  |
| The Board of County Commissioners of Belmont County, Ohio, met in  |  |
| on the day of  |  |
| on the day of  | gular  |
| Mr   |  |
| Mr   | Sargus   |
| Mr   | Siffen   |
| Mr   |  |
| the accompanying schedule setting forth the names of such benefited landowners, a periment desc  | Board of County Commissioners that the is<br>ereof to be paid to the persons entitled the<br>and be it further<br>the compensation and damages or such part                        |
| of such compensation and damages to be paid by the owner, or owners, of each parcel of such land, a<br>RESOLVED, That said improvement as set forth and defined in said report, survey, plat and a<br>County Engineer be and the same is hereby granted and said road is hereby ordered  | unty Comprissioners that the improvement i<br>On failure of such benefited landowners<br>e be included in this order and made a part<br>iption of such land and a statement of the |



RESOLVED, That the County Engineer be and he is hereby directed to cause a record of the proceedings, including the survey and plat and accurate and detailed description of said proposed improvement, to be forthwith entered in the proper road records of said County; and be it further

RESOLVED, That the day of day of day of this Board on or before said date; and be it further

RESOLVED. That notice of the time and place of such hearing be given by the County Engineer or his Deputy or Assistant, and the Clerk of this Board, derequired by law; and be it further

RESOLVED, That this cause be and the same is hereby continued to said date above fixed,

| Mr             | Linch                     | seconded the l | Resolution and the roll bei | ng called upon | its adoption | the vote |
|----------------|---------------------------|----------------|-----------------------------|----------------|--------------|----------|
| resulted as fo | llows:                    |                |                             | 8              |              |          |
|                | Mr. A. J. Sargus          | ···            |                             | Yes            | 8            |          |
|                | Mr. J.F. Giffen           |                | 2                           | Ves            |              |          |
|                | Mr. C. A. Linch           |                |                             | Ves            |              |          |
| Adopted        | the $26\frac{th}{day}$ of | June           | ^ ~                         |                |              |          |
|                |                           |                |                             | 0 11           | -            |          |

| Wm. Litienthal & Sons, Cambridge, O54392-r   |   |  |
|--|---|--|
| RESOLUTION AWARDING COMPENSATION AND DAMAGES Imp. # 7/7  |   |  |
| IN THE MATTER OF THE   | Office of County Commissioners,   |  |
| Vacating of Old Wegee Road   | Belmont County, Ohio.   |  |
| с. н. 48-А   |   |  |
| Public Road.<br>In Mead Tounship   |   |  |
| Th TTEAD TOWNSHIP  |   |  |
| The Board of County Commissioners of Belmont County, Ohio, met in  | Regular   |  |
| The Board of County Commissioners of Belmont County, Ohio, met in $13^{+h}$ day of $5eptember$ , $19.72$ , $a$   |   |  |
|  | at the office of Dermon Courty  |  |
| ith the following members present:   | Sargus  |  |
|  | Giffin  |  |
|  | Linch   |  |
|  | ed the adoption of the following Resolution:  |  |
| rm <u>er order and the Board has bear</u> d <del>all applications for compensation and da</del><br><del>get dis</del> abilities; therefore, be it  | nages fied herein, and considered at claims of hunors and those usater                  |  |
| RESILVED. That yes do find and allow compensation and damages, in an   | nounts as hold to be just and equitable to the following landowners, to-                |  |
| WHEREAS, ten days or more have elapsed s<br>Wegee Road in Mead Township and it appea<br>From our order in the matter of said vaca<br>THEREFORE BE IT RESOLVED, That said<br>In Journal Entry of June 26, 1972; a | ars that no appeal has been submitted<br>ation;<br>d Weges Road be vacated as set forth |  |
|  |   |  |
|  |   |  |
|  |   |  |
| d be it further  |   |  |
| RESOLVED, That, when the amount of compensation and damages is paid t  | to the owners, as herein ordered, or the amount thereof as allowed by                   |  |
| is Board is deposited with the Probate Court, apon an appeal being perfected.  |   |  |
| That the Clerk of this Board be an   | d she is hereby and 1 + formula   |  |
| to the Belmont County Engineer a copy of<br>the plat of said was a ti  | this Journal anti-  |  |
| the plat of said vacation.   | U miai entry and a Copy of  |  |

Linch seconded the Resolution and the roll being called upon its adoption, the vote Mr. ..... resulted as follows: Yes Mr. Sargus Yes Mr. Giffen Kes Mr. Linch September ,1972 Jeanne P. Harris (Mrs.)