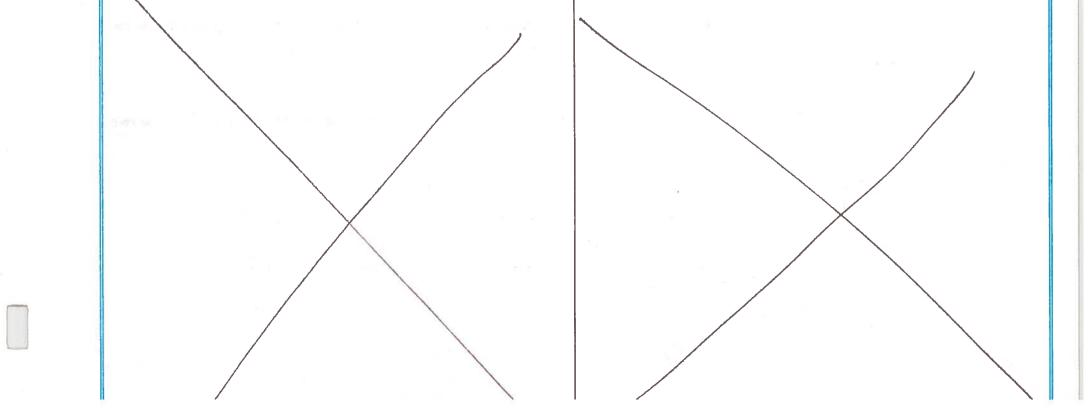
Wm. Lilienthal & Sons without PUBLIC ROAD PETITION #689 Pultney Tup. , Ohio, April 14, 1989 The Board of County Commissioners of Belmont County, Ohio: met in Regular session on the 14th day of at the office of the County April , 1969 Commissioners, whith the Sollowing Present: a demoder the second second Mr. Dorsey moved the adoption of the following Resolution: A.J. Sargus, Earnest C. Loy, W. Dorsey Where as, this Board of County Commissionens is of the opinion that it will be for the publice convenience or welfare to alter a part of a Public Road on the line here inafter described, Knows as T-308 and called the Fourkes Road; the same The following is the general route and termini of said road: not being a read on the State Highway System. Beginning at the bridge on said road located near the Northwest Corner of Section 6, Township 5, Range 3, Pultney Tourship and thence in a northeasterly direction to intersect County Highway 3 which is the Bellaire - Ne55s Pike, and being approximately 400 Seet in length and also the vacation of any part of the present road unnecessary by this alteration.

Commissioners Journal Vol. 43 Pg. 471

Dated this....

14 th	April	, A. D. 19 69
PETITIONERS' NAMES		TAXING DISTRICT OF COUNTY IN WHICH PETITIONER OWNS REAL ESTATE



158	
-----	--

A. J. Sargus Earnest C. Loy W. Dorsey Mr		(without Petition and PLACE OF VIEW AND OF FINAL HEARING)
Belmont County, Ohio The Board of County Commissioners of Belmont County, Ohio, met in Regulat the Board of County Commissioners of Belmont County, Ohio, met in Regulat the following members present: A. J. Sargus Farrest C. Lay Mr. Dersey moved the adoption of the following Resolution: WHEREAS, atter apport of atter apport of atter apport of acilled the Fourkes Road; the Same of being a read on the Starte Highway System. RESOLVED, That the IRE add of any of May atter apport of said proposed improvement, on which date we will meet at the Commencing point so over the line of said proposed improvement, and be it further RESOLVED, That the IA of the office of the Board; and be it further RESOLVED, That the Clerk of this Board be and S. he is hereby directed to give notice of		IMP.#689
The Board of County Commissioners of Belmont County, Ohio, met in <u>Regulas</u> session he <u>14th</u> day of <u>April</u> , 1969, at the office of the <u>County</u> <u>Commissioners</u> is a following members present: <u>A. J. Sargus</u> <u>Farmest C. Loy</u> <u>W. Dorsey</u> Mr. <u>Dorsey</u> Mr. <u>Dorse</u>		Office of County Commissioners,
he <u>14</u> <u>day of</u> <u>April</u> , <u>1969</u> , at the office of <u>the County Commissioners</u> the following members present: <u>A. J. Sargus</u> <u>Farnest C. Loy</u> <u>M. Dorsey</u> Mr. <u>Dorsey</u> Mr. <u>Dorsey</u> Mr. <u>Dorsey</u> moved the adoption of the following Resolution: WHEREAS, <u>Is of the opinion that it will be for the public convenience or welfare</u> <u>alter apart of</u> <u>a Public Road</u> on the line herein <u>after</u> described, known as <u>1-sec</u> <u>alter apart of</u> <u>a Public Road</u> on the line herein <u>after</u> described, known as <u>1-sec</u> <u>alter apart of</u> <u>a Public Road</u> <u>on the line herein <u>after</u> described, known as <u>1-sec</u> <u>a called the Fourkes Road</u>; the <u>same</u> net being <u>a read</u> on the <u>state</u> Highaay System. RESOLVED, That the <u>12 th</u> <u>day of</u> <u>May</u>, <u>1969</u>, at <u>SiOO</u> o'clock <u>A</u>. <u>M</u>, be fixed as the date for al hearing thereof, which hearing will be and <u>S</u>. he is hereby directed to give notice of the time and place for both such view and hearing</u>		Belmont County, Ohio
he <u>14</u> <u>day of</u> <u>April</u> , <u>1969</u> , at the office of <u>the County Commissioners</u> the following members present: <u>A. J. Sargus</u> <u>Farnest C. Loy</u> <u>M. Dorsey</u> Mr. <u>Dorsey</u> Mr. <u>Dorsey</u> Mr. <u>Dorsey</u> moved the adoption of the following Resolution: WHEREAS, <u>Is of the opinion that it will be for the public convenience or welfare</u> <u>alter apart of</u> <u>a Public Road</u> on the line herein <u>after</u> described, known as <u>1-sec</u> <u>alter apart of</u> <u>a Public Road</u> on the line herein <u>after</u> described, known as <u>1-sec</u> <u>alter apart of</u> <u>a Public Road</u> <u>on the line herein <u>after</u> described, known as <u>1-sec</u> <u>a called the Fourkes Road</u>; the <u>same</u> net being <u>a read</u> on the <u>state</u> Highaay System. RESOLVED, That the <u>12 th</u> <u>day of</u> <u>May</u>, <u>1969</u>, at <u>SiOO</u> o'clock <u>A</u>. <u>M</u>, be fixed as the date for al hearing thereof, which hearing will be and <u>S</u>. he is hereby directed to give notice of the time and place for both such view and hearing</u>		
he <u>14</u> <u>day of</u> <u>April</u> , <u>1969</u> , at the office of <u>the County Commissioners</u> the following members present: <u>A. J. Sargus</u> <u>Farnest C. Loy</u> <u>M. Dorsey</u> Mr. <u>Dorsey</u> Mr. <u>Dorsey</u> Mr. <u>Dorsey</u> moved the adoption of the following Resolution: WHEREAS, <u>Is of the opinion that it will be for the public convenience or welfare</u> <u>alter apart of</u> <u>a Public Road</u> on the line herein <u>after</u> described, known as <u>1-sec</u> <u>alter apart of</u> <u>a Public Road</u> on the line herein <u>after</u> described, known as <u>1-sec</u> <u>alter apart of</u> <u>a Public Road</u> <u>on the line herein <u>after</u> described, known as <u>1-sec</u> <u>a called the Fourkes Road</u>; the <u>same</u> net being <u>a read</u> on the <u>state</u> Highaay System. RESOLVED, That the <u>12 th</u> <u>day of</u> <u>May</u>, <u>1969</u>, at <u>SiOO</u> o'clock <u>A</u>. <u>M</u>, be fixed as the date for al hearing thereof, which hearing will be and <u>S</u>. he is hereby directed to give notice of the time and place for both such view and hearing</u>		
he <u>14</u> <u>day of</u> <u>April</u> , <u>1969</u> , at the office of <u>the County Commissioners</u> the following members present: <u>A. J. Sargus</u> <u>Farnest C. Loy</u> <u>M. Dorsey</u> Mr. <u>Dorsey</u> Mr. <u>Dorsey</u> Mr. <u>Dorsey</u> moved the adoption of the following Resolution: WHEREAS, <u>Is of the opinion that it will be for the public convenience or welfare</u> <u>alter apart of</u> <u>a Public Road</u> on the line herein <u>after</u> described, known as <u>1-sec</u> <u>alter apart of</u> <u>a Public Road</u> on the line herein <u>after</u> described, known as <u>1-sec</u> <u>alter apart of</u> <u>a Public Road</u> <u>on the line herein <u>after</u> described, known as <u>1-sec</u> <u>a called the Fourkes Road</u>; the <u>same</u> net being <u>a read</u> on the <u>state</u> Highaay System. RESOLVED, That the <u>12 th</u> <u>day of</u> <u>May</u>, <u>1969</u>, at <u>SiOO</u> o'clock <u>A</u>. <u>M</u>, be fixed as the date for al hearing thereof, which hearing will be and <u>S</u>. he is hereby directed to give notice of the time and place for both such view and hearing</u>	, ,	
he <u>14</u> <u>day of</u> <u>April</u> , <u>1969</u> , at the office of <u>the County Commissioners</u> the following members present: <u>A. J. Sargus</u> <u>Farnest C. Loy</u> <u>M. Dorsey</u> Mr. <u>Dorsey</u> Mr. <u>Dorsey</u> Mr. <u>Dorsey</u> moved the adoption of the following Resolution: WHEREAS, <u>Is of the opinion that it will be for the public convenience or welfare</u> <u>alter apart of</u> <u>a Public Road</u> on the line herein <u>after</u> described, known as <u>1-sec</u> <u>alter apart of</u> <u>a Public Road</u> on the line herein <u>after</u> described, known as <u>1-sec</u> <u>alter apart of</u> <u>a Public Road</u> <u>on the line herein <u>after</u> described, known as <u>1-sec</u> <u>a called the Fourkes Road</u>; the <u>same</u> net being <u>a read</u> on the <u>state</u> Highaay System. RESOLVED, That the <u>12 th</u> <u>day of</u> <u>May</u>, <u>1969</u>, at <u>SiOO</u> o'clock <u>A</u>. <u>M</u>, be fixed as the date for al hearing thereof, which hearing will be and <u>S</u>. he is hereby directed to give notice of the time and place for both such view and hearing</u>	The Bound of County Commission of Balmont County Ob	Regular
A. J. Sargus <u>Farnest</u> C. Loy <u>M. Dorsey</u> Mr. <u>Dorsey</u> Mr. <u>Dorsey</u> moved the adoption of the following Resolution: WHEREAS, this Board of County Commissioners <u>15 of the opinion that it will be for the public convenience or welfor</u> alter apart of alter of said proposed improvement, and be it further RESOLVED, That the <u>12 th</u> day of <u>May</u> , <u>1969</u> , at <u>8:00</u> o'clock <u>P.M.</u> , be fixed as the date for alter of said proposed improvement; and be it further RESOLVED, That the <u>14 th</u> day of <u>May</u> , <u>1969</u> , at <u>8:00</u> o'clock <u>P.M.</u> , be fixed as the date for al hearing thereof, which hearing will be at the office of the Board; and be it further RESOLVED, That the Clerk of this Board be and <u>S</u> he is hereby directed to give notice of the time and place for both such view and hearing		
A. J. Sargus <u>Farnest C. Loy</u> <u>W. Dorsey</u> Mr. <u>Dorsey</u> moved the adoption of the following Resolution: WHEREAS, this Board of County Commissioners is of the opinion that it will be for the public convenience or welfor alter apart of a Public Road of the line herein after described, known as T-30 d called the Foukes Road; the same not being a read on the state Highway System. RESOLVED, That the <u>I2 th</u> day of <u>May</u> , 1969, at 9:00 o'clock <u>A</u> <u>M</u> , be fixed as the date when will view the proposed improvement, on which date we will meet at <u>the Commencing point</u> go over the line of said proposed improvement; and be it further RESOLVED, That the <u>I4 th</u> day of <u>May</u> , 1969, at <u>8:00</u> o'clock <u>F</u> .M., be fixed as the date for al hearing thereof, which hearing will be at the office of the Board; and be it further RESOLVED, That the Clerk of this Board be and <u>S</u> .he is hereby directed to give notice of the time and place for both such view and hearing	he day of April	, 19 69, at the office of the County Commissioners
<i>Exernest C. Loy</i> <i>W. Dorsey</i> <i>Mr. Dersey</i> <i>Mr. Dersey</i> <i>Dersey</i> <i>Dersey</i> <i>Dersey</i> <i>Dersey</i> <i>Dersey</i> <i>Dersey</i> <i>Dersey</i> <i>Dersey</i> <i>Dersey</i> <i>Dersey</i> <i>Dersey</i> <i>Dersey</i> <i>Dersey</i> <i>Dersey</i> <i>D</i>	h the following members present:	
Mr. Dorsey Mr. Dorsey Mr. Dorsey Mr. Mereas, WHEREAS, WHEREAS, WHEREAS, It is Board of County Commissioners is of the opinion that it will be for the public convenience or welform on the line berein after described, known as T-302 on the line berein after described, known as T-302 on the line berein after described, known as T-302 A called the Fowkes Road; the same not being a read on the State Highway System. RESOLVED, That the 12 ²⁴ day of May, 1969, at 9:00 o'clock A.M., be fixed as the date when vill view the proposed improvement; and be it further RESOLVED, That the 14 ⁴⁴ RESOLVED, That the 14 ⁴⁴ day of May, 1969, at 8:00 clock P.M., be fixed as the date for al hearing thereof, which hearing will be at the office of the Board; and be it further RESOLVED, That the Clerk of this Board be and S.he is hereby directed to give notice of the time and place for both such view and hearing		A. J. Sargus
Mr		Earnest C. Loy
Mr		W. Dorsey
WHEREAS, this Board of County Commissioners is $o5 thc opinion that it will be for the public convenience or welfond alter apart o5 a Public Road of the formed on the state described, known as T-302 A called the Fowkes Road; the same not being a read on the state Highaay System. RESOLVED, That the 12th day of May , 1969, at 9:00 o'clock A.M., be fixed as the date when will view the proposed improvement, on which date we will meet at the Commencing point go over the line of said proposed improvement; and be it further RESOLVED, That the 14th day of May , 1969, at 8:00 o'clock P.M., be fixed as the date for al hearing thereof, which hearing will be at the office of the Board; and be it further RESOLVED, That the Clerk of this Board be and 6 he is hereby directed to give notice of the time and place for both such view and hearing$		
is of the print that it will be for the public convenience or welfant alter apart of a Public Road on the line herein after described, known as T-308 a called the Fourkes Road; the same not being a road on the state Highaay System. RESOLVED, That the 12 th day of May , 1969, at 9:00 o'clock A.M., be fixed as the date when will view the proposed improvement, on which date we will meet at the Commencing point go over the line of said proposed improvement; and be it further RESOLVED, That the 14 th day of May , 1969, at 8:00 o'clock P.M., be fixed as the date for al hearing thereof, which hearing will be at the office of the Board; and be it further RESOLVED, That the Clerk of this Board be and S. he is hereby directed to give notice of the time and place for both such view and hearing	Mr. Dorsey	
alter apart of a Public Road on the line berein after described, known as T-308 A called the Fowkes Road; the same not being a read on the state Highway System. RESOLVED, That the <u>12th</u> day of <u>May</u> , 19.69, at <u>9:00</u> o'clock <u>A.M.</u> , be fixed as the date when will view the proposed improvement, on which date we will meet at <u>the Commencing</u> point go over the line of said proposed improvement; and be it further RESOLVED, That the <u>14th</u> day of <u>May</u> , 19.69, at <u>8:00</u> o'clock <u>P.M.</u> , be fixed as the date for al hearing thereof, which hearing will be at the office of the Board; and be it further RESOLVED, That the Clerk of this Board be and <u>S</u> . he is hereby directed to give notice of the time and place for both such view and hearing		
<i>a</i> public Road a Public Road b b Public Road b Public Road c Public Resoluted, The State Highway System. RESOLVED, That the <u>12 th</u> day of <u>May</u> , 19 59, at <u>9:00</u> o'clock <u>A</u> .M., be fixed as the date when will view the proposed improvement, on which date we will meet at <u>the Commencing point</u> go over the line of said proposed improvement; and be it further RESOLVED, That the <u>14 th</u> day of <u>May</u> , 19 69, at <u>8:00</u> o'clock <u>P</u> .M., be fixed as the date for al hearing thereof, which hearing will be at the office of the Board; and be it further RESOLVED, That the Clerk of this Board be and <u>s</u> . he is hereby directed to give notice of the time and place for both such view and hearing	WHEREAS,	moved the adoption of the following Resolution:
RESOLVED, That the	WHEREAS,	inion that it will be for the public convenience or we Some
will view the proposed improvement, on which date we will meet at <u>the Commencing point</u> go over the line of said proposed improvement; and be it further RESOLVED, That the <u>14th</u> day of <u>May</u> , 1969, at <u>8:00</u> clock <u>P.M.</u> , be fixed as the date for al hearing thereof, which hearing will be at the office of the Board; and be it further RESOLVED, That the Clerk of this Board be and <u>\$</u> he is hereby directed to give notice of the time and place for both such view and hearing	WHEREAS, is of the op this Board of County Commissioners	Dinion that it will be for the public convenience or welson
go over the line of said proposed improvement; and be it further RESOLVED, That the	whereas, this Board of County Commissioners alter apart of alter apart of alter apart of alter apart of a Public I a called the Foukes Road; the same	on the line berein after described, known as T-308 Road • Maring a mad on the State Highway System.
RESOLVED, That the	WHEREAS, this Board of County Commissioners alter apart of alter apart of a Public I a Called the Fowkes Road; the same RESOLVED, That the lay of	inion that it will be for the public convenience or welfson on the line herein after described, known as T-308 Road • May
al hearing thereof, which hearing will be at the office of the Board; and be it further RESOLVED, That the Clerk of this Board be and	WHEREAS, this Board of County Commissioners alter apart of alter apart of a Public I a A Called the Fowkes Road; the same RESOLVED, That the log of	inion that it will be for the public convenience or welfson on the line herein after described, known as T-308 Road • May
al hearing thereof, which hearing will be at the office of the Board; and be it further RESOLVED, That the Clerk of this Board be and	WHEREAS, this Board of County Commissioners alter apart of alter apart of a Public I a A called the Fowkes Road; the Same RESOLVED, That the 12 ⁴⁴ day of will view the proposed improvement, on which date we will ma	inion that it will be for the public convenience or welfand on the line berein after described, known as T-302 Road • • • • • • • • • • • • • • • • • • •
	WHEREAS, this Board of County Commissioners alter apart of alter apart of a Public I a Public I	moved the adoption of the following Resolution: Dinion that it will be for the public convenience or welfor on the line herein after described, known as T-so Road • Fring a read on the state Highaay System. May
	WHEREAS, this Board of County Commissioners alter apart of alter apart of a Public I a Public I	moved the adoption of the following Resolution: Dinion that it will be for the public convenience or welfson on the line herein after described, known as T-308 Road • • • • • • • • • • • • • • • • • • •
	WHEREAS, this Board of County Commissioners alter apart of alter apart of alter apart of a Public I a Public I a Public I a Public I a Public I a Called the Fowkes Road; the same RESOLVED, That the 12 ⁴⁴ day of will view the proposed improvement, on which date we will make go over the line of said proposed improvement; and be it further RESOLVED, That the 14 ⁴⁴ day of RESOLVED, The 14 ⁴⁴ day of RE	moved the adoption of the following Resolution: Dinion that it will be for the public convenience or welfer on the line bereinester described, known as T-308 Road • Fring a read on the state Highway System. May

RESOLUTION—UPON VIEW OF PROPOSED IMPROVEMENT ORDER TO COUNTY ENGINEER IMP. #689 IN THE MATTER OF THE Altering a part of Township Road No. 308, Known as the Fowkes Road, Public Road. **Office of County Commissioners Belmont County, Ohio** Pultney Tounship, Imp. No. 689 The Board of County Commissioners of Belmont County, Ohio, met in Regular session 12th day of May 1969, at the office of the County Commissioners on the with the following members present: A. J. Sargus Earnest C. Loy W. Dorsey Loy moved the adoption of the following Resolution: Mr. The state of the s WHEREAS, On the 12th day of May , 1969, the time heretofore fixed for view of the proposed improvement, we, the Board of County Commissioners having jurisdiction in said matter, went upon the line of said proposed improvement and made personal view of the proposed route and termini thereof, and after full investigation and due consideration of all the facts and conditions pertaining thereto; therefore, be it RESOLVED, That we do find and consider said improvement of sufficient public importance to instruct the County Engineer to make an accurate survey and plat of the same, and furnish an accurate and detailed description of the proposed improvement describing the center line and right of way lines thereof. Said County Engineer shall also furnish an accurate and detailed description of each tract of land which he believes will be necessary to be taken in the event the proposed improvement be made, together with the name of each owner. Said County Engineer shall also, at the time of making such survey, set stakes at the termini of each right of way line and at all angles between such termini, and at sufficient other points on the right of way lines so that the bounds of the proposed improvement may be discernible to property owners and other interested persons; and be it further May day of..... improvement, and the width to which said improvement shall be opened, which shall not be less than thirty feet; said report shall be acompanied by said plat and detailed and accurate descriptions, and filed with the County Commissioners, and this cause is continued until said date. Dorsey seconded the Resolution and the roll being called upon its adoption, the vote *Mr*. resulted as follows: Sargus _____ Mr.....

Dorsey Mr.....

Adopted the 12th day of May 19 69

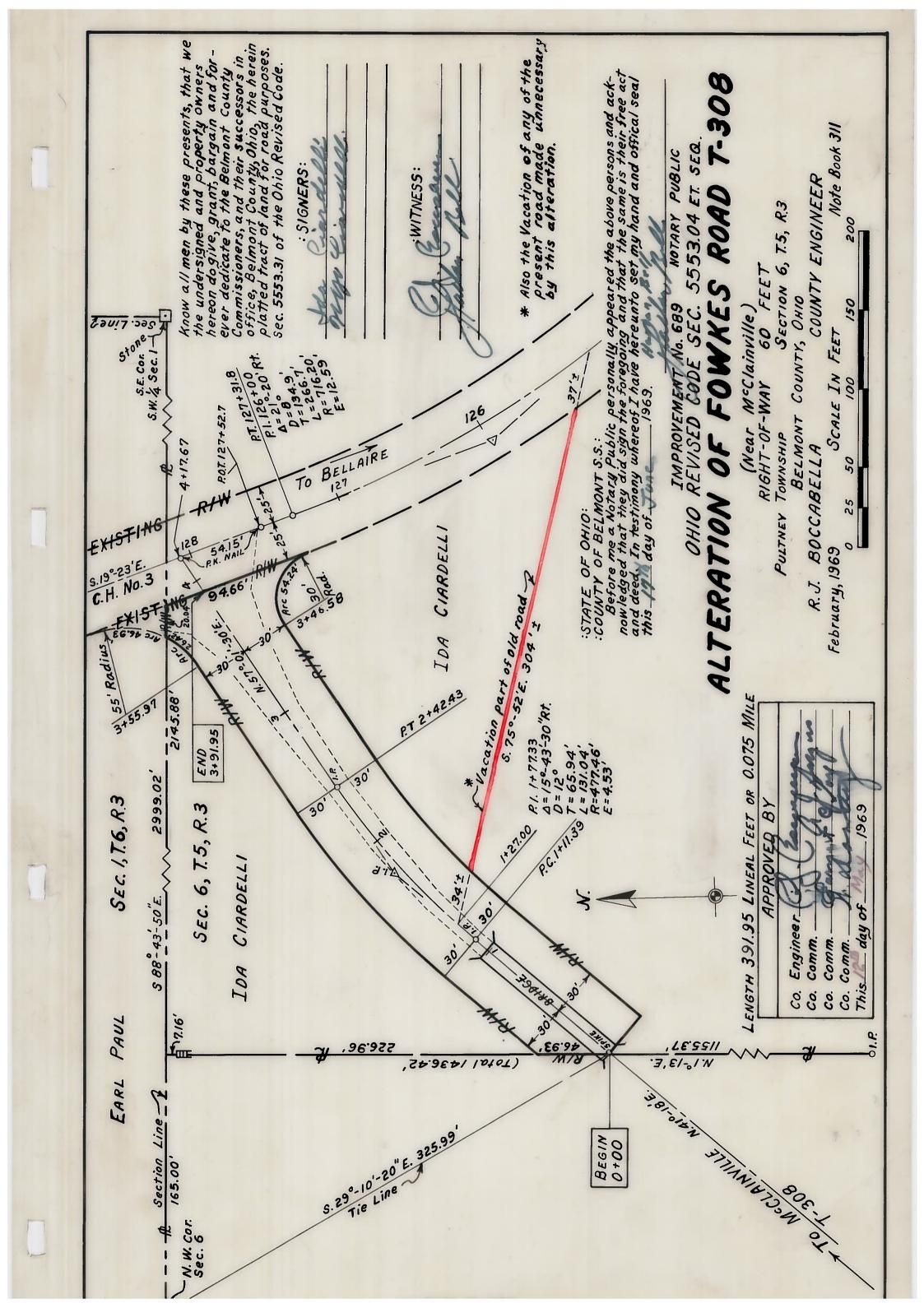
Janet K. Loy

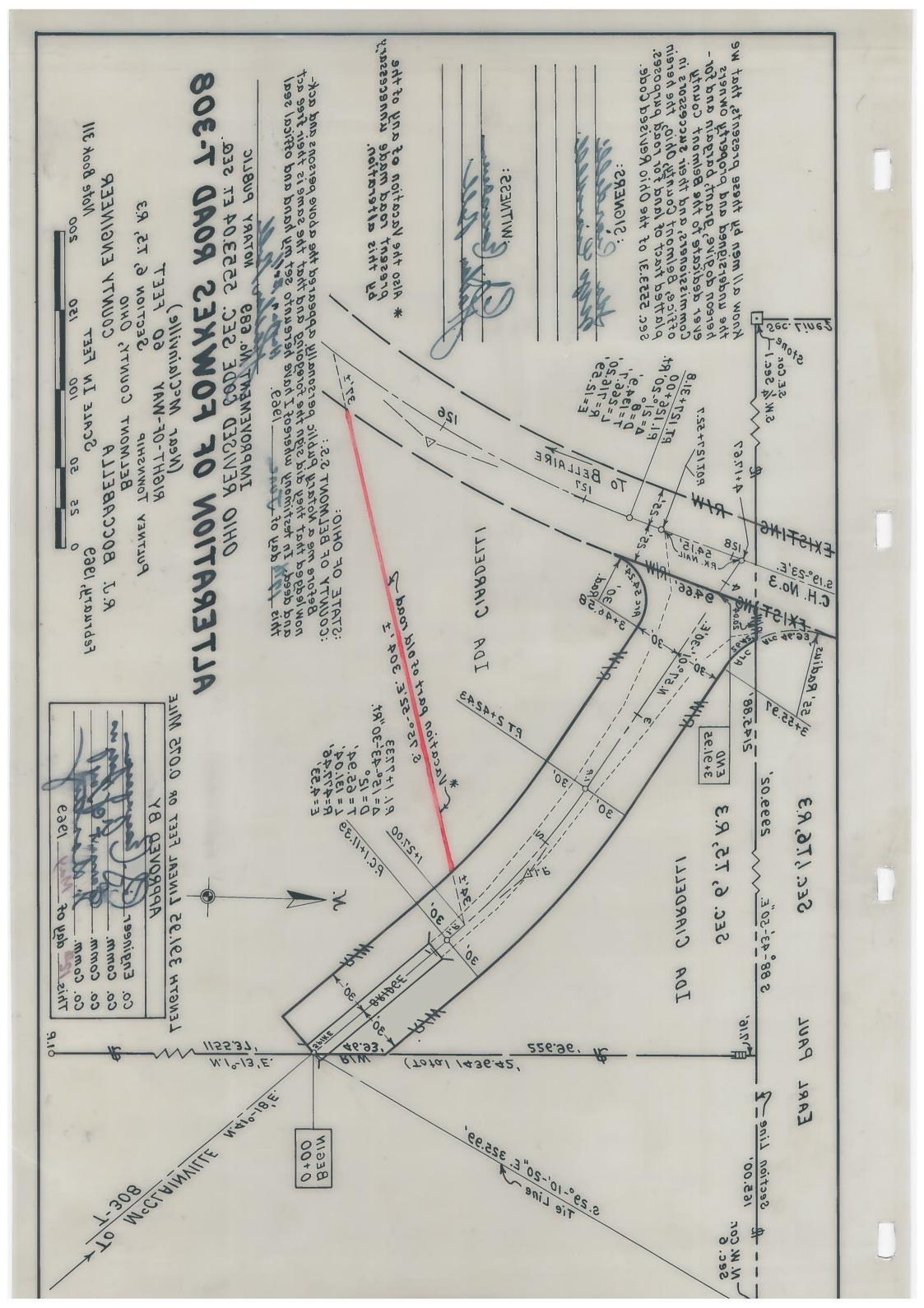
VES

	REPORT OF COUNTY ENGINEER	
	IMP. #689	
		y Engineer's Office,
N. 208 F		t County, Ohio.
Public	c Road.	May 13, 1969
Imp.	#68.9	and the second
а 		
to the Board of County Commissio	oners of Belmont County, Ohio:	
The undersigned in obedience to	your order dated May 12, 19	69, proceeded on the 13th
ay of May	, 19 69, to make an accurate survey and plat of the Pu	blic Road proposed to be improved, and
espectfully submits the following repo		
In the opinion of the undersigned	ed the proposed improvement should be granted.	
The width to which said improve	\mathbf{k}	
	ement should be opened is	
		undersigned County Engineer believes will
An accurate survey and plat, an	nd an accurate and detailed description of each tract of land which the u	
An accurate survey and plat, an		
An accurate survey and plat, an e necessary to be taken in the event t part hereof.	nd an accurate and detailed description of each tract of land which the u the proposed improvement be made, together with the name of cach own	ner, accompany this report and are made
An accurate survey and plat, and e necessary to be taken in the event of part hereof.	nd an accurate and detailed description of each tract of land which the u	ner, accompany this report and are made
An accurate survey and plat, an e necessary to be taken in the event t part hereof.	nd an accurate and detailed description of each tract of land which the u the proposed improvement be made, together with the name of cach own potion of the proposed improvement describing therein the center line and r	ner, accompany this report and are made
An accurate survey and plat, and necessary to be taken in the event to part hereof.	nd an accurate and detailed description of each tract of land which the u the proposed improvement be made, together with the name of cach own	ner, accompany this report and are made
An accurate survey and plat, and plat, and plat, and plat, and plat, and plat, and part hereof.	nd an accurate and detailed description of each tract of land which the u the proposed improvement be made, together with the name of cach own potion of the proposed improvement describing therein the center line and r	ner, accompany this report and are made
An accurate survey and plat, and necessary to be taken in the event to part hereof.	nd an accurate and detailed description of each tract of land which the u the proposed improvement be made, together with the name of cach own potion of the proposed improvement describing therein the center line and r	ner, accompany this report and are made
An accurate survey and plat, and plat, and plat, and plat, and plat, and plat, and part hereof.	nd an accurate and detailed description of each tract of land which the u the proposed improvement be made, together with the name of cach own potion of the proposed improvement describing therein the center line and r	ner, accompany this report and are made
An accurate survey and plat, and e necessary to be taken in the event of part hereof.	nd an accurate and detailed description of each tract of land which the u the proposed improvement be made, together with the name of cach own potion of the proposed improvement describing therein the center line and r	ner, accompany this report and are made
An accurate survey and plat, and e necessary to be taken in the event of part hereof.	nd an accurate and detailed description of each tract of land which the u the proposed improvement be made, together with the name of cach own potion of the proposed improvement describing therein the center line and r	ner, accompany this report and are made
An accurate survey and plat, and necessary to be taken in the event to part hereof.	nd an accurate and detailed description of each tract of land which the u the proposed improvement be made, together with the name of cach own potion of the proposed improvement describing therein the center line and r	ner, accompany this report and are made
An accurate survey and plat, an necessary to be taken in the event to part hereof.	nd an accurate and detailed description of each tract of land which the u the proposed improvement be made, together with the name of cach own potion of the proposed improvement describing therein the center line and r	ner, accompany this report and are made
An accurate survey and plat, an necessary to be taken in the event to part hereof.	nd an accurate and detailed description of each tract of land which the u the proposed improvement be made, together with the name of cach own potion of the proposed improvement describing therein the center line and r	ner, accompany this report and are made
An accurate survey and plat, an e necessary to be taken in the event t part hereof.	nd an accurate and detailed description of each tract of land which the u the proposed improvement be made, together with the name of cach own potion of the proposed improvement describing therein the center line and r	ner, accompany this report and are made

.

a Gamera





RESOLUTION—GRANTING PROPOSED IMPROVEMENT ORDERING RECORD, ETC. IMP. # 689 IN THE MATTER OF THE **Office of County Commissioners,** Altering a part of Tounship Road No. 308, Known as the Fonkes, Road Public Road. Pultney Tounship, Imp. No. 689 **Belmont County, Ohio** Regular The Board of County Commissioners of Belmont County, Ohio, met in..... 14 th , 19 69, at the office of the County Commissioners day of May on the with the following members present: A. J. Sargus Earnest C. Loy W. Dorsey 404moved the adoption of the following Resolution: *Mr*. WHERSAS, This day this matter came on to be heard on the report, survey, plat and detailed and accurate descriptions as filed by the County Engineer, and said report having been read in open session, the Board proceeded with the hearing of testimony bearing upon the necessity of the said improvement for the public convenience or welfare and offered either for or against going forward with the proposed impovement by interested persons; and WHEREAS, Said Board has considered said report and all the testimony offered, and all the facts and conditions pertaining to said matter; there fore, be it RESOLVED, That said Board of County Commissioners do find said improvement will serve the public convenience and welfare; and be it further RESOLVED and determined to proceed with said improvement, it being the opinion of this Board of County Commissioners that the improvement is of sufficient importance to the public to cause the compensation and damages on account thereof to be paid to the persons entitled thereto out of the County Treasury, and such method of payment of compensation and damages is hereby ordered; and be it further RESOLVED and determined to proceed with said improvement only upon the condition that the compensation and damages or such part thereof is the Board may deem reasonable and just be paid by the landowners owning lands within the visinity who will be benefited by the improvement, and the balance, if any be paid out of the County Treasury, it being the oninion of this Board of County Commissioners that the improvement is not of sufficient importance to cause all compensation and damages to be paid from the County Treasury. On with e of such benefited landopners to pay such convensation and damages & may be adjudged against them by the \dots day of . is hereby determined that said proposed inprovement by abandoned. It is further ordered that there be included in this order and made a part hereof the accompanying schedule setting with the names of such benefited landowners, a pertinent description of such land and a natement of the amount ch compensation and damages to mere of an purcel of such land, and be it further RESOLVED, That said improvement as set forth and defined in said report, survey, plat and detailed and accurate descriptions as filed by the 60 County Engineer be and the same is hereby granted and said road is hereby ordered feet in width; and be it further d to proceed with said improvement and the same is hereby granied and said road is ordered **BESOLVED** and de with the following modifications and changes in the route ermin which is our judgment the puble convenience and welfare require, and ordered that an accurate and detailed description of such is hereby modifications and changes entered on our Journal; Commissioners Journal Vol. 43 Pg. 501

and be it further

RESOLVED, That the County Engineer be and he is hereby directed to cause a record of the proceedings, including the survey and plat and accurate and detailed description of said proposed improvement, to be forthwith entered in the proper road records of said County; and be it further

RESOLVED. That the..... M., at the offic the time and place for hearing of be and the same are hereby fixed as un claims damages for comp d in with the Clerk of this Board on or kefore/said date; and ke it furthe RESOLVED. That notice of the time and place of such heating be given by the County Ingineer his Deputy or the (ant. is required by law; and be it further SONVED. That this cause be an hereb continued to said date abo fixed Mr. seconded the Resolution and the roll being called upon its adoption the vote resulted as follows: Sargus YES Mr. Dorsey May 19 **69** Adopted the

RESOLUTION-AWARDING COMPENSATION AND DAMAGES				
$\frac{IMP}{IN THE MATTER OF THE}$) — Office of County Commissioners,			
	Belmont County, Ohio.			
Public Road.				
The Board of County Commissioners of Belmont County, Ohio, met in	session			
on the, 19, at the	e office of			
with the following members present:				
Mrmoved th	a adaption of the following Baselulien.			
WHERSAS, This day the matter of award of compensation and damages to lan	e adoption of the following Resolution:			
came on to be heard, and the Board finds that notice of the time and place of this here former order and the Board has heard all applications for compensation and damage legal disabilities; therefore, be it RESOLVED, That we do find and allow compensation and damages, in amount	es filed herein, and considered all claims of minors and those under			
wit:				
and be it further RESOLVED, That, when the amount of compensation and damages is paid to th	e owners, as herein ordered, or the amount thereo, as allowed by			
this Board is deposited with the Probate Court, upon an appeal being perfected, for t				
	ta i u			

Commissioners Journal Vo.1.43 Pg. 532

to 10 day clapsed Road to be altered Dorsey Motioned be and the same is hereby established. Mr. Loy seconded the Resolution and the roll being called upon its adoption, the vote resulted as follows: YES Mr. Sargus Mr. Loy YES Mr. Dorsey Adopted the 25th day of June 1969 YES Tanet K. Lou