PUBLIC ROAD PETITION No. 679

St. Clairsville

, Ohio, August 21, 1967

To the Honorable Board of County Commissioners of Belmont County, Ohio:

The undersign petitioners, freeholders of said County residing in the vicinity of the proposed improvement hereinafter described, respectfully represent that the public convenience and welfare require the Vacate and Establishing of <u>a part of</u> a part of

application to you to institute and order proper proceedings in the premises, for <u>Vacate</u> and Establishing such road, the same not being a road on the State Highway System.


The following is the general route and termini of said road:

Wm. Lilienthal & Sons, Cambridge, O.-6439

. Pr

Beginning at Vacate: Beginning at the eastern boundary of County Road No.5 where it intersects Township Road No. 675 and following the present centerline for two tenths of a mile to the northwest ending north of the culvert across Township Road No. 675. ESTABLISHING: Beginning approx. two hundred feet below the intersection of County Road No. 5 with Township Road No. 675 and following the new location two tenths of a mile to where it intersects the old location of Township the south side of fall run.

Dated this	August	, A. D. 19. 67
PETITIONERS' NAMES		TAXING DISTRICT OF COUNTY IN WHICH PETITIONER OWNS REAL ESTATE



Wm. Lilienthal & Sons, Cambridge, O64392-B	n n n n n n n n n n n n n n n n n n n
RESOLUTION—FIXING TIME AND PLACE OF NOTICE THEREOF ON PUBL	
IN THE MATTER OF THE	Office of County Commissioners,
Vacation and Re-establishment of	Belmont County, Ohio
Township Rd. #675 Public Road.	
Petitioned for by Oliver Coal Company	
, and others.	
The Board of County Commissioners of Belmont County, Ohio, met in	Requirer
on the 21st. day of August 1967	, at the office of the Belmont County Commissioners
with the following members present:	
	Mr. Arthur Blake
	Mr. Eærnest C. Loy
	Mr. William H. Dorsey
	Mr. William A. Dursey
Mr. Dorsey moved	l the adoption of the following Resolution:
WHEPEAS A Detition signed by at least twolve trecholders of the County	
WHEREAS, A Petition signed by at least twelve freeholders of the County	
ented to this Board of County Commissioners requesting said Board to Vo.ca.7	te and re-establish
a Public Road as describe	ed therein; therefore, be it
RESOLVED, That the 6th day of September	1967 at 11:30 ciclock A.M. ha fired as the data when
ve will view the proposed improvement, on which date we will meet at The C	commencing point of said proposed Vacation
nd go over the line of said proposed improvement; and be it further	
RESOLVED, That the <u>11th</u> day of <u>September</u>	19.67, at 11:00 o'clock A.M., be fixed as the date for
final hearing thereof, which hearing will be at the office of the Board; and be it	further
RESOLVED, That the Clerk of this Board be and	to give notice of the time and place for both such view and hearing
by publication once a week for two consecutive weeks in the Mortins	Ferry Times-Leader

a newspaper published and having general circulation in the County, which said notice shall also state briefly the character of said proposed improvement. Mr. Loy seconded the Resolution and the roll being called upon its adoption, the vote resulted as follows: Blake Ves Mr..... Mr. Loy Ves Yes Mr. Dorsey Adopted the 11th day of August , 1967 .T---+ K lan

Wm. Lilienthal & Sons, Camb				
	RESOLUTION —	-UPON VIEW OF PROPOSI	ED IMPROVEMENT	
		ORDER TO COUNTY ENGINE	F R	
6.3%				
	IN THE MATTER OF THE		Office of County Commiss	sioners
	ation and Establi	PERCENT P2 P0 PERCENT PERCENT PERCENT		
Tounsh	ip Road No. 675		Belmont County, Ohio	
	Public Road.			
Col	lerain Township			
545 (b		······································		
			Roomlan	
The Board of Cou	enty Commissioners of Belmont	County, Ohio, met in	Regular	Se
io th	Sentar	nber, 1967, at the office of	the County Con	nnissinper
on the	day of	, 19, at the office of	e e e e e e e e e e e e e e e e e e e	
with the following men Time of Sept. 11,1 Commission View Hod	hearing originally . 967: continued to	set Sor Sept. 18, 1967 Mr. 544 Mr. E. r. 42 Pg. 540 Mr. E.	arnest C. Loy	
Time of Sept. 11, 1.	hearing originally . 967: continued to	544 Mr. E. r. 42 Pg. 540 Mr. E.	Arthur Blake arnest C. Loy William H. Dor	s e y
Time of Sept. 11, 1.	hearing originally . 967: continued to	544 Mr. E. r. 42 Pg. 540 Mr. E.	arnest C. Loy	sey
Time of Sept. 11, 1.	hearing originally . 967: continued to	544 Mr. E. r. 42 Pg. 540 Mr. E. Mr.	arnest C. Loy	
Time of Sept. 11,1, Commission View Had	hearing originally 967; continued to oners Jr. 42 Pg. 5 sept. 6, 1967 Comm. J Blake	544 Mr. E. r. 42 Pg. 540 Mr. E. Mr. moved the adopt	arnest C. Loy William H. Dor tion of the following Resolution:	
Time of Sept. 11,1, Commission View Had	hearing originally 967; continued to oners Jr. 42 Pg. 5 sept. 6, 1967 Comm. J Blake	544 Mr. E. r. 42 Pg. 540 Mr. E. Mr.	arnest C. Loy William H. Dor tion of the following Resolution:	
Time of Sept. 11,1, Commission View Had Mr. WHEREAS, On th	hearing originally 967; continued to oners Jr. 42 Pg. 5 Sept. 6, 1967 Comm. J Blake he <u>6 th</u> day of	544 Mr. E. r. 42 Pg. 540 Mr. E. Mr. moved the adopt	arnest C. Loy William H. Dor tion of the following Resolution: , 19. 67 , the time heretof	ore fixed for view o
Time of Sept. 11, 1, Commission View Had Mr. WHEREAS, On the proposed improvement	hearing originally 967; continued to oners Jr. 42 Pg. Sept. 6, 1967 Comm. J Blake he <u>6 th</u> day of , we, the Board of County Comm	544 Mr. E. r. 42 Pg. 540 Mr. E. Mr. moved the adopt September	arnest C. Loy William H. Dor tion of the following Resolution: , 19.67, the time heretof I matter, went upon the line of sai	ore fixed for view o id proposed improve
Time of Sept. 11, 1, Commission View Had Mr. WHEREAS, On the proposed improvement	hearing originally 967; continued to oners Jr. 42 Pg. Sept. 6, 1967 Comm. J Blake day of we, the Board of County Commence wof the proposed route and ter	544 Mr. E. r. 42 Pg. 540 Mr. E. Mr. moved the adopt september missioners having jurisdiction in said	arnest C. Loy William H. Dor tion of the following Resolution: , 19.67, the time heretof I matter, went upon the line of sai	ore fixed for view o id proposed improve
Time of Sept. 11, 1, Commission View Had Mr. WHEREAS, On the proposed improvement and made personal vie pertaining thereto; ther	hearing originally 967; continued to oners Jr. 42 Pg. Sept. 6, 1967 Comm. J Blake day of we, the Board of County Comment wo f the proposed route and tent refore, be it	544 Mr. E. n. 42 Pg. 540 Mr. E. Mr. moved the adopt September missioners having jurisdiction in said rmini thereof, and after full investig	arnest C. Loy William H. Dor tion of the following Resolution: , 19.67, the time heretof at matter, went upon the line of sai gation and due consideration of all	ore fixed for view of d proposed improve the facts and cond
Time of Sept. 11, 1, Commission View Had Mr. WHEREAS, On the proposed improvement and made personal via pertaining thereto; then RESOLVED, Tha	hearing originally 967; continued to oners Jr. 42 Pg. Sept. 6, 1967 Comm. J Blake Me	544 Mr. E. n. 42 Pg. 540 Mr. E. Mr. Mr. moved the adopt September missioners having jurisdiction in said rmini thereof, and after full investig improvement of sufficient public imp	arnest C. Loy William H. Dor tion of the following Resolution: , 19.67, the time heretof a matter, went upon the line of sai gation and due consideration of all portance to instruct the County Eng.	ore fixed for view o d proposed improve the facts and condi ineer to make an acc
Time of Sept. 11, 1, Commission View Had Mr. WHEREAS, On the proposed improvement and made personal vie pertaining thereto; then RESOLVED, Tha survey and plat of the	hearing originally 967; continued to oners Jr. 42 Pg. Sept. 6, 1967 Comm. J Blake Me	544 Mr. E. n. 42 Pg. 540 Mr. E. Mr. moved the adopt September missioners having jurisdiction in said rmini thereof, and after full investig	arnest C. Loy William H. Dor tion of the following Resolution: , 19.67, the time heretof a matter, went upon the line of sai gation and due consideration of all portance to instruct the County Eng.	ore fixed for view o d proposed improve the facts and condi ineer to make an acc
Time of Sept. 11, 1, Commission View Had Mr. WHEREAS, On the proposed improvement and made personal via pertaining thereto; then RESOLVED, Tha	hearing originally 967; continued to oners Jr. 42 Pg. Sept. 6, 1967 Comm. J Blake Me	544 Mr. E. n. 42 Pg. 540 Mr. E. Mr. Mr. moved the adopt September missioners having jurisdiction in said rmini thereof, and after full investig improvement of sufficient public imp	arnest C. Loy William H. Dor tion of the following Resolution: , 19.67, the time heretof a matter, went upon the line of sai gation and due consideration of all portance to instruct the County Eng.	ore fixed for view o d proposed improve the facts and condu ineer to make an acc
Time of Sept. 11, 1, Commission View Had Mr. WHEREAS, On the proposed improvement and made personal vie pertaining thereto; then RESOLVED, Tha survey and plat of the lines thereof.	hearing originally 967; continued to oners Jr. 42 Pg. Sept. 6, 1967 Comm. J Blake day of we, the Board of County Comment wo f the proposed route and tent to we do find and consider said same, and furnish an accurate a	544 m. 42 Pg. 540 Mr. E. Mr. Mr. moved the adopt September missioners having jurisdiction in said rmini thereof, and after full investig improvement of sufficient public imp and detailed description of the propose	arnest C. Loy William H. Dor tion of the following Resolution: , 19.67, the time heretof a matter, went upon the line of sai gation and due consideration of all portance to instruct the County Eng. ed improvement describing the cent	fore fixed for view of id proposed improve the facts and condu- ineer to make an acc ter line and right of
Time of Sept. 11, 1, Commission View Hed Mr WHEREAS, On the proposed improvement and made personal via pertaining thereto; then RESOLVED, Tha survey and plat of the lines thereof. Said County Engli	hearing originally 967; continued to oners Jr. 42 Pg. Sept. 6, 1967 Comm. J Blake day of day of we, the Board of County Comment wof the proposed route and tent refore, be it t we do find and consider said same, and furnish an accurate a ineer shall also furnish an accur	544 Mr. E. Mr. E. Mr. Mr. Mr. Mr. Mr. Mr. Mr. Mr. Mr. Mr	arnest C. Loy William H. Dor tion of the following Resolution: , 19.67, the time heretof a matter, went upon the line of sai gation and due consideration of all portance to instruct the County Eng. ed improvement describing the cent	fore fixed for view of id proposed improve the facts and condu- ineer to make an acc ter line and right of
Time of Sept. 11, 1, Commission View Hed Mr WHEREAS, On the proposed improvement and made personal via pertaining thereto; then RESOLVED, Tha survey and plat of the lines thereof. Said County Engli	hearing originally 967; continued to oners Jr. 42 Pg. Sept. 6, 1967 Comm. J Blake day of day of we, the Board of County Comment wof the proposed route and tent refore, be it t we do find and consider said same, and furnish an accurate a ineer shall also furnish an accur	544 m. 42 Pg. 540 Mr. E. Mr. Mr. moved the adopt September missioners having jurisdiction in said rmini thereof, and after full investig improvement of sufficient public imp and detailed description of the propose	arnest C. Loy William H. Dor tion of the following Resolution: , 19.67, the time heretof a matter, went upon the line of sai gation and due consideration of all portance to instruct the County Eng. ed improvement describing the cent	fore fixed for view of id proposed improve the facts and condu- ineer to make an acc ter line and right of
Time of Sept. 11, 1, Commission View Had Mr. WHEREAS, On the proposed improvement and made personal vie pertaining thereto; then RESOLVED, Tha survey and plat of the lines thereof. Said County Engli in the event the propo	hearing originally 967; continued to oners Jr. 42 Pg. 5 Sept. 6, 1967 Comm. J Blake Me <u>6</u> day of , we, the Board of County Comment w of the proposed route and ten- refore, be it t we do find and consider said same, and furnish an accurate a ineer shall also furnish an accurate a ineer shall also furnish an accurate a	544 Mr. E. Mr. E. Mr. Mr. Mr. Mr. Mr. Mr. Mr. Mr. Mr. Mr	arnest C. Loy William H. Dor tion of the following Resolution: , 19.67, the time heretof I matter, went upon the line of sail gation and due consideration of all portance to instruct the County Eng- ed improvement describing the cent tract of land which he believes will	ore fixed for view o d proposed improve the facts and condu ineer to make an acc ter line and right of be necessary to be a
Time of Sept. 11, 1, Commission View Had Mr. WHEREAS, On the proposed improvement and made personal via pertaining thereto; then RESOLVED, Tha survey and plat of the lines thereof. Said County Engina in the event the propo	hearing originally 967; continued to oners Jr. 42 Pg. Sept. 6, 1967 Comm. J Blake be <u>6</u> day of we, the Board of County Comment wo f the proposed route and tent twe do find and consider said same, and furnish an accurate a ineer shall also furnish an accur sed improvement be made, togen ineer shall also, at the time of n	544 42 Pg. 540 Mr. E. Mr. 	arnest C. Loy William H. Dor tion of the following Resolution: , 19.67, the time heretof a matter, went upon the line of said gation and due consideration of all portance to instruct the County Engle ed improvement describing the cent tract of land which he believes will termini of each right of way line of	ore fixed for view of d proposed improve the facts and condu- ineer to make an acc ter line and right of be necessary to be a und at all angles bet

RESOLVED, That the said County Engineer be and he is hereby directed to make a report in writing to this Board, on or before the

123

September, 1967, the date fixed for the final hearing, setting forth his opinion either for or against said proposed day of..... improvement, and the width to which said improvement shall be opened, which shall not be less than thirty feet; said report shall be acompanied by said plat and detailed and accurate descriptions, and filed with the County Commissioners, and this cause is continued until said date. Mr. ______seconded the Resolution and the roll being called upon its adoption, the vote resulted as follows: Mr. Blake Yes Yes Mr. Loy Yes Mr. Dorsey Adopted the 18th day of September 1967 Janet K. Loy

Wm. Eilienthat & Sons, Cambridge, O04392-D		
REPORT OF COUNTY ENGINEER		
IN THE MATTER OF THE Vacation and Establishment of Township Road No. 675 Public Road. Colerain Township	County Engineer's Office, Belmont County, Ohio. September 25, 19.67	
To the Board of County Commissioners of Belmont County, Ohio: The undersigned in obedience to your order dated September day of September 19.67 to make an accurate sure		
respectfully submits the following report: In the opinion of the undersigned the proposed improvement should	be granted.	
The width to which said improvement should be opened is 60. An accurate survey and plat, and an accurate and detailed description of each i		
be necessary to be taken in the event the proposed improvement be made, together wit a part hereof.	h the name of cach owner, accompany this report and are made	

An accurate and detailed description of the proposed improvement describing therein the center line and right of way lines follows:

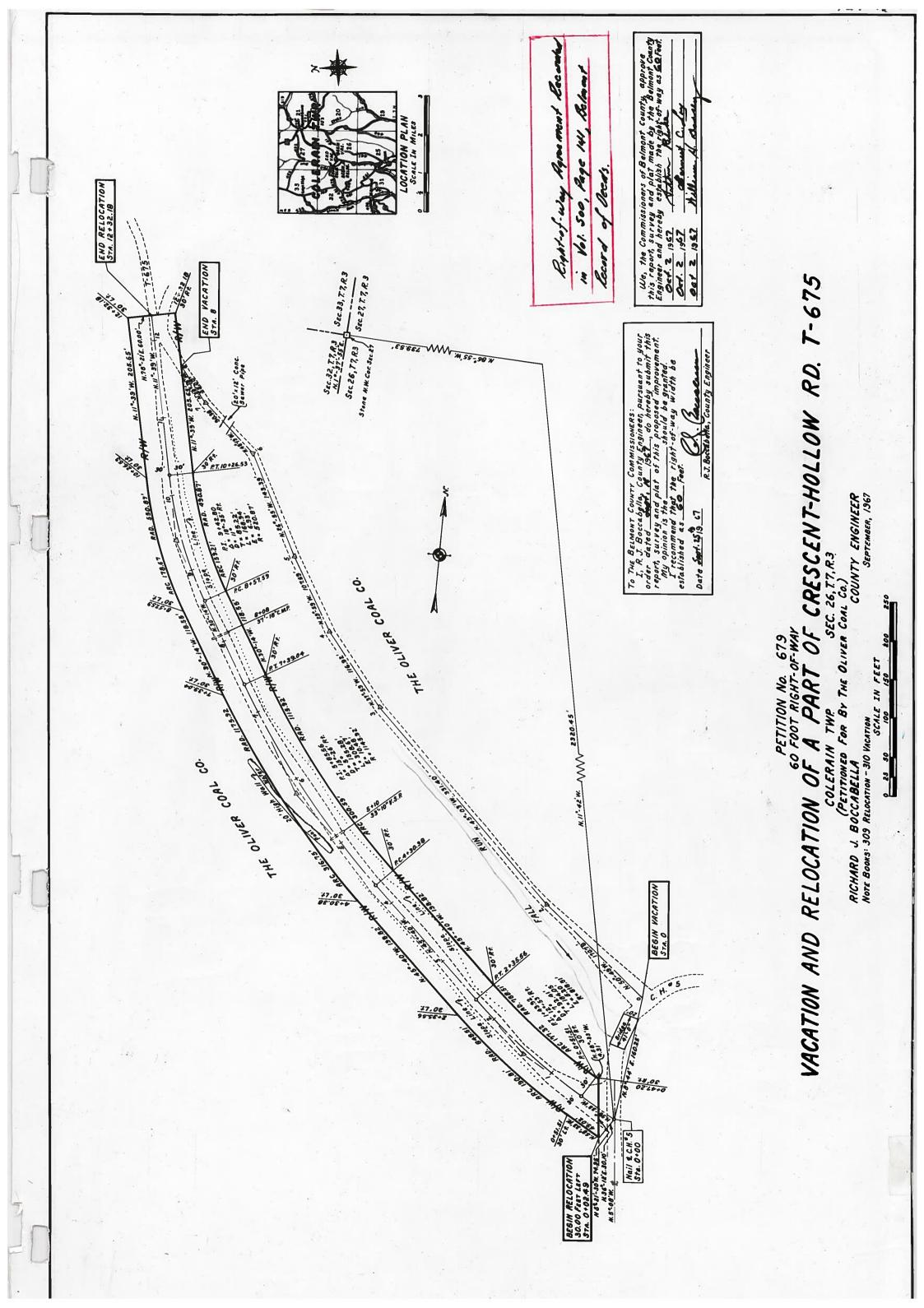
See attached Plat.

The undersigned recommends the following changes in the proposed improvement which in his judgment should be made in the event the proposed

improvement be granted, to-wit:

124

Q Rummin







AGREEMENT FOR PARTIAL VACATION AND RELOCATION OF PART OF TOWNSHIP ROAD T-675 OTHERWISE KNOWN AS CRESCENT HOLLOW EXTEN-SION, $Im\rho \neq 679$.

This Agreement made this <u>25</u> day of September, 1967, by the Oliver Coal Co., hereinafter called Company, WITNESS:

1. That the company did, on the 21st day of August, 1967, file its petition with the Commissioners of Belmont County, Ohio, praying for the vacation of a part of Township Road T-675, said petition having been filed according to law, the adjacent owner being the company, having been properly advised and notified, and a copy of the proposed vacation is attached hereto, marked Exhibit A, and made a part hereof.


2. That the company, after being notified and fully advised, and having considered the petition and the effect of this vacation upon itself as adjacent landowner, does acknowledge that the proposed vacation, per Exhibit A, will have no adverse effect upon the company and its land, and that said vacation will cause it no damage.

3. That the company who is also the adjacent owner, agrees, that the road should be vacated and be relocated as set forth in Exhibit B, attached hereto and made a part hereof, and shall have a right of way of sixty feet which the company agrees to give by way of easement, and that the company will post bond in the amount of \$ <u>NONE</u> with the appropriate agency of Belmont County to insure the proper relocation as set forth above if required, and

further, will maintain the relocated road for a period of one year.

4. That the Company has fully agreed on the vacation and relocation, that the same causes it no damage and that it does further waive all further requirements of Revised Code Section 163.01 to 163.22.

Commissioners Journal Vol. 42 Pg. 565



5. That Company specifically agrees, if the above vacation and relocation is approved, to relocate said road as set forth in Exhibit B in accordance with specifications proposed by the County Engineer of Belmont County, Ohio; also, to give bond as may be required by the Commissioners of this County or the Trustees of Colerain Township, and further to maintain said relocated road for a period of one year thereafter, the standard for maintenance to be set by the County Engineer or the Township Trustees.

6. THEREFORE, the parties hereto request the County Commissioners of Belmont County, Ohio, to approve this Agreement in lieu of further proceedings under REvised Code Section 163.01 et. seq. and to make this Agreement a part of their journal record.

THE OLIVER COAL CO.

BY: M. S. Worth Friendunt

BY:

APPROVED:

BY:


BELMONT COUNTY COMMISSIONERS

BY: BY: (08) A. alandy

BELMONT COUNTY, ENGINEER

COLERAIN TOWNSHIP TRUSTEES


BY: alex Crimonic BY: Andy Tinke -2-



EASEMENT FOR HIGHWAY PURPOSES

KNOW ALL MEN BY THESE PRESENTS, THAT The Oliver Coal Co., the Grantor, for and in consideration of the sum of Ten and no/100 Dollars, (\$10.00) and for other good and valuable considerations to it paid by the County of Belmont, the Grantee, the receipt whereof is hereby acknowledged, does hereby grant, bargain, sell, convey and release to the said Grantee, its successors and assigns forever, a perpetual easement and right-of-way for public highway and road purposes, clear of all obstructions which interfere with the construction, improvement, maintenance and/or repair of the highway, in, upon and over the lands herein-after described, situated in Colerair Township, Belmont County, Ohio, Section 26, Township 7, Pange 3 and bounded and described as follows:

Reginning for the same at a point 20,00 feet left of the centerline of County Highway No. 5, (The Crescent-Mt. Pleasant Road) and which point bears the following three (3) courses and distances from a stone planted at the Northwest corner of Section 26; (1) S. 86° 55' E, 739.53 feet; (2) S. 11° 42' E., 2320.45 feet; (3) S. 36° 12' W, 30.10 feet; said point is also 30.00 feet left of Sta. 0 + 02.49; thence from said beginning N. 58° 33' W, 59.02 feet to a point 30.00 feet left of Sta. 0 + 51.51, which is the P.C. of a curve to the right; thence along the arc of said curve to the right, having a radius of 848.51 feet, for a distance of 190.81 feet, to a point point 30.00 feet left of Sta. 2 + 35.56, which is the P.T. of aforementioned curve; thence N. 45° 40' W., 198.82 feet to a point 30.00 feet left of Sta. 4 + 30.38 which is the P.C. of a curve to the right; thence along the arc of said curve to the right, having a radius of 1175.92 fact, for a distance of 316.75 feet, to a point 30.00 feet left of Sta. 7 + 39.04, which is the P.T. of aforementioned curve; thence N. 30° 14' V., 118.55 feet. to a point 30.00 feet to the left of Sta. 8 + 57.59, which is the P.C. of a curve to the right; thence along the arc of said curve to the right, having a radius of 550.87 feet, for a distance of 178.67 feet, to a point 30.00 feet left of Sta. 10 + 26.53, which is the P.T. of aforementioned curve; thence N.11° 39' W., 205.65 feet to a point 30.00 feet left of Sta. 12 + 3218; thence N. 78° 21' E. 60.00 feet to a point 30.00 feet to the right of Sta. 12 + 32.18; thence S. 11° 39' E, 205.65 feet to a point 30.00 feet to the right of Sta. 10 + 26.53, which is the P.T. of a curve to the left; thence along the arc of said curve to the left having a radius of 490 7 feet, for a distance of 159 1 feet, to a point 30.00 feet right of Sta.



8 + 57.59, which is the P.C. of aforementioned curve; thence S. 30° 14' E., 118.55 feet to a point 30.00 feet to the right of Sta. 7 + 39.04; which is the P.T. of a curve to the left, thence along the arc of said curve to the left, having a radius of 1115.92 feet, for a distance of 300.59 feet, to a point 30.00 feet right of Sta. 4 + 30.38, which is the P.C. of aforementioned curve; thence S. 45° 40' E., 198.82 feet to a point 30.00 feet right of Sta. 2 + 35.56, which is the P.T. of a curve to the left; thence along the arc of said curve to the left, having a radius of 788.51 feet, for a distance of 177.32 feet, to a point 30.00 feet right of Sta. 0 + 51.51 which is the P.C. of aforementioned curve; thence S. 58° 33' E. 4.31 feet to a point 30.00 feet right of Sh. 0 + 47.20; thence S. 5° 21' 30" W., 74.95 feet to the place of beginning. Containing 72,679.29 Sq. feet or 1.668 acres more or less.

All the relocation is on the lands of the Oliver Coal Corp., recorded in Vol. 446, Page 458, Belmont County Record of Deeds.

This conveyance is also subject to an agreement executed by the Oliver Coal Co., on even date herewith which agreement was mode a part of the Journal of the County Commissioners of this County on or about this date.


TO HAVE AND TO HOLD said easement and right of way unto the Grantee, its successors and assigns forever.

And the said Grantor, for its successors and assigns does hereby covenants with the said Grantee, its successors and assigns, that it is the true and lawful owner of said premises, and it is lawfully seized of the same in fee simple and has good right and full power, to grant, bargain, sell, convey and release the same in panner aforesaid, and that the same are free and clear from all liens and encumbrances whatsoever, and that it will warrant and defend the same against all claims of all person whomsoever.

The said Grantor, does hereby for itself, its successors and assigns, waive and release all claims, demands, notices, actions and causes of action for any compensation and/or damages to adjacent real estate, that may arise by reason of the construction, improvement, maintenance and/or repair of said

road.

IN WITNESS WHEREOF, The Oliver Coal Co., by its duly authorized officers, has hereunto set its hand this _____ day



of September in the year of Our Lord one thousand nine hundred and sixty seven (1967). Signed and sealed

in presence of i.

THE OLIVER COAL CO.

BY:


ВУ:


STATE OF OHIO, BELMONT COUNTY, SS:

Before me, s Notary Public in and for said County and State, personally appeared the above named President and ______, Secretary, being the duly authorized officers of the Oliver Coal Co., who acknowledged that they did sign the foregoing instrument and that the same is the corporations free act and deed.

IN TESTIMONY WHEREOF I have bereunto set my hand and official seal at _____, this _____ day of September, A.D., 1967.

WOTTERY PUBLIC





RESOLUTION—GRANTING PROPOSED IMPROVEMENT ORDERING RECORD, ETC.			
IN THE MATTE	R OF THE	i.	Office of County Commissioners,
			Belmont County, Ohio
Public Ro		······ }	
The Board of County Commissioners			
on the day of with the following members present:		, 1	9, at the office of
with the joilowing members present.			
Engineer, and said report having been re improvement for the public convenience sons; and	me on to be heard on ead in open session, t or welfare and offere	the Board proceeded ed either for or again	plat and detailed and accurate descriptions as filed by the Con with the hearing of testimony bearing upon the necessity of the ast going forward with the proposed impovement by interested
WHERSAS, This day this matter can Engineer, and said report having been re- improvement for the public convenience is and WHEREAS, Said Board has consider fore, be it RESOLVED, That said Board of Cour RESOLVED and determined to proce ment is of sufficient importance to the pu- of the County Treasury, and such method RESOLVED and determined to proce as this Board may deem reasonable and j and the balance, if any, be paid out of the sufficient importance to cause all compen- such compensation and damages as may b	me on to be heard on ead in open session, t or welfare and offere red said report and a nty Commissioners do with said improve with said improve of payment of compet- eed with said improve ust be paid by the la e County Treasury, it sation and damages the e adjudged against the	the Board proceeded ad either for or again all the testimony offer of find said improvem vement, it being the opensation and damages ement only upon the andowners owning la t being the opinion of to be paid from the mem by the	plat and detailed and accurate descriptions as filed by the Cou with the hearing of testimony bearing upon the necessity of the ast going forward with the proposed impovement by interested ered, and all the facts and conditions pertaining to said matter; t then will serve the public convenience and welfare; and be it furth to opinion of this Board of County Commissioners that the impr ages on account thereof to be paid to the persons entitled thereto is hereby ordered; and be it further the condition that the compensation and damages or such part the ands within the vicinity who will be benefited by the improvem f this Board of County Commissioners that the improvement is no County Treasury. On failure of such benefited landowners to aday of
WHERSAS, This day this matter can Engineer, and said report having been re- improvement for the public convenience sons; and WHEREAS, Said Board has consider fore, be it RESOLVED, That said Board of Cour- RESOLVED and determined to proce- ment is of sufficient importance to the pu- of the County Treasury, and such method RESOLVED and determined to proce- as this Board may deem reasonable and j and the balance, if any, be paid out of the sufficient importance to cause all compen- such compensation and damages as may b it is hereby determined that said proposed the accompanying schedule setting forth of such compensation and damages to be j	me on to be heard on ead in open session, t or welfare and offere red said report and a nty Commissioners do with said improve of payment of compe- eed with said improve ust be paid by the la e County Treasury, it sation and damages t the adjudged against th improvement be aba the names of such b paid by the owner, or	the Board proceeded and either for or again and either for or again and the testimony offer of find said improvem vement, it being the upensation and damages ement only upon the andowners owning la t being the opinion of to be paid from the andoned. It is further andoned. It is further and landowners, owners, of each pare	plat and detailed and accurate descriptions as filed by the Col- with the hearing of testimony bearing upon the necessity of the last going forward with the proposed impovement by interested ered, and all the facts and conditions pertaining to said matter; t then will serve the public convenience and welfare; and be it furth to opinion of this Board of County Commissioners that the impr ages on account thereof to be paid to the persons entitled thereto is hereby ordered; and be it further to condition that the compensation and damages or such part the ends within the vicinity who will be benefited by the improvem of this Board of County Commissioners that the improvem f this Board of County Commissioners that the improvement is no county Treasury. On failure of such benefited landowners to approved that there be included in this order and made a part he of a pertinent description of such land and a statement of the amo
WHERSAS, This day this matter can Engineer, and said report having been re- improvement for the public convenience is and WHEREAS, Said Board has consider fore, be it RESOLVED, That said Board of Cour- RESOLVED and determined to pro- ment is of sufficient importance to the pu- of the County Treasury, and such method RESOLVED and determined to pro- as this Board may deem reasonable and j and the balance, if any, be paid out of the sufficient importance to cause all compen- such compensation and damages as may b t is hereby determined that said proposed the accompanying schedule setting forth of such compensation and damages to be j RESOLVED, That said improvement County Engineer be and the same is herefu-	me on to be heard on ead in open session, t or welfare and offere red said report and a nty Commissioners do blic to cause the com of payment of competed with said improve out be paid by the la e County Treasury, it sation and damages t the adjudged against th improvement be aba the names of such b paid by the owner, or as set forth and defin	the Board proceeded and either for or again and either for or again and the testimony offer of find said improvem vement, it being the appensation and damages ement only upon the andowners owning la the being the opinion of the being the being th	plat and detailed and accurate descriptions as filed by the Con- with the hearing of testimony bearing upon the necessity of the ast going forward with the proposed impovement by interested ered, and all the facts and conditions pertaining to said matter; t ment will serve the public convenience and welfare; and be it furth a opinion of this Board of County Commissioners that the impr ages on account thereof to be paid to the persons entitled thereto is hereby ordered; and be it further e condition that the compensation and damages or such part the ends within the vicinity who will be benefited by the improvement f this Board of County Commissioners that the improvement county Treasury. On failure of such benefited landowners to day of 19 ordered that there be included in this order and made a part he a pertinent description of such land and a statement of the amo cel of such land; and be it further urvey, plat and detailed and accurate descriptions as filed by d
WHERSAS, This day this matter can Engineer, and said report having been re- improvement for the public convenience of sons; and WHEREAS, Said Board has consider fore, be it RESOLVED, That said Board of Cour- RESOLVED and determined to pro- ment is of sufficient importance to the pu- of the County Treasury, and such method RESOLVED and determined to pro- as this Board may deem reasonable and j and the balance, if any, be paid out of the sufficient importance to cause all compen- such compensation and damages as may b it is hereby determined that said proposed the accompanying schedule setting forth of such compensation and damages to be j RESOLVED, That said improvement County Engineer be and the same is hereit eet in width; and be it further RESOLVED and determined to proce	me on to be heard on ead in open session, t or welfare and offere red said report and an nty Commissioners da ceed with said improve ablic to cause the com- of payment of compe- eed with said improve ust be paid by the la e County Treasury, it sation and damages t the adjudged against th limprovement be abaa the names of such be paid by the owner, or as set forth and defin- by granted and said re- ced with said improve	the Board proceeded and either for or again and either for or again and the testimony offer of find said improvem vement, it being the opensation and damages ement only upon the andowners owning la the being the opinion of the be paid from the andoned. It is further andoned. It is further andoned. It is further andoned. It is further andoned. It is further and from the and is hereby ordered and is hereby ordered and the same	plat and detailed and accurate descriptions as filed by the Co- with the hearing of testimony bearing upon the necessity of the ast going forward with the proposed impovement by interested ered, and all the facts and conditions pertaining to said matter; t ment will serve the public convenience and welfare; and be it furth to opinion of this Board of County Commissioners that the impr ages on account thereof to be paid to the persons entitled thereto is hereby ordered; and be it further to condition that the compensation and damages or such part the mass within the vicinity who will be benefited by the improvem f this Board of County Commissioners that the improve f this Board of County Commissioners that the improve f this detailed of County Commissioners that the improve f this order and performed for the performance of such benefited landowners to f ordered that there be included in this order and made a part he mass a pertinent description of such land and a statement of the and cel of such land; and be it further urvey, plat and detailed and accurate descriptions as filed by d is hereby granted and said road is ordered
WHERSAS, This day this matter can Engineer, and said report having been re- improvement for the public convenience sons; and WHEREAS, Said Board has consider fore, be it RESOLVED, That said Board of Cour- RESOLVED and determined to proce- ment is of sufficient importance to the pu- of the County Treasury, and such method RESOLVED and determined to proce- as this Board may deem reasonable and j and the balance, if any, be paid out of the sufficient importance to cause all compen- such compensation and damages as may b it is hereby determined that said proposed the accompanying schedule setting forth of such compensation and damages to be j RESOLVED, That said improvement County Engineer be and the same is hereit eet in width; and be it further RESOLVED and determined to proce	me on to be heard on ead in open session, t or welfare and offere red said report and a nty Commissioners da ceed with said improve ablic to cause the com of payment of compet- eed with said improve out be paid by the la e County Treasury, it sation and damages t the adjudged against th improvement be aba the names of such b paid by the owner, or as set forth and defin by granted and said re- ced with said improve	the Board proceeded and either for or again and either for or again and the testimony offer of find said improvem vement, it being the upensation and damages ement only upon the andowners owning la the being the opinion of the be paid from the andoned. It is further beenefited landowners, rowners, of each part and is hereby ordered ement and the same feet in the are require, and it is	plat and detailed and accurate descriptions as filed by the Con- with the hearing of testimony bearing upon the necessity of the ast going forward with the proposed impovement by interested ered, and all the facts and conditions pertaining to said matter; t ment will serve the public convenience and welfare; and be it furth a opinion of this Board of County Commissioners that the impr ages on account thereof to be paid to the persons entitled thereto is hereby ordered; and be it further e condition that the compensation and damages or such part the ends within the vicinity who will be benefited by the improvement f this Board of County Commissioners that the improvement county Treasury. On failure of such benefited landowners to day of 19 ordered that there be included in this order and made a part he a pertinent description of such land and a statement of the amo cel of such land; and be it further urvey, plat and detailed and accurate descriptions as filed by d
WHERSAS, This day this matter can Engineer, and said report having been re- improvement for the public convenience of sons; and WHEREAS, Said Board has consider fore, be it RESOLVED, That said Board of Cour- RESOLVED and determined to proce- ment is of sufficient importance to the pu- of the County Treasury, and such method RESOLVED and determined to proce- as this Board may deem reasonable and j and the balance, if any, be paid out of the sufficient importance to cause all compen- such compensation and damages as may be t is hereby determined that said proposed the accompanying schedule setting forth of such compensation and damages to be j RESOLVED, That said improvement County Engineer be and the same is hered feet in width; and be it further RESOLVED and determined to proce	me on to be heard on ead in open session, t or welfare and offere red said report and an nty Commissioners do ceed with said improve of payment of compe- eed with said improve ust be paid by the la e County Treasury, it sation and damages t the adjudged against th limprovement be aba the names of such be paid by the owner, or as set forth and defin by granted and said re- eed with said improve convenience and welfe our Journal;	the Board proceeded and either for or again and either for or again and the testimony offer of find said improvem vement, it being the apensation and damages ement only upon the andowners owning lat the being the opinion of the be paid from the andoned. It is further benefited landowners, rowners, of each part and in said report, su coad is hereby ordered ement and the same feet in the are require, and it is	plat and detailed and accurate descriptions as filed by the Conwith the hearing of testimony bearing upon the necessity of the ast going forward with the proposed impovement by interested ared, and all the facts and conditions pertaining to said matter; the ent will serve the public convenience and welfare; and be it further opinion of this Board of County Commissioners that the improves on account thereof to be paid to the persons entitled theretor is hereby ordered; and be it further e condition that the compensation and damages or such part the mode within the vicinity who will be benefited by the improvement is not County Treasury. On failure of such benefited landowners to a pertinent description of such land and a statement of the amode cel of such land; and be it further urvey, plat and detailed and accurate descriptions as filed by a statement of the amode the statement and said road is ordered description of s sech benefited description of s hereby ordered that an accurate and detailed description of s sech benefited description of s sech and a changes in the route is hereby ordered that an accurate and detailed description of s sech and changes in the route is hereby ordered that an accurate and detailed description of sech and celled descri

125

and be it further

RESOLVED, That the County Engineer be and he is hereby directed to cause a record of the proceedings, including the survey and plat and accurate and detailed description of said proposed improvement, to be forthwith entered in the proper road records of said County; and be it further

RESOLVED, That notice of the time and place of such hearing be given by the County Engineer or his Deputy or Assistant, and the Clerk of this Board, as required by law; and be it further

RESOLVED, That this cause be and the same is hereby continued to said date above fixed.

Mr resulted as follo	seconded the Resolution and the roll being called upon its adoption the vote ws:
	Mr,
	Mr,
	Mr,
Adopted th	е, 19, 19

RESOLUTION—AWARDING COMPENSATION AND DAMAGES		
IN THE MATTER OF THE	Office of County Commissioners,	
	Belmont County, Ohio.	
Public Road.		
	м м	
The Board of County Commissioners of Belmont County, Ohio, met in	sessi	
on the, 19, at	the office of	
vith the following members present:		
Mrmoved	l the adoption of the following Resolution:	
Mr		
	andowners through or upon whose lands said improvement is locate	
WHERSAS, This day the matter of award of compensation and damages to i	landowners through or upon whose lands said improvement is locate hearing has been given to all such owners as provided by law and o	
WHERSAS, This day the matter of award of compensation and damages to l ame on to be heard, and the Board finds that notice of the time and place of this	landowners through or upon whose lands said improvement is locate hearing has been given to all such owners as provided by law and o	
WHERSAS, This day the matter of award of compensation and damages to i name on to be heard, and the Board finds that notice of the time and place of this ormer order and the Board has heard all applications for compensation and dam	landowners through or upon whose lands said improvement is locate hearing has been given to all such owners as provided by law and o bages filed herein, and considered all claims of minors and those und	
WHERSAS, This day the matter of award of compensation and damages to it name on to be heard, and the Board finds that notice of the time and place of this ormer order and the Board has heard all applications for compensation and dam egal disabilities; therefore, be it	landowners through or upon whose lands said improvement is locate hearing has been given to all such owners as provided by law and o bages filed herein, and considered all claims of minors and those und	
WHERSAS, This day the matter of award of compensation and damages to a name on to be heard, and the Board finds that notice of the time and place of this ormer order and the Board has heard all applications for compensation and dam egal disabilities; therefore, be it RESOLVED, That we do find and allow compensation and damages, in amo	landowners through or upon whose lands said improvement is locate hearing has been given to all such owners as provided by law and o bages filed herein, and considered all claims of minors and those und	
WHERSAS, This day the matter of award of compensation and damages to a ame on to be heard, and the Board finds that notice of the time and place of this ormer order and the Board has heard all applications for compensation and dam egal disabilities; therefore, be it RESOLVED, That we do find and allow compensation and damages, in amo	landowners through or upon whose lands said improvement is locate hearing has been given to all such owners as provided by law and o bages filed herein, and considered all claims of minors and those und	
WHERSAS, This day the matter of award of compensation and damages to a ame on to be heard, and the Board finds that notice of the time and place of this ormer order and the Board has heard all applications for compensation and dam egal disabilities; therefore, be it RESOLVED, That we do find and allow compensation and damages, in amo	landowners through or upon whose lands said improvement is locate hearing has been given to all such owners as provided by law and o bages filed herein, and considered all claims of minors and those und	
WHERSAS, This day the matter of award of compensation and damages to a ame on to be heard, and the Board finds that notice of the time and place of this ormer order and the Board has heard all applications for compensation and dam egal disabilities; therefore, be it RESOLVED, That we do find and allow compensation and damages, in amo	landowners through or upon whose lands said improvement is locate hearing has been given to all such owners as provided by law and o bages filed herein, and considered all claims of minors and those und	
WHERSAS, This day the matter of award of compensation and damages to a ame on to be heard, and the Board finds that notice of the time and place of this ormer order and the Board has heard all applications for compensation and dam gal disabilities; therefore, be it RESOLVED, That we do find and allow compensation and damages, in amo	landowners through or upon whose lands said improvement is locate hearing has been given to all such owners as provided by law and o bages filed herein, and considered all claims of minors and those und	
WHERSAS, This day the matter of award of compensation and damages to a ame on to be heard, and the Board finds that notice of the time and place of this ormer order and the Board has heard all applications for compensation and dam egal disabilities; therefore, be it RESOLVED, That we do find and allow compensation and damages, in amo	landowners through or upon whose lands said improvement is locate hearing has been given to all such owners as provided by law and o bages filed herein, and considered all claims of minors and those und	
WHERSAS, This day the matter of award of compensation and damages to a name on to be heard, and the Board finds that notice of the time and place of this ormer order and the Board has heard all applications for compensation and dam egal disabilities; therefore, be it RESOLVED, That we do find and allow compensation and damages, in amo	landowners through or upon whose lands said improvement is locate hearing has been given to all such owners as provided by law and o bages filed herein, and considered all claims of minors and those und	

126



resulted as follows:

Mr.....,

Mr.....,

Mr.....,