ROAD PETITION

Wm. Lilienthal & Sons. Cambridge, O.-25003

For the	Vacation	of a	Road in	Pease	_ To	wnship,
Improvement	No490	Petitioned for by	Wilson S. Adams		and	Others.
TO THE BOAL	RD OF COMMISSI	ONERS OF BELMONT CO	OUNTY, OHIO:			

The undersigned petitioners resident freeholders of said County, residing in the vicinity of the proposed improvement hereinafter described, respectfully represent that the public convenience requires the <u>Vacation</u>

the proper proceedings for said improvement, to-wit: Beginning at the residence of Wilson Adams and extending in a Southwesterly direction through the lands of Harry Koch and Wilson Adams, a distance of approximately 1/4 mile, more or less.

Dated this_____24____day of______Sept._____A. D. 19_45

PETITIONER'S NAMES	PETITIONER'S NAMES	PETITIONER'S NAMES
Wilson S. Adams	Mrs. Wilson Adams	Mrs. Lottie E. Koch
Mr. Harry H. Koch	Holly Sayre	Lillian Sayre
Donald C. Ward	Inez Ward	Clarence C. Martin
Eleanor J. Martin	J. A. Mauch	Edith Mauch

KNOW ALL MEN BY THESE PRESENTS:				
That we, and and				
are held and firmly bound unto the State of Ohio, for the use of Belmont County, in the penal sum of				
Dollars, to the payment of				
which well and truly to be made, we do hereby jointly and severally bind ourselves, our heirs, executors and admin-				
istrators.				
Signed by us and dated atday of				
A. D. 19				
The conditions of the above obligation are such, that WHEREAS, application has been made by				
and others to the Board of Commissioners of the said				
Belmont County, for theof a public road, on briefly the following line, to-wit:				

	St. Clairsville, Ohio, Sept. 27 1945
The Board of Commissioners of Belmont County, Ohio	, met this day insession,
present,,,,	, andCommissioners,
andE. E. Taylor	, Auditor and Secretary of the Board, and it appearing that
Wilson S.,Adams	and others, have filed a petition in the office of the Com-
missioners of the County, on the <u>27</u> day of	Sept19_45 for the
Vacation	of a
public road, along the following route, to-wit: Beginning	(see previous page)

Wm. Lilienthal & Sons, Cambridge, O.

the same was this day considered by the Commissioners, and it appearing that said petition is regular and in conformity Wilson S. Adams _____has filed herein a bond as to law, and that the said_____ required by law It is ordered that the_____ day of ______ day of ______ o'clock_____M., be fixed as a date to view the same, at which date they will meet at _____ commencing point and go over the route of said proposed road. (EST) They also fixed the ____25 ____day of ______0ct. ____1945 ___, at 10:000° clock .____M., as the date for final hearing at the office of the County Commissioners at which time it will be considered whether said improvement will be granted, and if granted, a time fixed for hearing claims for compensation and damages. It is further ordered, that notice of the time and place of both such view and hearing be given by publication once a week for three consecutive weeks in the______Belmont Chronicle______a newspaper published and having a general circulation in the County of Belmont. Reasbeck_____ Attest: _____West______ E. E. Taylor County Auditor. <u>Hays</u> Commissioners of Belmont County.

	St. Clairsville	, Ohio,19
The Board of Commissioners of Belmont County, Ohio, met	this day in	session,
present,,,	, and .	Commissioners,
and	-, Auditor and	Secretary of the Board and it appearing




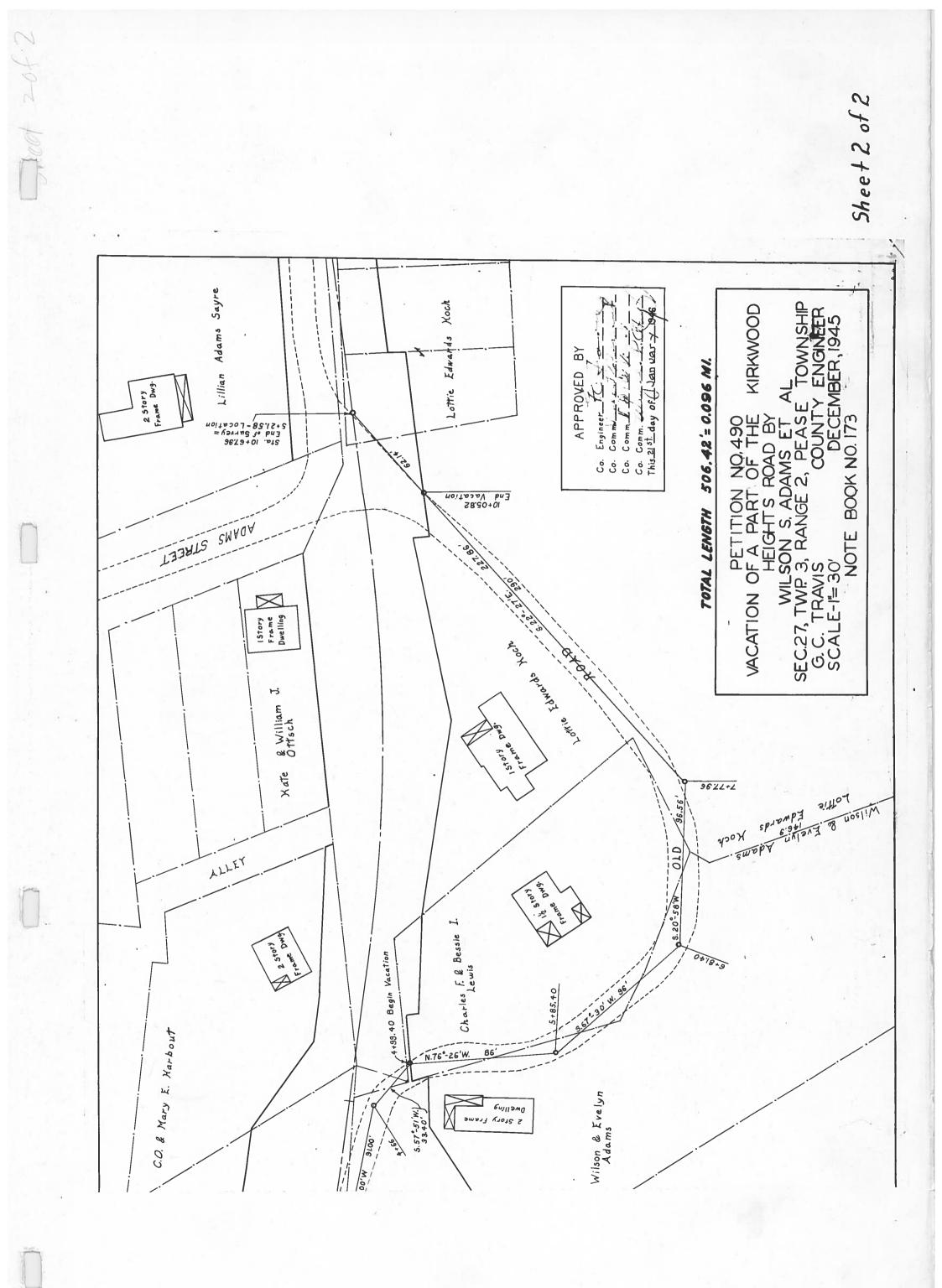
Wm, Lilienthal & Sons, Cambridge, 025003C			
	St. Clairsvi	lle, Ohio,0ct. 18	
The Board of Commissioners of Belmont (County, Ohio, met this day in	Special	session,
presentReasbeck,			
andE. E. Taylor			
in the matter of theVacation			
an			
having been given of the time and place of me			
and others, in			
general circulation in said county required by			
18day of19			
the route of said proposed road improvement,			
it is ordered that the County Surveyor make			
before theday of			
report his opinion either for or against the g			
of the estimated compensation and damages d			
proposed improvement is established. Such re			
less than thirty feet			
	and also recommend any chan	Set in the improvement	,
ment, should be made.	Reas	beck	
Attest: <u>E. E. Taylor</u>			
Coun	ty Auditor		
*		3	Commissioners.
SUR	VEYOR'S REPORT ON ROAD		
	Surve	yor's Office, Belmont C	ounty,
To the Board of Commissioners of Belmont Cour	nty, Ohio: St. Clairsv	ille, Ohio, Dec. 31, 1	_94519
Pursuant to your order datedOct	. 1819_45,	I make my report to y	ou as follows, in the
matter of theVacation	of the public road petitione	d for by <u>Wilson S. Ada</u>	ams
an	the medetion chould be	granted because due to	a relocation,
1. My opinion is <u>that</u> that portion of said road as described below which in my judgment should be made, to-wit :		rovement but with the traveling public.	following changes;
2. The widith should be <u>30</u>	_feet		
3. Estimated compensation and damage	s, due each person, firm or cor	poration (with a * befo	re the name of each
minor or other person under disability), to-wit:			
NAME	AMOUNT (Written Out)		AMOUNT (In Figures)


Situated in Sec. 27, Township 3, Range 2, Pease Township- Beginning for the survey at station 0/ 00- station 13/ 89. 41 of a relocation survey made by the County Eng. in 1942, from said station 0/ 00 a stone on the southwest corner of section 27, Township 3, Range 2, bears S.50deg. 34' W. 4040.77; thence S. 32 deg. 39' W. 157.00' to station 1 / 57; thence S. 38 deg. 06' W. 45.92' to station 2 / 02.92 which is the right of way line and the beginning of said vacation; thence through the lands of John C. Frater S.38 deg. Wr 06' W. 80.08' to station 2 / 83.00; thence therewith S.5 deg. 42' W. 31. 16' to the Wilson and EVELYN ADAMS property line and right of way line and end of said vacation at station 3 / 14.16; thence S. 5 deg. 42' W. 60.84' to station 3 / 75 in the property line between Scott & Hadsell, Inc. and Wilson and Evelyn Adams; thence S. 31 deg. 00' W. 91.00' to station 4 / 66.00; thence through the lands of Wilson and Evelyn Adams and Charles F. and Bessie I Lewis N. 76 deg. 26' W. 86.00' to station 5 / 85.40; thence therewith S. 67 deg. 30' W. 96.00' to station 6 / 81.40; thence through the lands of Milson and Evelyn Adams, Gharles F. and Bessie I. Lewis and Lottie Edwards Koch S. 20 deg. 58' W. 96.56' to station 7 / 77.96; thence through the lands of Lottie Koch S. 22 deg. 27' E. 62.14' to station 10 / 67.96-- station 5 / 21.58 of the e relocation at station 10 / 05.82; thence S. 22 deg. 27' E. 62.14' to station 10 / 67.96-- station 5 / 21.58 of the e

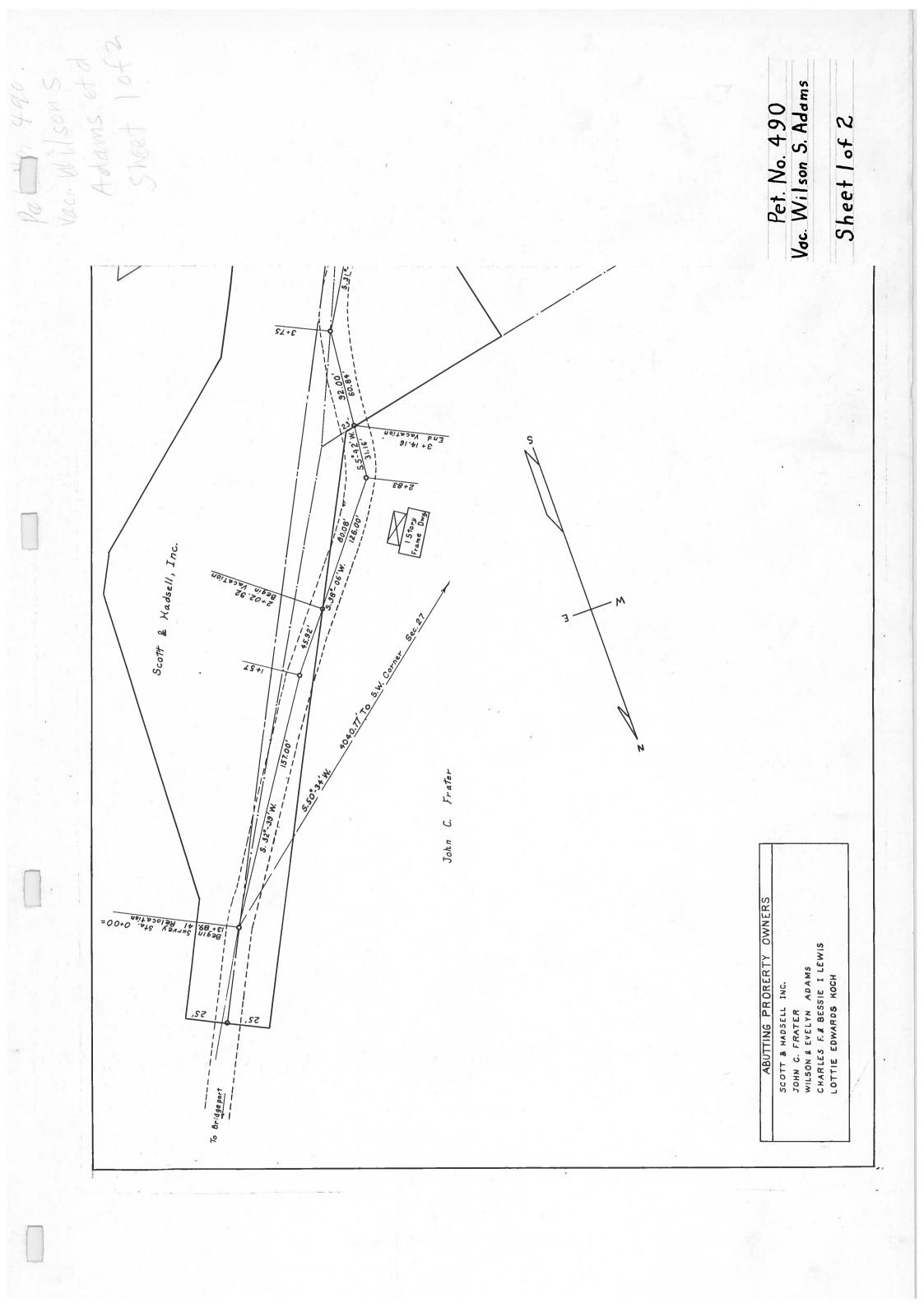
My plat and survey is also attached hereto.


Respectfully submitted,











Wm. Lilienthal & Sons. Cambridge. 025003D	
Plat of theof a public road in	PeaseTownship.
Range2 Township3 Section27	
Range Ton Ising Soone	
	St. Clairsville, Ohio,Feb. 1419_46_
The Board of Commissioners of Belmont County, Ohio, m	net this day inSpecialsession,
presentReasbeck,,,	, andWest Commissioners
andE. E. Taylor, Au	iditor and Secretary of the Board, and it appearing that
in the matter of thevacationof t	the public road petitioned for by <u>Wilson S. Adams</u>
and others, the same came	on to be heard for final hearing in the matter of granting
said improvement, on this_ <u>l4</u> day of Feb	
as provided by law, and the former orders made herein, and af	fter having made a view of said proposed road improve-
ment, and having had the report of the Surveyor read, and	heard the protests for and against the same, find that
said improvement willserve the public convenienc	ce and welfare and improvement isgranted,
and the same is hereby ordered	
8	
and theday of, a	ato'clockM., is fixed as the date for
hearing claims for compensation and damages.	
And it is further ordered that the Auditor cause notice in	writing to be given to the owners through or upon whose

.

8

 Iands said improvement is established, and this matter is adjourned to said date.

 Attest:

			Reasbeck
E	. E. Taylor		West
		County Auditor.	Hays
. *			

Commissioners.

227



	St. Clairsville, Ohio,	19
The Board of Commissioners of Belmont County, Ohio,		
present,,		
and, A		
in the matter of theof		
and others		
having given notice in writing ofintention	n to appeal from	
it is ordered that the amount ofappeal bond, the s		
being, fixed at \$		
the Auditor is to make a transcript of the procedure herein, and	file the same in the Probate Court of the	his County.
Attest:		
County Auditor.		
		Commissioners.
In the Matter of theof a		
Public Road, Improvement No	AS TO FILING APPEAL B	OND
Petitioned for by		
and others.		
	appeals from an order of the Count	y Commissioners of
Belmont County, made at the	session, 19,	
of said public road, and has this day filedappeal bond		

County Auditor.

i i m

		St. Clairsville	, Ohio, <i>Feb</i>	<u>141946</u>
The Board of Commissioners of	of Belmont County, C	Dhio, met this day in	<u>Special</u>	session,
present ReasbecK				
and <u>E.E. Taylor</u>		, Auditor and Secretar	y of the Board, a	nd it appearing that
in the matter of theYacati	0 N	of the public road,	Improvement No.	petitioned
for by Wilson S. Ada	<u>m 3</u>	and others, this da	y this cause came	on for hearing in the
matter of award of compensation a	nd damages to adjoir	ning landowners and the	Commissioners fir	nd that notice of the
time and place of this hearing has be	een given to all the o	wners of land taken for s	uch improvement	or abutting thereon,
as provided by law, and the former	orders herein. That	t after hearing all applic	ations for compe	nsation and damages
filed herein, and considering all claim	ns of minors and those	e under disabilities, in the	e judgment of the	Commissioners there
is awarded and due to the following	persons the sums resp	pectively opposite their n	ames.	
	Compensation	\$	Damages	\$
		\$	Damages	\$
	Compensation	\$	Damages	\$
	Compensation	\$	Damages	\$P
	Compensation	\$	Damages	\$
	Compensation	\$	Damages	\$
The Commissioners further fin	nd and are of the opi	nion that said improvem	ent is	of sufficient
importance to the public for all of t	he Compensation and	Damages to be paid from	n the County Trea	sury.
				·

Wm Lilienthal & Sons, Cambridge, 0.-2500

It is further ordered that a record of the proceedings and the plat and survey be entered upon the road records of this County.

It is further ordered that upon the compensation and award being paid to the owners as above herein ordered, that the public road described as follows:

(COMM. JOURNE +31) P. 265 be That said Road be useation as designated on file berein Established <u>______Feb.14,1946</u> West Attest: ~ r T .l.o Ranhard

