Wm. Lillenthal & Sons, Cambridge, O.-89964-A

SP Contractor

VACATION OF CERTAIN STREETS & Alleys IN WEBB HEIGHTS

	, Ohio,,
o the Hono	rable Board of County Commissioners of Belmont County, Ohio:
The und	ersigned petitioners, freeholders of said County residing in the vicinity of the proposed improvement hereinafter described, resp
present tha	t the public convenience and welfare require the
	a Public Road on the line hereinafter described, an
plication to	o you to institute and order proper proceedings in the premises, for
ch road, th	e same not being a road on the State Highway System.
The foll	owing is the general route and termini of said road:
Beginnir	ng at
	594
	Commissioner's Journal, Belmont County October 20, 1967 Session
	In the Matter of Vacating Cortain Streets and Alleys in Webb Heights, Mead Township. WHEREAS, the streets in Webb Heights known as a part of Spencer Street, Alley A, and Alley C, Mead Township, Section 32, Township 2, Range 2, have been abandoned and not used for a period of 21 years; and WHEREAS, the Commissioners are satisfied that these streets have been abandoned and not used for a period of 21 years; and
	WHEREAS, the following petition for vacation of such streets by the abutting landowners and Township Trustees has been filed with the Board:
	PUBLIC ROAD PETITION
	Shadyside, Ohio, Sept. 16, 1967
	To the Honorable Board of County Commissioners of Belmont County, Ohio: The undersigned petitioners, freeholders of said County residing in the vicinity of the proposed improvement hereinafter described, respectfully represent that the public convenience and welfare require the vacation of the remaining unused two alleys and a street in the plat of Webb Heights, and make application to you to institute and order proper proceedings in the premises, for vacating such alleys and street, the same not being a road on the State Highway System.
	The following is the general route and termini of said road:
	Being all of Spencer Street except that portion along the Southerly side of Lot 4; all of Alley C and all of that portion of Alley A which was not previously vacated in proceedings as recorded in Road Record Volume 13, page 13, and being alleys and street as shown on the plat of Webb Heights, which is recorded in Vllume 8, page 28, of the Belmont County Record of Plats.
Dated to	Said alleys and street are in Section 32, Township 2, Range 2, Mead Township, Belmont County Ohio.
	The petitioners further request that proceedings be had under Section 5553.042, Ohio Revised Code (as amended) and in respect of Ohio Attorney General Opinion Number 66-065 in 1966, in that such being vacated hereby, has not been used during the preceding twenty-one

W. M. Johnson Village of Shadyside, Mead Twp. 88 Irene Hocker . Frank Hocker, Jr. 11 Warner Carter 11 Frances Carter 11 Russell Whitlatch, Trustee P. M. Keyser, Trustee 11 88 Malcolm McMillen, Trustee


THEREFORE, on motion of Mr. Dorsey, seconded by Mr. Loy, said street and alleys are hereby vacated in accordance with Section 5553.042 of the Revised Code of Ohio.

Upon roll call the vote was as follows:

years.

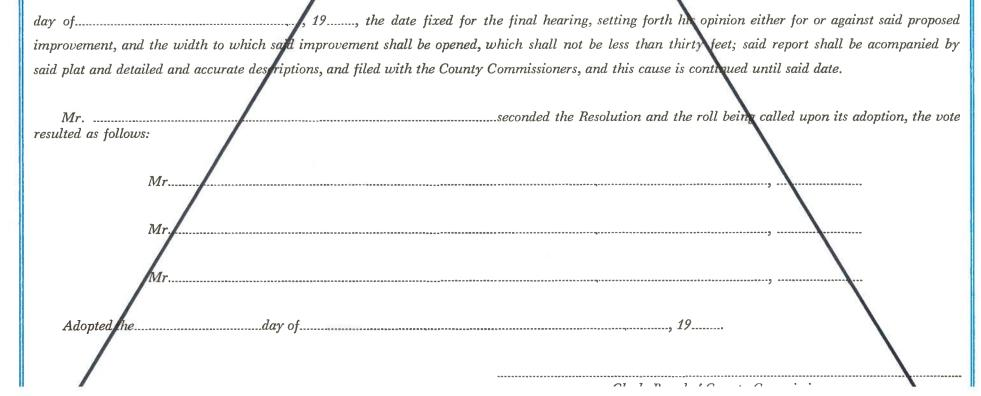
Mr. Blake	YES
Mr. Loy	YES
Mr. Dorsey	YES

m. Lilienthal & Sons, Cambridge, O89964-B SP	
RESOLUTION—FIXING TIME AND PLACE ON NOTICE THEREOF ON PU	
IN THE MATTER OF THE	Office of County Commissioners, Belmont County, Ohio
Public Road.	
itioned for by, and others.	
The Board of County Commissioners of Belmont County, Ohio, met in	
he, 19 In the following members present.	, at the office of
drm	oved the adoption of the following Resolution:
	unty residing in the vicinity of the proposed improvement has been pre-
	unty residing in the vicinity of the proposed improvement has been pre-
ed to this Board of County Commissioners requesting said Roard to	unty residing in the vicinity of the proposed improvement has been pre-
ed to this Board of County Commissioners requesting said Roard to	unty residing in the vicinity of the proposed improvement has been pre-
ed to this Board of County Commissioners requesting said Board to	unty residing in the vicinity of the proposed improvement has been pre- cribel therein; therefore, be it , 19, ato'clockM., be fixed as the date when
ed to this Board of County Commissioners requesting said Board to	unty residing in the vicinity of the proposed improvement has been pre- cribel therein; therefore, be it , 19, at



VACA	TION OF CERTAIN STREETS AND Alleys IN WEBB Heights
	Wm. Lilienthal & Sons, Cambridge, O89964-C SP
	RESOLUTION—UPON VIEW OF PROPOSED IMPROVEMENT ORDER TO COUNTY ENGINEER
	IN THE MATTER OF THE Office of County Commissioners,
	Belmont County, Ohio Public Road. The Board of County Commissioners of Belmont County, Ohio, met in. on the
	Mr

RESOLVED, That the said County Engineer be and he is hereby directed to make a report in writing to this Board, on or before the

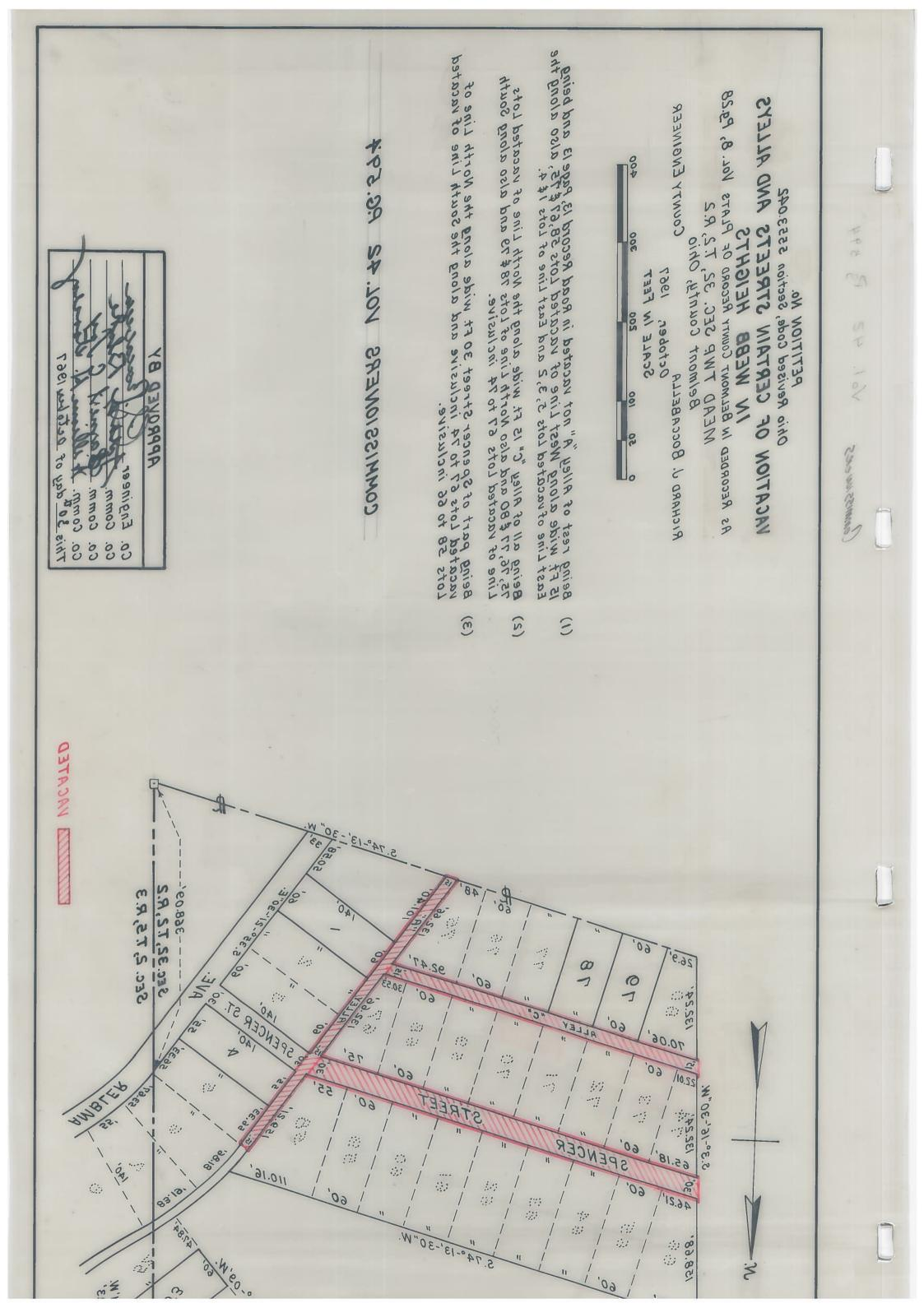


REPORT OF CO	OUNTY ENGINEER
IN THE MATTER OF THE	County Engineer's Office,
	Belmont County, Ohio
	, 19
Public Road.	
o the Board of County Commissioners of Belmont County, Ohio:	
	, 19, proceeded on the
	accurate survey and plat of the Public Road proposed to be improved, and
spectfully submits the following report:	
In the opinion of the undersigned the proposed improvement should	be granted.
The width to which said improvement should be opened is	feet.
An accurate survey and plat, and an accurate and detailed descript	tion of each tract of land which the undersigned County Engineer believes will
e necessary to be taken in the event the proposed improvement be made,	together with the name of each owner, accompany this report and are made
part hereof.	
An accurate and detailed description of the proposed improvement a	lescribing therein the center line and right of way lines follows:
	X



Commosiurees Vol. 42 3 594	PETITION No. Drin Revised Code, Section 5553.042 Ohio Revised Code, Section 5553.042 VACATION OF CERTAIN STREETS AND ALLEYS NACATION OF CERTAIN STREETS AND ALLEYS NN WEBB HEIGHTS NN WEBB HEIGHTS As Recorded in Belmont Country Records OF PLATS Vol. 8, Pg.28 Definition Definition Richard J. BoccaBella County, Ohio Richard J. BoccaBella Connty, Ohio Richard J. BoccaBella Connty, Ohio Beimont County, Ohio County former	(1) Being rest of Alley "A" not vacated in Road Record 13, Page 13 and being 15 FF. wide along West Line of vacated Lots 58,67 \$75, also along the East Line of vacated Lots 5, 3,2 and East Line of Lots 1\$4.	(2) Being all of Alley "C" 15 Ft. wide along the North Line of vacated Lots 75, 76, 77 & 80 and also North Line of Lots 78 & 79 and also along South Line of vacated Lots 67 to 74 inclusive.	(3) Being part of Spencer Street 30 Ft. wide along the North Line of vacated Lots 67 to 74 inclusive and along the South Line of vacated Lots 58 to 66 inclusive.	COMMISSIONERS VOL. 42 P.G. 544	Co. Comm. Co. Comm. Co. Comm. Co. Comm. Dis 30 day of October 1967
						ED
				48 ⁷ 15 00 10 10	74°-13'-30" W. 	-368.09' 7






ERTAIN STREETS AND Alleys IN WEBB HEIGHTS ACATION Wm. Lilienthal & Sons, Cambridge, O.-89964-E SP **RESOLUTION—GRANTING PROPOSED IMPROVEMENT** ORDERING RECORD, ETC. IN THE MATTER OF THE Office of County Commissioners, **Belmont County, Ohio** Public Road. The Board of County Commissioners of Belmont County, Ohio, met in..... session on the, 19...., at the office of with the following members present: *Mr*.moved the adoption of the following Resolution: WHEREAS, This day this matter came on to be heard on the report, survey, plat and detailed and accurate description as filed by the County Engineer, and said report having been read in open session, the Board proceeded with the hearing of testimony bearing upon the necessity of the said improvement for the public convenience or welfare and offered either for or against going forward with the proposed improvement by interested persons; and WHEREAS, Said Board has considered said report and all the testimony offered, and all the facts and conditions pertaining to said matter; there fore, be it RESOLVED, That said Board of County Commissioners do find said improvement will serve the public convenience and welfare; and be it further RESOLVED and determined to proceed with said improvement only upon the condition that the compensation and damages or such part thereof description of such land and a statement of the amount of such compensation and damages to be paid by the owner, or owners, of each parcel of such land; and be it further RESOLVED and determined to proceed with said improvement only upon the condition that the compensation and damages or such part thereof as this Board may deem reasonable and just be paid by the landowners owning lands within the vicinity who will be benefited by the improvement, and the balance, if any, be paid out of the County Treasury, it being the opinior of this Board of County Commissioners that the improvement is not of sufficient importance to cause all compensation and damages to be pair from the County Treasury. On failure of such benefited landowners to pay such compensation and damages as may be adjudged against them by the ..., day of, day of, 19...., ti is hereby determined that said proposed improvement be abandoned. It is further ordered that there be included in this order and made a part hereof the accompanying schedule setting forth the names of such benefited landowaers, a pertinent description of such land and a statement of the amount of such compensation and damages to be paid by the owner, or owner, of each parcel of such land; and be it further RESOLVED, That said improvement as set forth and defined in faid report, survey, plat and detailed and accurate descriptions as filed by the County Engineer be and the same is hereby granted and said road is hereby ordered feet in width; and be it further RESOLVED and determined to proceed with said improvement and the same is hereby granted and said road is orderedfeet in width, with the following modifications and changes in the route and termini which in our judgment the public convenience and welfare require, and it is hereby wedered that an accurate and detailed description of such modifications and changes be entered on our Journal;

and be it further

RESOLVED, That the County Engineer be and he is hereby directed to cause a record of the proceedings, including the survey and plat and accurate and detailed description of said proposed improvement, to be forthwith entered in the proper road records of said County; and be it further RESOLVED, That the County Engineer proceed to acquire the necessary right-of-way in accordance with Sections 163.01 to 163.32 inclusive, of the Revised Code.



DRSDLUTION-ORDER TO CASE_ROAD Sec. 5563.01 R.C. Office of County Commissioners, MEADTARY CHITAN STREETS MUD Web/S. 11 WEB/S Head. Office of County Commissioners, BRT OF SPENCER STREET, Alley BELMONT A. AND ALLEY C. County Commissioners, BRT OF SPENCER STREET, Alley A A. AND ALLEY C. County Commissioners, The Board of County Commissioners of BELMONT The Board of County Commissioners of BELMONT MR_BLAKE
VACATING CERTIN STREETS IND Remont County, Ohio Webs Indicad Public Road PART OF SPENCER STREET, MILLY Public Road A MD HILEY Public Road The Board of County Commissioners of BELMONT County, Ohio, met County, Ohio, met Market BELGULAR residence of Special) County Commissioners of Market BELMONT County Commissioners of BELMONT County, Ohio, met OCTOBER MEGULAR session on the BELGULAR session on the Street Mr. MR. BLAKE MR. BLAKE MR. DockSEY Mr. DockSEY MHEREAS, At least ten days have elapsed since the final order of the board in the matter of the improvement, and WHEREAS, No person, firm or corporation interested, has effected an appeal from our orders in the matter of the above named improvement, herefore, be it RESOLVED, That it is hereby ordered that the proceedings be recorded as provided by law, and that said road be ' MCATED
MEYS 12 WEBS / MERD TOWNSHIP PART OF SPENCER STREET, Alley A., "AND ALLEY C" The Board of County Commissioners of BELMONT Country Commissioners of BELMONT Country Commissioners of BELMONT Cregular or Special session on the Session on the 30 TH day of OC TOBER (Regular or Special) session on the Session on the 30 TH day of OC TOBER (Regular or Special) session on the MR. BLAKE MR. BLAKE MR. DO RSE V MR.
PART OF SPENCER STREET, Alley HANDALLEYC The Board of County Commissioners ofBELMONTCounty, Ohio, met <u>REGULAR</u> session on the <u>30,744</u> day of <u>OC,76,65,87</u> , 19.66.7 the office of <u>C76,65,87</u> , 19.66.7 the office of <u>C76,65,87</u> , 19.66.7 MR. <u>BLAKE</u> <u>MR. LOY</u> <u>MR. D0,R5,67</u> Mr. <u>D0,R5,67</u> Mr. <u>D0,R5,67</u> Mr. <u>D0,R5,67</u> MR. BLAKE <u>MR. LOY</u> <u>MR. D0,R5,67</u> MR. MARSE <u>MR. LOY</u> <u>MR. D0,R5,67</u> MUEREAS, At least ten days have elapsed since the final order of the board in the matter of this improvement, and WHEREAS, No person, firm or corporation interested, has effected an appeal from our orders in the matter of the above named improvement, refore, be it RESOLVED, That it is hereby ordered that the proceedings be recorded as provided by law, and that said road be <u>VICATED</u> , as order heretofore, made on our journal of the date of <u>OCTO, beer, 30</u> , 1966.7
PART_OF_SPENCER_STREET_ALLEY A AAND_ALLEY_C
The Board of County Commissioners of
RECULAR session on the 30 TH day of OC TOBER ,19.67 (Regular or Special) Image: Community Section CES with the following members present:
(Regular or Special) the office of
MR. BLAKE MR. LOY MR. LOY MR. DORSEY Mr Mr Mr MR DORSEY Mr MR DORSEY MR MR DORSEY MR MIR DORSEY MIR MIR DORSEY MIR MIR MIR MIR MR DORSEY MIR
MR. LOY MR. DORSEY Mr Mr WHEREAS, At least ten days have elapsed since the final order of the board in the matter of this improvement, and WHEREAS, No person, firm or corporation interested, has effected an appeal from our orders in the matter of the above named improvement, refore, be it RESOLVED, That it is hereby ordered that the proceedings be recorded as provided by law, and that said road be ' , as order heretofore, made on our journal of the date of MUTADO
Mr. DORSEY Mr. DORSEY Mr. DORSEY WHEREAS, At least ten days have elapsed since the final order of the board in the matter of this improvement, and WHEREAS, No person, firm or corporation interested, has effected an appeal from our orders in the matter of the above named improvement, refore, be it RESOLVED, That it is hereby ordered that the proceedings be recorded as provided by law, and that said road be , as order heretofore, made on our journal of the date of MITAD
Mr. $DeRSEY$ moved the adoption of the following Resolution: WHEREAS, At least ten days have elapsed since the final order of the board in the matter of this improvement, and WHEREAS, No person, firm or corporation interested, has effected an appeal from our orders in the matter of the above named improvement, refore, be it RESOLVED, That it is hereby ordered that the proceedings be recorded as provided by law, and that said road be $\frac{1}{2000}$, $\frac{1967}{1000}$, multiply of the date of $1000000000000000000000000000000000000$
WHEREAS, At least ten days have elapsed since the final order of the board in the matter of this improvement, and WHEREAS, No person, firm or corporation interested, has effected an appeal from our orders in the matter of the above named improvement, prefore, be it RESOLVED, That it is hereby ordered that the proceedings be recorded as provided by law, and that said road be <u>VACATED</u> , as order heretofore, made on our journal of the date of <u>OCTOBER</u> 30, 1967
WHEREAS, No person, firm or corporation interested, has effected an appeal from our orders in the matter of the above named improvement, erefore, be it RESOLVED, That it is hereby ordered that the proceedings be recorded as provided by law, and that said road be $1 \\ ACATED$, as order heretofore, made on our journal of the date of $ACTOBER$ 30, 1967
refore, be it RESOLVED, That it is hereby ordered that the proceedings be recorded as provided by law, and that said road be $\frac{1/ACATED}{ATED}$, as order heretofore, made on our journal of the date of $\frac{OCTOBER}{DCTOBER}$, 1967
as order heretofore, made on our journal of the date of <u>OCTOBER</u> 30, 1967
nath
nd a copy of this resolution be forwarded to the
M_r $\angle \sigma \checkmark$

resulted as follows:

VE5 Mr. BLAKE YES LOY Mr..... VE5 Mr. DORSEY ______ Adopted the 30TH day of OCTOBER, 1967 Clerk, Board of County Commissioners. Belman, T. Country, Ohio