60 From Hamson County li to Dr. Clairsville, Shipherdstown Butter Unown By Shipherdstown Furnfrike Total length of Survey 7 miles 22400 Perches: Nathan Bundy Surveyor St. Clairsville

Olat of a Survey made fine 23 d 24 25 to 26 1868 for the purpose of improving the County Boad leading from Aflanville to the Harrison County line, Surveyed buckler A. D. 1844 in Belmont County this, Beginning at the South End of Butter Street in Stlaissilee S. M. of Friends Church; thence by following Courses and distances to the said County line Viz: A 80/2 W. 15.95 31 A 13/4°W 4.10 61 A 410 # 65.83 91 N36/ 7 6.73 2 A 40% W 14, 40 32 N 50 E 6.04 62 A 43/10 N 10, 81 92 N33/1. W 20, 53 3 A 26/10 W 20.27 13.42 93 N27/1 20.38 33 11202 15,42 63 A 70°W 4 A10° W 36, 75 34 A24/42 10.95-64 N78/1091 47.14 94 N37% W 52.47 31. 75 5 N20 8 35 139/20 2 11.34 95 N384°N 22.39 15133 65 No2% % 6 N18° W 25.79 36 N 511/4° E 8105 66 N3674°W 6.47 96 A465 W 16.61 7 140 % 24,63 37 1293/108 67 N12/0 % 2,01 50, 55 97 137/1 21.95 8 N28/2 W 41,60 38 N6° 8 28,11 98 N209 3 18.15 2,02 68 A23° 3 9 N 16° W 4.07 39 N 200% 69 N35/2 W 11.88 9. 82 99 827.7 18,19 10 N/4/° & 30.79 40 N 36° M 10 143/2h 20,14 45/38 11 120/ 1 28,20 41 N 62/4° % 15,54 12 N/2° & 33.33 42 N 50/4° W 15108 72 ASS/0% 34,24 13 N6/2° W 32,69 43 N 42° W 21. 70 73 N 65% m 32.02 14 N 21/4° W 18,32 44 N 29/2° W 36,25 74 N52% m 19.13 15 N8 /10 W 21.15 45 N 12%° W 9.94 75 NH5/10 W 46.08 16 N 750 % 12,40 46 N 19/2 m 22.74 76 N27/20% 67.79 17 N85hon 28,07 47 17/108 77 W1107 13.33 18.08 18 A610 m 40.72 48 N19% 8 18.74 78 Nil60% 40.68 19 Ny10 W 28,54 49 11/10 9 19.93 79 N21/10% 43 44 20 1550 1 29. 5% 50 N140 8 20.48 80 N13/22 28,68 21 N47/2 W 13.49 57 N 201/4° 8 16.00 81 N36°W 14.64 22 N35% W 14.59 52 A 21/2 W 10.57 82 N 57/0W 7.87 23 N 50° W 23.73 53 N161/4°W 17.70 83 A614 2 211.00 24 N 11/2 7 115, 58 541601/22 2.01 84 A 75/4 W 10.24 25 N 63 / 2 7 8,05 55 180% h 2.07 85 8 86° W 12.72 26.170% W 57.05 56 N80/2 h 10.35 86 8,86/2 m 27 179/10 8 58,06 57 N 78/2 m 87 889/102 4.32 56.67 98 A510 W 9,27 58 N 531/4 m 4.74 88 N83° m 42.62 29 158 7 29, 45 6.1289. A62/2h 59 N28/2 W 8.09 1. N34/2h 4111 60 N24° m 4.30 90 A450 % 9.80

61 Bamesville and Sumfilte Beginna now County E

Sta Bearings Dist ah of a Survey, Jor a 6la Bear racadamiped Book in Belmont 1 563% 28.28 42 550°358/243642 2 N76° W 11,54 43 8 18 2 24,560 County, This made Lucy 5,64 7th S 16° W 24,24 1866. Beginning at The Central 44 8 8:32 W/6,46 45 819.3' 8 19,34 4 N74-20'W 35,30 & Ohio Rail Road Depot in 5 815% W 57,60 46 874018 8 12,74 Barnesville Tourse by the 6 523°W 6.80 47 N80/48 19.26 following course and distance 7 534% W 41.26 48 530° 2 11,52 Onsvien Barnesville and 8 S52°50 W 24,40 49 5 8% 8 19.70 Sometion to monroe Com 339°10' W 32,5% 50 5580 8 9,06 Sotal lingth of road 10 52820'W 19.92 57 N8926 825,30 11 5 7/4° W 24,64 52 578 41 8 40,40 10 miles 4 169199 12 510°58'W 29.06 53 5 32:18'8 21, 24 13 S2° W 31,46 54 51418 8 58.58 14 8320 2 14.72 55 5358 8 24.72 Nathan Bundy 15 9 53/1 2 37,70 56 5140 8 28,34 16 37521'8 34.84 57 32222 831.28 56 Boor Dier 17 51951' & 64.74 58 51733'W36.3683 5447 W 45.52 Engineer 18 8 4% W 12, 92 59 81248 2 19. 92 84 5 6110W 31. 34 19 510 2 59,12 60 58,50' & 83.90 85 56410'W 13,20 20 5 6° W 41.66 61 SYTh 2 40.10 86 S5853'W12.84 21 57/2 8 19.22 62 55/20 847.04 87 341/2° W 22.40 22 51% W 12,72 63 523/2 8 32,06 88 55622 W 44. 40 23 SITO & 12, 24 64 S 31/2 2 59. 73 89 S 54°W 18, 88 24 866°51' 8 18,62 65 863° 8 30,6490 84210W28.38 25 3 41% 8 17.38 66 3890 8 17.70 91 82616W 22, 40 26 819% 8/28, 22 67 84655 8 10, 30 92 84° W 54, 46 27 8 18/2 E 33,66 68 8 19 % E 74,46 93 520 40 W 17.10 28 5 520' 8 59.64 69 8 4753' 837.64 94 826% W 24.46 29 52°33' & 77.62 70 5 65 8 37.46 95 818° W 36.08 30 S 17/2 E 25,84 71 S 25% & 44, 42 96 32740 W 23,30 31 8 27° 8 55, 10 72 566°55'8 47, 68 97 51812'W 49.04 32 821218 14.04 /3 52810 8 16.32 98 81220 8 8.66 33 53612 8 34,64 74 810 21 W 91,22 99 8 34° 8 15,66 24 541.43 6 43.86 75 3 2.25 W 58.18 101 5 4212 8 41, 32 35 53-358 9,6876 5220 8 25.36 10 525/08 10.92 36 S2225W 16, 5877 8 2°5 W 108.05 113 313/2 12.04 37 S 22/4°W 29.98 78 S 11 "W 12,40104 3 936'W 88.40 38 S 11/10 W 24 42 19 32220 W 52.42/05 81/2 8 20.84 31 851.26 844-96 80 S 71/4° E 9.78 106 8 39. W 12,48 40 556°5 8 25.52 81 556/238, 18107 571°W 14.00 41 S 67 10 8 22 38 82 3535 W 8, 42/ 515, 25W 29.90

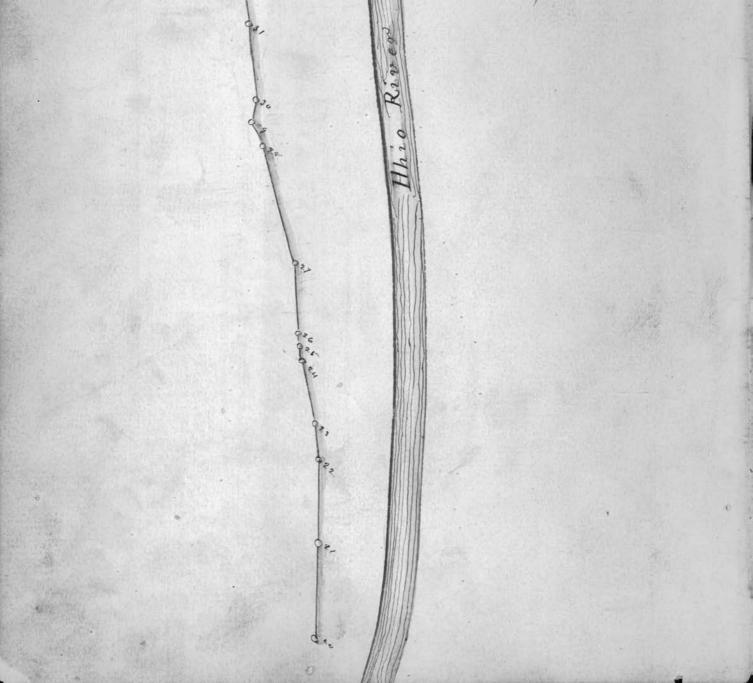
62 Bamesville V Somerton Fumpile Continued County Line

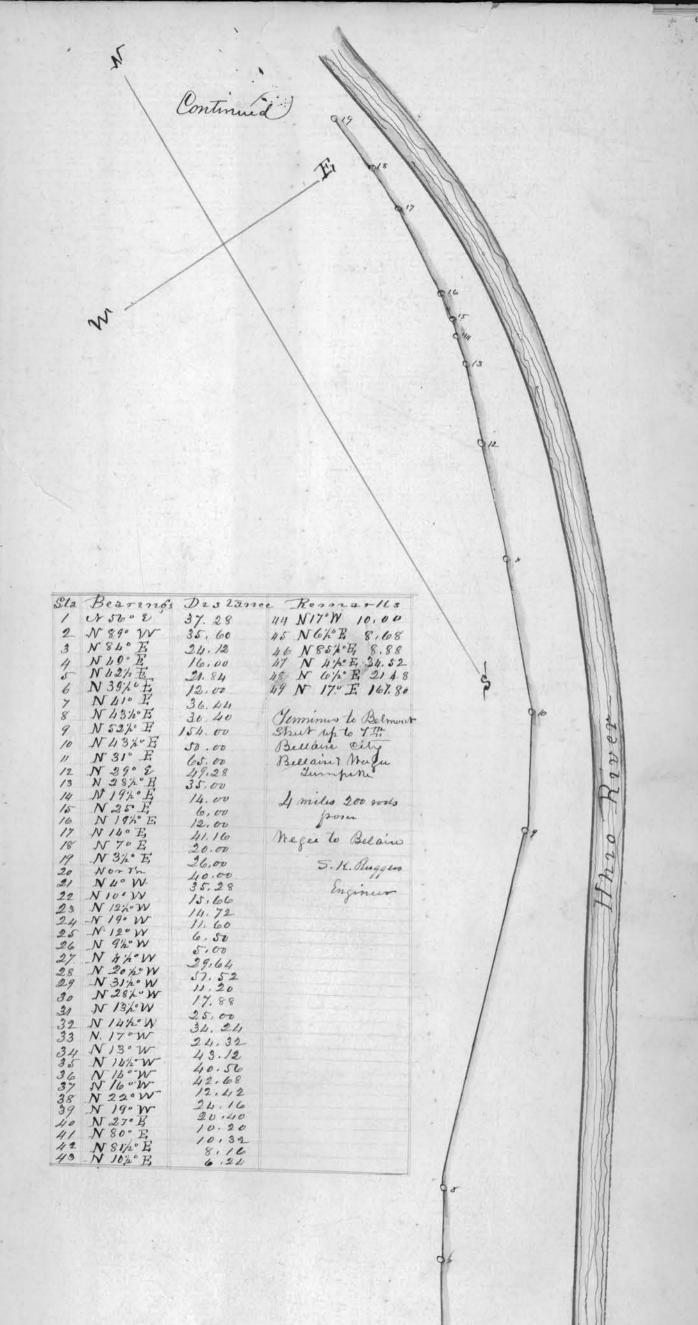
Hendrysburgh Jum pike Hat survey made June 18th 19th 1868 for One purpose of improving the County road leading from Foron of Barnesville Belmont County Ohio by way of A. Hennon's intersecting the National road mar Fidballs; Beginning at the Junation of main and Chestnut Streets in Barnesville; Thence by the following Bearings and Distances to the Total length of Road of miles and 136,73 perches Nathan Bundy

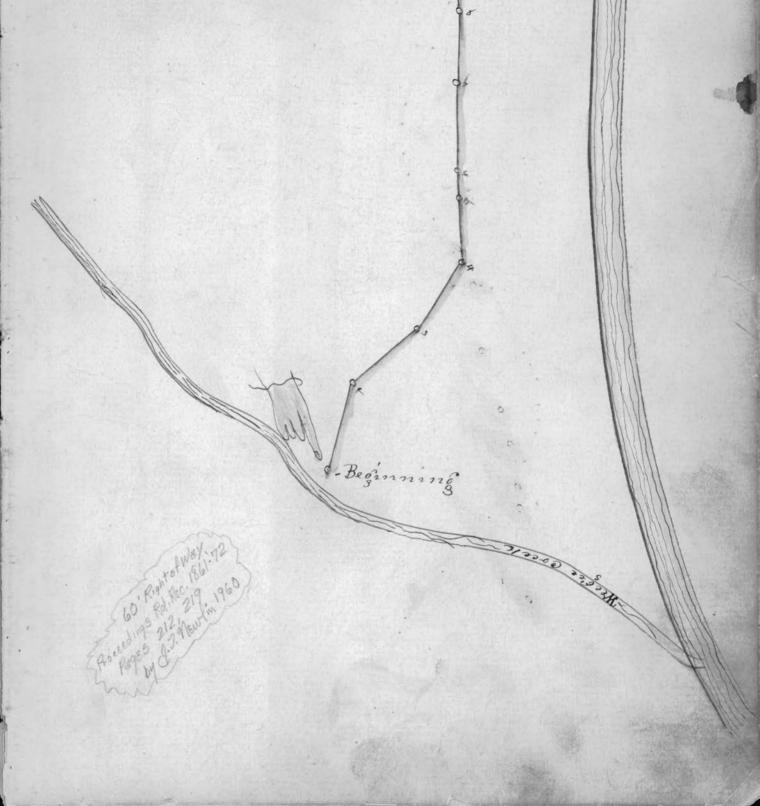
Remarks D2 52. Bearings Sta 44,12 W 15° 8' Jed 2 50.08 N 3° W 3 13,48 N 15. E 13,94 N 4% W 5 N 33%° W 6 7,69 N 24/4° W 85.9 7 8 N 5% 2 18,29 N 4/2° W 21.32 27.60 N 37° W 10 160 N 16% E N 240 W 6.53 N 37%° W 6.53 N 501/4° W ang N 3/4° E 15,39 16 79.19 15,27 18 N 110 E 19 N 390 H N 49%° E N35.2 21 51,36 N 20/2° 22 23 N 18/20 24,61 2 34,37 24 N 15° E 16,31 59/20 8 14,98 N 730 N490 2 27 N 31/2° & 28 28,30 N 64/1 2 29 15,58 5110 N 69° 2 30 57,08 23,16 31 N 741/40 2 32 64 N 690 E 44,15 13.25 33 N 550 8 34 N40° 8 35 N 8/20 8 79.50 N/4° 36 EN 57.84 N 3/2° E 3/ N3/4° E 38 N7/2º21 37,66 39 NUpow 22,11 40 N 22% W 33,23 41 17,28 N210180 42 N 9º W 43 44 N 23/4° 8 23.56 45 N 160 E 18.49 N 5/2 W N 5/2 W 46 24.87 29.12 47 48 32,17 N 7/2° E 49 13.83 26,82 N 450 8 50 27.97 N 21/2°E 57 6/40 8 35,04 52 23,38 N25%°E 43.58 6/40 2 54 N 16° W 68131 55 N 5" W 28,19 56 N24°W 17.48 57 19 N 3 /40 8 42.27 58 37.33 80 8 Deminus

Hendrysburgh.

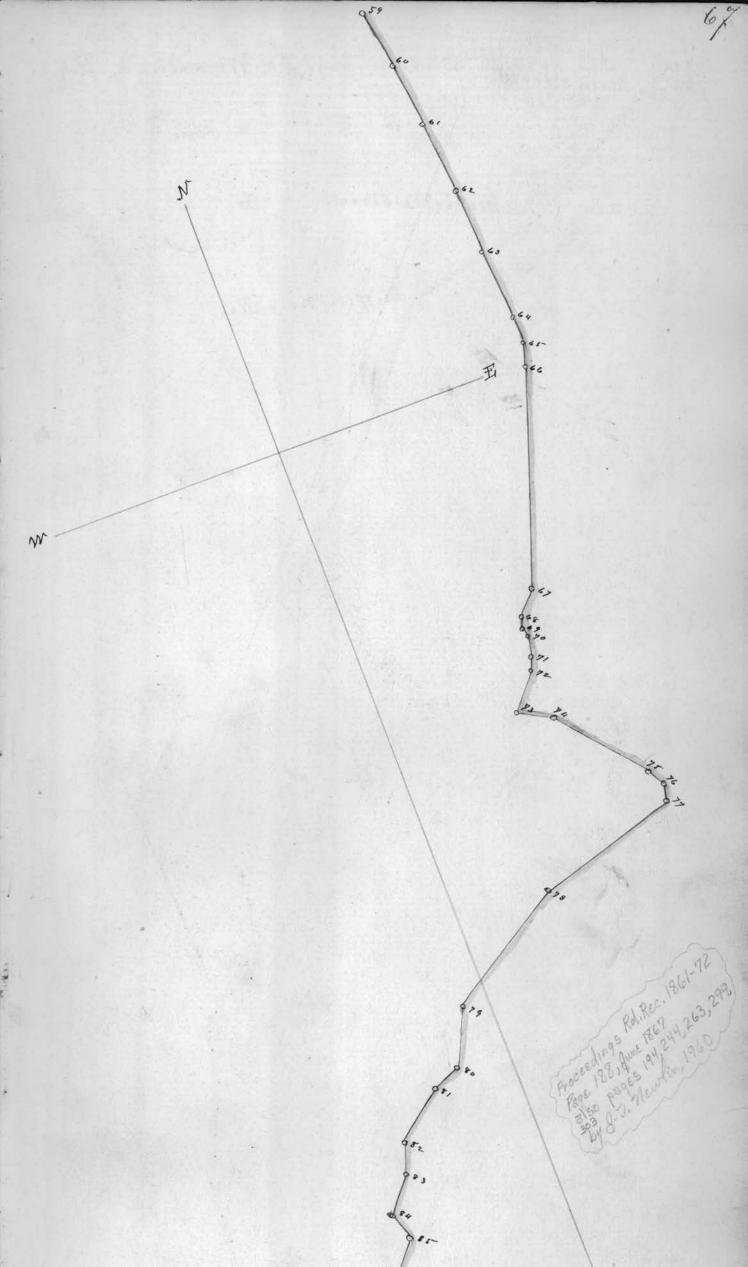
Bellaire & Weegee Furnpine Road \mathcal{E}








66 I. mant. Martin's Ferry Free Jumpike Road \$






St. Clarsville & Warnock Road mainstreet: St Claisville End Mariella Street. 王 Buffinglon's Res. S

S

St. Clairsville & Warnock Road continued



Warnock's Station